

Deposited Documents – Reference TMO/E001-24

Held on deposit online on the London Borough of Hounslow's website www.hounslow.gov.uk/downloads/20165/traffic_notices Placed on deposit on Monday 15 March 2024 End of consultation period is 13 September 2024

Electric Vehicle Charging Bays - Trial

Contents:

- 1. Notice of Making dated 15 March 2024
- Traffic Management Order
 The London Borough of Hounslow (No.1) Experimental Order 2024
- 3. Statement of Reasons
- 4. Plans

5. Existing Traffic Management Orders

A. The London Borough of Hounslow (Waiting and Loading Restriction) (Civil Enforcement Area) Order 2008 (Articles only – specific amendments for individual roads available on request)

Any queries regarding these deposited documents should be sent by email to <u>trafficorders@hounslow.gov.uk</u> or alternatively a voicemail can be left on extension 3322.



Electric Vehicle Charging Bay Trial

The London Borough of Hounslow (No.1) Experimental Order 2024

- 1. The London Borough of Hounslow hereby gives notice that on 11 March 2024 it made the above Order under Section 9 of the Road Traffic Regulation Act 1984.
- 2. The general effect of the Order, which comes into effect on Friday 3 May 2024, will be to:
 - a) introduce dedicated electric vehicle (EV) charging bays in the following locations:

Brentford West Ward

Avenue Road, Boston Park Road, Brook Road South, Glenhurst Road, Grosvenor Road, Hamilton Road, York Road;

Chiswick Homefield Ward

Abinger Road, Addison Grove, Airedale Avenue, Ashbourne Grove, Balfern Grove, Beverley Road, Cleveland Avenue, Coombe Road, Corney Road, ornwall Grove, Eastbury Grove, Ennismore Avenue, Fairfax Road, Homefield Road, Ingress Street, Lonsdale Road, Mayfield Avenue, Netheravon Road, Paxton Road, Pleydell Avenue, Priory Avenue, Rupert Road, Staveley Gardens, Stile Hall Gardens, Sutherland Road, Thornton Avenue, Upham Park Road, Wilton Avenue;

Chiswick Riverside Ward

Brooks Road, Burnaby Crescent, Burnaby Gardens, Cambridge Road South, Chatsworth Road, Chesterfield Road, Chiswick Village, Elmwood Road, Fauconberg Road, Flanders Mansions, Flanders Road, Geraldine Road, Gordon Road, Grove Park Gardens, Grove Park Road, Grove Park Terrace, Lawford Road, Loraine Road, Magnolia Road, Oxford Road South, Pyrmont Road, Regent Street, Riverview Grove, Riverview Road, St Mary's Grove, Waldeck Road, Whitehall Gardens, Whitehall Park Road, Wolseley Gardens;

Feltham North Ward

Carlton Avenue;

Feltham West Ward

Bedfont Lane, Eldridge Close, Raleigh Road, Southern Avenue, Sparrow Farm Road;

Heston Central Ward

Stratton Close;

Heston West Ward

Beechcroft Close, Johnson Road;

Hounslow Heath Ward

Nicholes Road, Roseville Avenue, St Stephen's Road;

Hounslow South Ward

Riverside Walk, Woodland Gardens;

Hounslow West Ward

Standard Road;

Isleworth Ward

Castle Road, Grainger Road, Linkfield Road, Newton Road, Nottingham Road, Percy Road;

Osterley & Spring Grove Ward

Borough Road, Harvard Road, Hexham Gardens, Osterley Crescent, Ridgeway Road, Rothbury Gardens;

Syon & Brentford Ward

The Butts; and

- b) amend existing parking bays and waiting restrictions (yellow lines) to accommodate the EV charging bays.
- 3. Documents giving further information of the Order can be viewed online at hounslow.gov.uk by typing in the term "traffic notices" in the search bar. Documents will be available for viewing until the end of eighteen months from the date on which this Notice is published.
- 4. The Order provides for the Assistant Director for Traffic, Transport and Parking, or any person authorised by them to modify or suspend the Order or any provision of it, if it appears to them or that person essential in the interests of the expeditious, convenient and safe movement of traffic or for preserving or improving the amenities of the area through which any road affected by the Order runs.
- 6. If any person wishes to question the validity of the Order or of any of its provisions on the grounds that it or they are not within the powers conferred by the 1984 Act, or that any requirement of the Act or of any instrument made under the Act has not been complied with, that person may, within 6 weeks from the date on which the Order is made, apply for the purpose to the High Court.
- 7. If the provisions of the Order continue in operation for a period of at least six months, the Council will consider in due course whether the provisions of the experimental Order should be continued in force indefinitely by means of a permanent Order. Any person desiring to object to the making of an Order for the purpose of such indefinite continuation may, within six months of the experimental Order coming into operation, send a statement in writing of the objection and the grounds on which it is made to the Assistant Director for Traffic, Transport and Parking, Hounslow House, 7 Bath Road, Hounslow TW3 3EB or by email to trafficorders@hounslow.gov.uk quoting the reference TMO/E001/24.

Dated 15 March 2024

Jefferson Nwokeoma Assistant Director Transport & Parking



Traffic Management Order

2024 No.4

The London Borough of Hounslow (No.1) Experimental Order 2024

Made on 11 March 2024 Coming into operation on 3 May 2024

The London Borough of Hounslow, after consulting the Commissioner of Police of the Metropolis, in exercise of the powers conferred by sections 32, 35 and 124 of the Road Traffic Regulation Act 1984^a, as amended, and of all other enabling powers hereby make the following Order:

Commencement, Citation and Modification

- This Order may be cited as the London Borough of Hounslow (Electric Vehicle On-Street Parking Places) (Experimental Order No.1) and shall come into operation for all purposes on 3 May 2024.
- 2. In pursuance of Section 10(2) of the Road Traffic Regulation Act 1984, the Assistant Director of Transport & Parking, or any person authorised by them, may modify or suspend the Order or any provision of it, if it appears to them or that person essential in the interests of the expeditious, convenient and safe movement of traffic or for preserving or improving the amenities of the area through which any road affected by the Order runs.

Interpretation

3. In this Order, except where the context otherwise requires, the following expressions have the meaning hereby respectively assigned to them:

"Council" means the Council of the London Borough of Hounslow;

"civil enforcement officer" has the same meaning as in the Traffic Management Act 2004;

"carriageway" and "footway" have the same meaning as in section 329(1) of the Highways Act 1980²;

"driver" in relation to a vehicle waiting at a recharging point, means the person driving the vehicle at the time it was left at the recharging point;

"electric vehicle" means a vehicle in which the electrical motive power is derived from an electrical storage battery which is not connected to any source of power derived from fossil fuel when the vehicle is in motion;

"penalty charge and reduced penalty charge" means a charge set by the Council under the provisions of Section 66 of the Road Traffic Act 1991 and with the approval of the Secretary of State for Transport which is to be paid to the Council within 28 days beginning on the date of the Notice, or 14 days in the case of a reduced penalty charge, following the issue of the penalty charge notice;

"penalty charge notice" has the same meaning as in the Civil Enforcement of Parking Contraventions (England) General Regulations 2007;

"permitted hours", in relation to a recharging point, means at any time;

"recharging place" means any area on a street designated as such by this Order;

"recharging post" means a device designed for the recharging of electric vehicles;

"recharging space" means a space in a recharging place described in the Schedule to this Order which is provided for the leaving of vehicles;

4. The prohibitions imposed by this Order are in addition to and not in derogation of any restriction, prohibition or requirement imposed by any other enactment and any exception or exemption from the provisions of this Order is without prejudice to the provisions of any other enactment.

Suspensions and substitutions

- 5. Without prejudice to the validity of anything done or to any liability incurred in respect of any act or omission before the coming into operation of this Order, The Hounslow (Waiting and Loading Restriction) (Civil Enforcement Area) Order 2008^b shall have effect as though:
 - a) the item numbered 889(b)(xiii) in Schedule 1 to that Order is hereby suspended.

Designation of recharging places

- 6. The areas of carriageway described in Schedule 1 and Schedule 2 of this Order are designated as recharging places.
- 7. The electric vehicle waiting in the areas of carriageway described in Schedule 1 of this Order are actively charging their vehicle and displaying a valid permit of their respective controlled parking zone during operational times, where applicable.
- 8. The electric vehicle waiting in the areas of carriageway described in Schedule 2 of this Order are actively charging their vehicle.
- 9. No person shall cause or permit any vehicle other than an electric vehicle to wait, including waiting for the purposes of loading and unloading, in any area described in Schedule 1 and Schedule 2 of this Order.
- 10. The limits of each parking place shall be indicated on the highway by traffic signs of any size, colour and type prescribed or authorised under Section 64 of the Road Traffic Regulation Act 1984.

Exemptions

- 11. Nothing in Article 9 or Article 8 of this Order shall apply in respect of a person causing an electric motor vehicle to wait, including waiting for the purposes of loading and unloading:
 - a) whilst it is being used for fire brigade, ambulance or police purposes;
 - not being a passenger vehicle, is being used in the service of the Council in pursuance of statutory powers or duties provided that in all the circumstances it is reasonably necessary in the exercise of such powers or in the performance of such duties for the vehicle to wait in the place in which it is waiting;

^b LBH 2008/24

- c) if the vehicle is waiting only for so long as may be necessary to enable it to be used in connection with the removal of any obstruction to traffic; or
- d) owing to the driver being prevented from proceeding by circumstances beyond their control or to such waiting being necessary in order to avoid an accident.

Power to suspend the use of a parking place

- 12. A person duly authorised by the council or by the Commissioner of Police of the Metropolis may suspend the use of a parking place or any part thereof whenever they consider such suspension reasonably necessary:
 - a) for the purpose of facilitating the movement of traffic or promoting its safety;
 - b) for the purpose of any building operation, demolition or excavation adjacent to the parking place, the maintenance, improvement or reconstruction of the highway or the cleansing of gullies in or adjacent to the parking place, the laying, erection, alteration or repair in or adjacent to the parking place of any sewer or of any main, pipe or apparatus for the supply of gas, water or electricity or any telecommunication system or the placing, maintenance or removal of any traffic sign; or
 - c) on any occasion on which it is likely by reason some special attraction that any street will be thronged or obstructed.
- 13. A duly authorised person suspending the use of a parking place or any part thereof shall place, or cause to be placed, in or adjacent to any part of that parking place which is suspended a traffic sign of any size, colour and type prescribed or authorised under Section 64 of the Road Traffic Regulation Act 1984 indicating that waiting by vehicles is prohibited.
- 14. No person shall cause or permit a vehicle to wait in a parking place or part thereof during such period as there is in or adjacent to that part of the parking place a traffic sign placed in pursuance of Article 13. Provided that nothing in this Article shall apply to:
 - a) any vehicle which is waiting for any reason specified in Article 112; or
 - b) anything done with the permission of the person suspending the use of the parking place or part thereof in pursuance of Article 123.

Dated eleventh day of March 2024

Assistant Director of Transport & Parking

Schedule 1

1	2	3
No. of	ے Designated parking place	Special
parking	Designated parking place	manner of
•		standing
place		standing
1	Abinger Road, Chiswick, the west side, from a point 3 metres north-west of	-
	the south-eastern building line of No.37 Bath Road, Chiswick, north-	
	westwards for a distance of 6 metres	
2	Abinger Road, Chiswick, the north-east side, from a point 2 metres south-	_
_	east of the south-eastern building line of No.14 Abinger Road to a point 3	
	metres north-west of that building line	
3	Abinger Road, Chiswick, the south-west side, from a point 1 metre south-	_
Ū	east of the north-western building line of No.9 Abinger Road to a point 4.5	
	metres north-west of that building line	
4	Abinger Road, Chiswick, the north-east side, from the south-eastern	
7	building line of No.26 Abinger Road, north-westwards for a distance of 5.5	-
	metres	
5	Abinger Road, Chiswick, the north-east side, from the common boundary	
5		-
	of Nos.36 and 38 Abinger Road to a point 5.5 metres north-west of that	
6	boundary	
0	Addison Grove, Chiswick, the south-east side, from a point 6 metres south-	-
	west of the north-west facing flank wall of No.34 Addison Grove to a point	
	1 metre south-west of the common boundary of Nos.32 and 34 Addison	
	Grove	
7	Airedale Avenue, Chiswick, the east side, from a point 1 metre north of the	-
	party wall of Nos.17 and 19 Airedale Avenue, southwards for a distance of	
	5.5 metres	
8	Airedale Avenue, Chiswick, the west side, from the party wall of Nos.6 and	-
	8 Airedale Avenue, northwards for a distance of 5.5 metres	
9	Alwyn Avenue, Chiswick, the south side, from a point 3.5 metres east of	-
	the party wall of Nos.58 and 60 Alwyn Avenue to a point 2 metres west of	
10	that party wall	
10	Ashbourne Grove, Chiswick, the north-west side, from a point 12 metres	-
	north-east of the south-westernmost building line of No.126 Devonshire	
	Road, north-eastwards for a distance of 5.5 metres	
11	Ashbourne Grove, Chiswick, the north-west side, from a point 1 metre	-
	north-east of the south-western kerb-line of Eastbury Grove, north-	
	eastwards for a distance of 5.5 metres	
12	Avenue Road, Brentford, the north-west side, from a point 1 metre south-	-
	west of the party of Nos.1 and 2 Avenue Road, north-eastwards for a	
	distance of 5.5 metres	
13	Avenue Road, Brentford, the north-west side, from the north-eastern	-
	building line of No.12 Avenue Road, north-eastwards for a distance of 5.5	
	metres	
14	Avenue Road, Brentford, the south-east side, from the party wall of Nos.31	-
	and 32 Avenue Road, north-eastwards for a distance of 5.5 metres	
15	Avenue Road, Brentford, the south-east side, from a point 2.5 metres	-
	north-east of the party wall of Nos.25 and 26 Avenue Road to a point 3	
	metres south-west of that party wall	
16	Balfern Grove, Chiswick, the north-west side, from the party wall of Nos.2	-
	and 4 Balfern Grove, south-westwards for a distance of 5.5 metres	
17	Balfern Grove, Chiswick, the south-east side, from a point 1 metre north-	-
	east of the party wall of Nos.43 and 45 Balfern Grove, south-westwards for	
	a distance of 5.5 metres	
18	Barrowgate Road, Chiswick, the north side, from the common boundary of	-
	Nos.33 and 35 Barrowgate Road, eastwards for a distance of 5.5 metres	

1	2	3
No. of	Designated parking place	Special
parking		manner of
place		standing
19	Barrowgate Road, Chiswick, the south side, from a point 6.5 metres east of	-
	the western building line of Nos.1 to 14 Garthowen House, Barrowgate	
	Road, eastwards for a distance of 5.5 metres	
20	Barrowgate Road, Chiswick, the south side, from a point 1 metre east of	-
	the party wall of Nos.98 and 100 Barrowgate Road, westwards for a	
	distance of 5.5 metres	
21	Bedfont Lane, Feltham, the south-west side, from a point 4 metres	-
	southeast of the north-western boundary of No.125 Bedfont Lane to a point	
	1.5 metres northwest of that boundary	
22	Beechcroft Close, Hounslow, the east side, from the party wall of Nos.17	2 wheels on
23	and 18 Beechcroft Road, southwards for a distance of 5.5 metres Beverley Road, Chiswick, the north-west side, from a point 6.5 metres	footway
23	north-east of the westernmost building line of No.55 Homefield Road,	-
	north-eastward for a distance of 5.5 metres	
24	Beverley Road, Chiswick, the north-west side, from a point 0.5 metres	-
	northeast of the party wall of Nos.1 and 3 Beverley Road, north-eastwards	
	for a distance of 5.5 metres	
25	Borough Road, Isleworth, the north-west side, from a point 7.5 metres	-
	southwest of the south-western building line of No.13 Borough Road,	
	south-westwards for a distance of 5.5 metres	
26	Borough Road, Isleworth, the north-west side, from the party wall of	-
	Nos.41 and 43 Borough Road, south-westwards for a distance of 6 metres.	
27	Brook Road South, Brentford, the south-west side, from the party wall of	-
	Nos.80 and 82 Brook Road South, north-westwards for a distance of 5.5	
28	metres Brooks Road, Brentford, the east side, from a point 1.5 metres north of the	
20	party wall of Nos.13 and 15 Brooks Road, southwards for a distance of 5.5	-
	metres	
29	Burlington Gardens, Chiswick, the north-west side, from a point 5.5 metres	-
	northeast of the south-western building line of No.29 Burlington Gardens,	
	north-eastwards for a distance of 5.5 metres	
30	Burlington Gardens, Chiswick, the north-west side, from a point 1 metre	-
	south-west of the common boundary of Nos.15 and 17 Burlington	
	Gardens, south-westwards for a distance of 5.5 metres	
31	Burnaby Crescent, Chiswick, the north side, from the party wall of Nos.3	-
	and 4 Burnaby Crescent, westwards for a distance of 5.5 metres	
32	Burnaby Crescent, Chiswick, the north-east side, from a point 4.5 metres	-
	north-west of the south-eastern building line of No.98 Grove Park Road,	
33	north-westwards for a distance of 6 metres Burnaby Crescent, Chiswick, the north-east side, from the party wall of	
55	Nos.7 and 8 Burnaby Crescent, north-westwards for a distance of 5.5	-
	metres	
34	Burnaby Crescent, Chiswick, the south-west side, from a point in line with	_
	the party wall of Nos.11 and 12 Burnaby Crescent, north-westwards for a	
	distance of 5.5 metres	
35	Burnaby Gardens, Chiswick, the south-west side, from the common	-
	boundary of Nos.39 and 41 Burnaby Gardens, north-westwards for a	
	distance of 5.5 metres	
36	Cambridge Road South, Chiswick, the west side, from a point 3.5 metres	-
	south of the southern building line of No.70 Cambridge Road South,	
	northwards for a distance of 6 metres	

1	2	3
No. of	ے Designated parking place	Special
parking	Designated parking place	manner of
		standing
place		standing
37	Carlton Avenue, Feltham, the north side, from a point 12.5 metres east of	-
	the eastern building line of No.117 Carlton Avenue, eastwards for a	
	distance of 2.5 metres	
38	Castle Road, Isleworth, the north-east side, from the party wall of Nos.17	-
	and 19 Castle Road, north-westwards for a distance of 6 metres	
39	Castle Road, Isleworth, the south-east side, from a point 2 metres north of	-
	the southern boundary of no.28 Grainger Road, southwards for a distance	
	of 5.5 metres	
40	Castle Road, Isleworth, the south-west side, from a point 2 metres south-	-
	east of the party wall of Nos.8 and 10 Castle Road, north-westwards for a	
	distance of 6 metres	
41	Castle Road, Isleworth, the south-west side, from the north-west facing	-
	flank wall of No.25 Grainger Road, north-westwards for a distance of 6	
40	metres	
42	Castle Road, Isleworth, the south-west side, from a point 6 metres south-	-
	east of the junction with Nottingham Road, south-eastwards for a distance of 5.5 metres	
43	Chatsworth Road, Chiswick, the north-west side, from a point 7 metres	
40	north-east of the common boundary of No.13 Chesterfield Road and No. 2	
	Chatsworth Road, north-eastwards for a distance of 6 metres	
44	Chatsworth Road, Chiswick, the south-east side, from a point 4 metres	-
	south-west of the common boundary of Nos.5 and 7 Chatsworth Road,	
	south-westwards for a distance of 5.5 metres	
45	Chesterfield Road, Chiswick, the north side, from the party wall of Nos.36	-
	and 38 Chesterfield Road, westwards for a distance of 6 metres	
46	Chesterfield Road, Chiswick, the south-west side, from a point 1.5 metres	-
	south-east of the common boundary of No.25a and Nos.27-37 Chesterfield	
	Road, westwards for a distance of 6 metres	
47	Chiswick Village, Chiswick, the east side, from the north facing flank wall of	-
	Nos.37 to 56 Chiswick Village, northwards for a distance of 6 metres	
48	Chiswick Village, Chiswick, the south-west side, from a point 1.5 metres	-
	south-east of the south-eastern facing flank wall of Nos.161 to 184	
10	Chiswick Village, north-westwards for a distance of 6 metres	
49	Cleveland Avenue, ChisiwHounslow, the south-east side, from the junction	-
50	with Merton Avenue, eastwards for a distance of 6 metres	
50	Coombe Road, Chiswick, the east side, from the party wall of Nos.22 and	-
51	24 Coombe Road, north-eastwards for a distance of 5.5 metres Coombe Road, Chiswick, the north-west side, from a point 11 metres	
51	north-east of the south-western boundary of No.90 Devonshire Road,	-
	north-eastwards for a distance of 5.5 metres	
52	Coombe Road, Chiswick, the south-east side, from a point 3.5 metres	-
	north-east of the party wall of Nos.28 and 30 Coombe Road, south-	
	westwards for a distance of 5.5 metres	
53	Coombe Road, Chiswick, the south-east side, from the party wall of Nos.8	-
	and 10 Coombe Road, north-eastwards for a distance of 6 metres	
54	Corney Road, Chiswick, the north-east side, from a point 0.5 metres north-	-
	west of the party wall of Nos.18 and 20 Corney Road, south-eastwards for	
	a distance of 5.5 metres	

1	2	3
No. of	Designated parking place	Special
parking		manner of
place		standing
		C
55	Corney Road, Chiswick, the south-west side, from the party wall of Nos.4	-
	and 6 Corney Road, south-eastwards for a distance of 5.5 metres	
56	Cornwall Grove, Chiswick, the north-west side, from the party wall of Nos.1	-
	and 3 Cornwall Grove, south-westwards for a distance of 5.5 metres	
57	Cornwall Grove, Chiswick, the north-west side, from the party wall of	-
	Nos.27 and 29 Cornwall Grove, south-westwards for a distance of 5.5	
	metres	
58	Cornwall Grove, Chiswick, the north-west side, from a point 7 metres	-
	north-east of the south-western boundary of Nos.32 Eastbury Grove,	
	north-westwards for a distance of 5.5 metres	
59	Cornwall Grove, Chiswick, the south-east side, from the party wall of	-
	Nos.16 and 18 Cornwall Grove, south-westwards for a distance of 5.5	
	metres	
60	Dale Street, Chiswick, the east side, from the party wall of Nos.46 and 48	_
	Dale Street, southwards for a distance of 5.5 metres	
61	Dale Street, Chiswick, the north-east side, from the party wall of Nos.18	_
01	and 20 Dale Street, southwards for a distance of 5.5 metres	
62	Dale Street, Chiswick, the north-east side, from a point 1 metre north of the	_
02	party wall of Nos.4 and 6 Dale Street, southwards for a distance of 5.5	
	metres	
63	Dale Street, Chiswick, the south-west side, from the party wall of Nos.27	_
00	and 29 Dale Street, southwards for a distance of 5.5 metres	
64	Duke Road, Chiswick, the north-east side, from a point 1.5 metres north of	_
01	the party wall of Nos.73 and 75 Duke Road, southwards for a distance of	
	5.5 metres	
65	Duke Road, Chiswick, the north-east side, from a point 2 metres north of	_
00	the party wall of Nos.113 and 115 Duke Road, southwards for a distance	
	of 5.5 metres	
66	Duke Road, Chiswick, the west side, from the party wall of Nos.28 and 30	_
00	Duke Road to a point 5.5 metres north of that party wall	_
67	Dukes Avenue, Chiswick, the north-east side, from the party wall of Nos.62	
07	and 64 Dukes Avenue, south-eastwards for a distance of 5.5 metres	-
68	Eastbury Grove, Chiswick, the north-east side, from the party wall of	
00	Nos.18 and 20 Eastbury Grove, north-westwards for a distance of 5.5	-
	metres	
69	Eastbury Grove, Chiswick, the north-east side, from the party wall of	
00	Nos.42 and 44 Eastbury Grove, south-east side, norm the party wan of	_
	metres	
70	Eastbury Grove, Chiswick, the north-east side, from a point 1.5 metres	-
10	north-west of the party wall of Nos. 62 and 64 Eastbury Grove, south-	-
	eastwards for a distance of 5.5 metres	
71		-
71	Eastbury Grove, Chiswick, the south-west side, from the party wall of Nos.	-
71	Eastbury Grove, Chiswick, the south-west side, from the party wall of Nos. 67 and 69 Eastbury Grove, north-westwards for a distance for a distance	-
	Eastbury Grove, Chiswick, the south-west side, from the party wall of Nos. 67 and 69 Eastbury Grove, north-westwards for a distance for a distance of 5.5 metres	-
71	 Eastbury Grove, Chiswick, the south-west side, from the party wall of Nos. 67 and 69 Eastbury Grove, north-westwards for a distance for a distance of 5.5 metres Eldridge Close, Feltham, the north-west side, from a point 0.5 metres 	-
	 Eastbury Grove, Chiswick, the south-west side, from the party wall of Nos. 67 and 69 Eastbury Grove, north-westwards for a distance for a distance of 5.5 metres Eldridge Close, Feltham, the north-west side, from a point 0.5 metres north-west of the south-eastern building line of No. 45 Eldridge Close, 	-
	 Eastbury Grove, Chiswick, the south-west side, from the party wall of Nos. 67 and 69 Eastbury Grove, north-westwards for a distance for a distance of 5.5 metres Eldridge Close, Feltham, the north-west side, from a point 0.5 metres 	-

1	2	3
No. of	Designated parking place	Special
parking		manner of
place		standing
74	Elmwood Road, Chiswick, the north side, from the party wall of Nos.48 and	-
	50 Elmwood Road, westwards for a distance of 5.5 metres	
75	Elmwood Road, Chiswick, the north side, from a point 8 metres east of the	-
70	eastern kerb-line, eastwards for a distance of 5.5 metres	
76	Elmwood Road, Chiswick, the north side, from the south-eastern building	-
77	line of No.14 Elmwood Road, north-westwards for a distance of 5.5 metres	
77	Elmwood Road, Chiswick, the south side, from the eastern building line of	-
78	No.39 Elmwood Road, westwards for a distance of 5.5 metres Elmwood Road, Chiswick, the south side, from a point 0.5 metres east of	
70	the party wall of Nos.56 and 58 Elmwood Road, westwards for a distance of 5.5 metres	-
79	Elmwood Road, Chiswick, the south side, from a point 0.5 metres south-	_
	east of the party wall of Nos.7 and 9 Elmwood Road, south-eastwards for a	
	distance of 5.5 metres	
80	Elmwood Road, Chiswick, the south-west side, from the party wall of	-
	Nos.23 and 25 Elmwood Road, south-eastwards for a distance of 5.5	
04	metres	
81	Ennismore Avenue, Chiswick, the east side, from the southern building line	-
82	of No.18 Ennismore Avenue, southwards for a distance of 5.5 metres	
02	Ennismore Avenue, Chiswick, the east side, from a point 2 metres north of the southern boundary of no.2 Ennismore Avenue, northwards for a	-
	distance of 5.5 metres	
83	Ennismore Avenue, Chiswick, the west side, from a point 2 metres south of	-
00	the party wall of Nos.7 and 9 Ennismore Avenue, northwards for a distance	
	of 5.5 metres	
84	Fairfax Road, Chiswick, the north-west side, from the party wall of Nos.23	-
	and 25 Fairfax Road to a point 5.5 metres south-west of that party wall	
85	Fairfax Road, Chiswick, the south-east side, from a point 2 metres north-	-
	east of the party wall of Nos.30 and 32 Fairfax Road to a point 3.5 metres	
	south-west of that party wall	
86	Fairfax Road, Chiswick, the south-east side, from the common boundary of	-
	Nos.5 and 7 Fairfax Road to a point 6 metres south-west of that boundary	
87	Fauconberg Road, Chiswick, the south-west side, from a point 2.5 metres	2 wheels or
	north-west of the north-western kerb-line of Compton Crescent, north-	footway
	westwards for a distance of 5.5 metres	
88	Flanders Road, Chiswick, the north side, from the party wall of Nos.35	-
	Flanders Road and 22 Lonsdale Road, eastwards for a distance of 5.5 metres	
89	Flanders Road, Chiswick, the north side, from a point 2 metres east of the	
00	western boundary of No.1 Flanders Road, eastwards for a distance of 5.5	
	metres	
90	Flanders Road, Chiswick, the north side, from a point 3 metres west of the	-
	western building line of Nos.37-45 Flanders Mansions, Flanders Road,	
	westwards for a distance of 5.5 metres	
91	Flanders Road, Chiswick, the north side, from the common boundary of	-
	Nos.17 and 19 Flanders Road, eastwards for a distance of 5.5 metres	
92	Flanders Road, Chiswick, the south side, from a point 3.5 metres east of	-
	the party wall of Nos.16 and 18 Flanders Road, westwards for a distance	
	of 5.5 metres	

1	2	3
No. of	ے Designated parking place	-
	Designated parking place	Special manner of
parking		
place		standing
93	Flanders Road, Chiswick, the south side, from the party wall of Nos.36 and	_
	38 Flanders Road, westwards for a distance of 5.5 metres	
94	Foster Road, Chiswick, the east side, from the southern building line of	-
	No.81 Wavendon Avenue, northwards for a distance of 5.5 metres	
95	Geraldine Road, Chiswick, the south-east side, from a point 3.5 north of	-
	the party wall of Nos.25 and 27 Geraldine Road, southwards for a distance	
	of 5.5 metres	
96	Glebe Street, Chiswick, the north-west side, from the party wall of Nos.31	-
	and 33 Glebe Street, eastwards for a distance of 5.5 metres	
97	Glebe Street, Chiswick, the south side, from a point 1.5 metres west of the	-
	party wall of Nos.8 and 10 Glebe Street, westwards for a distance of 5.5	
	metres	
98	Gordon Road, Chiswick, the north side, from the western building line of	-
	No.31 Whitehall Park Road, westwards for a distance of 5.5 metres	
99	Gordon Road, Chiswick, the south side, from the party wall of Nos.9 and	-
	10 Gordon Road, westwards for a distance of 5.5 metres	
100	Grainger Road, Isleworth, the south-east side, from a point 1.5 metres	-
	south of the southernmost building line of No.145 Linkfield Road,	
	southwards for a distance of 5.5 metres	
101	Grange Road, Chiswick, the north-west side, from the north-eastern facing	-
	flank wall of No.20 Grange Road, south-westwards for a distance of 5.5	
	metres	
102	Grange Road, Chiswick, the south side, from the eastern building line of	-
	No.8 Burlington Road, westwards for a distance of 5.5 metres	
103	Grange Road, Chiswick, the south-west side, from a point 5.5 metres east	-
	of the party wall between Nos.26 and 26A Wellesley Road, eastwards for a	
	distance of 5 metres	
104	Hamilton Road, Brentford, the north-west side, from a point 1 metre south-	-
	west of the party wall of Nos.65 and 66 Hamilton Road, south-westwards	
	for a distance of 5.5 metres	
105	Hamilton Road, Brentford, the south side, from a point 2.5 metres west of	-
	the party wall of Nos.18 and 19 Hamilton Road, eastwards for a distance of	
	5.5 metres	
106	Hamilton Road, Brentford, the south side, from the party wall of Nos.29	-
	and 30 Hamilton Road, eastwards for a distance of 5.5 metres	
107	Hamilton Road, Brentford, the south-east side, from a point 1 metre north-	-
	east of the party wall of Nos.2 and 3 Hamilton Road, south-westwards for a	
	distance of 5.5 metres	
108	Harvard Road, Chiswick, the east side, from the party wall of Nos.17 and	-
	19 Harvard Road, southwards for a distance of 5.5 metres	
109	Harvard Road, Chiswick, the east side, from a point 5 metres north of the	-
	party wall of Nos.25 and 27 Harvard Road to a point 1 metre south of that	
	party wall	
110	Harvard Road, Chiswick, the east side, from a point 2.5 metres north of the	-
	party wall of Nos.1 and 3 Harvard Road, southwards for a distance of 6	
	metres	
112	Heathfield Gardens, Chiswick, the west side, from a point 2 metres south	-
	of the common boundary of Nos.8 and 10 Heathfield Gardens, northwards	
	for a distance of 5.5 metres	

1	2	3
No. of		ہ Special
parking	Designated parking place	manner of
place		standing
place		standing
112	Hexham Gardens, Isleworth, the south-west side, from the north-western	-
	building line of Nos.17/19 Hexham Gardens, north-westwards for a	
	distance of 5.5 metres	
113	Hexham Gardens, Isleworth, the south-west side, from a point 15 metres	-
	north-west of the north-western building line of Nos.9 and 11 Rothbury	
	Gardens, north-westwards for a distance of 5.5 metres	
114	Homefield Road, Chiswick, the west side, from the southern flank wall of	-
	No.55 Homefield Road, northwards for a distance of 5.5 metres	
115	Ingress Street, Chiswick, the south-east side, from the north-eastern facing	-
	flank wall of No.48 Devonshire Road, north-eastwards for a distance of 5.5	
	metres	
118	Lawford Road, Chiswick, the south side, from a point 1 metre west of the	-
	eastern building line for No.134 Park Road, westwards for a distance of 5.5	
	metres	
119	Linkfield Road, Isleworth, the south-west side, from the north-western	-
	building line of Nos.15 and 16 Raybell Court, Linkfield Road, north-	
	westwards for a distance of 5.5 metres	
120	Lonsdale Road, Chiswick, the south-west side, from a point 1 metre north-	-
	west of the party wall of Nos.6 and 8 Lonsdale Road, north-westwards for	
	a distance of 5.5 metres	
121	Lonsdale Road, Chiswick, the west side, from the party wall of Nos.20 and	-
	22 Lonsdale Road, northwards for a distance of 5.5 metres	
122	Magnolia Road, Chiswick, the east side, from a point 2 metres north of the	-
	party wall of Nos.48 and 49 Magnolia Road, southwards for a distance of	
400	5.5 metres	
123	Magnolia Road, Chiswick, the east side, from a poit 2 metres north of the	-
	party wall of Nos.38 and 39 Magnolia Road, southwards for a distance of	
104	5.5 metres	
124	Magnolia Road, Chiswick, the west side, from a point 2 metres north of the	-
	party wall of Nos.18 and 19 Magnolia Road, southwards for a distance of	
125	5.5 metres Mayfield Avenue, Chiswick, the east side, from a point 2 metres south of	
125	the party wall of Nos.22 and 24 Mayfield Avenue, southwards for a	-
	distance of 5.5 metres	
126	Mayfield Avenue, Chiswick, the west side, from a point 2 metres south of	
120	the party wall of Nos.33 and 35 Mayfield Avenue, northwards for a	-
	distance of 5.5 metres	
127	Mayfield Avenue, Chiswick, the west side, from the party wall of nos.13	
121	and 15 Mayfield Avenue, southwards for a distance of 5.5 metres	
128	Netheravon Road, Chiswick, the east side, from a point 1 metre north of	-
120	the southern building line of No.27 Netheravon Road, southwards for a	
	distance of 5.5 metres	
129	Netheravon Road, Chiswick, the east side, from the party wall of Nos.45	_
	and 47 Netheravon Road, southwards for a distance of 5.5 metres	
130	Netheravon Road, Chiswick, the west side, from a point 9 metres north of	-
	the common boundary of Nos.38 and 40 Netheravon Road, northwards for	
	a distance of 5.5 metres	
131	Newton Road, Isleworth, the south-east side, from the party wall of Nos.12	-
	and 14 Nottingham Road, south-westwards for a distance of 5.5 metres	

	2	3
No. of	Designated parking place	Special
parking		manner of
place		standing
132	Newton Road, Isleworth, the south-west side, from a point 2 metres south-	-
	east of the north-western building line of No.9 Nottingham Road, north-	
	westwards for a distance of 5.5 metres	
133	Nicholes Road, the east side, from the northern building line of No.79	-
	Albion Road, southwards for a distance of 5.5 metres	
134	Nicholes Road, the south-west side, from a point 1 metre south of the party	-
	wall of Nos.18 and 20 Nicholes road, northwards for a distance of 5.5	
	metres	
135	Osterley Crescent, Isleworth, the south-east side, from a point 2.5 metres	4 wheels on
	north-east of the party wall of Nos.9 and 11 Osterley Crescent, south-	footway
	westwards for a distance of 5.5 metres	looting
136	Oxford Road South, Chiswick, the south side, from a point 1 metre east of	_
100	the party wall of nos.61 and 63 Oxford Road South, westwards for a	
	distance of 5.5 metres	
137	Paxton Road, Chiswick, the north-east side, from a point 2 metres north-	
137		-
	west of the party wall of Nos.31 and 33 Paxton Road, south-eastwards for	
100	a distance of 5.5 metres	
138	Paxton Road, Chiswick, the north-east side, from the party wall of Nos.59	-
	and 61 Paxton Road, south-eastwards for a distance of 5.5 metres	
139	Paxton Road, Chiswick, the north-east side, from a point 1.5 metres north-	-
	west of the party wall of Nos.7 and 9 Paxton Road, north-westwards for a	
	distance of 5.5 metres	
140	Paxton Road, Chiswick, the south-west side, from a point 2 metres south-	-
	east of the party wall of Nos.20 and 22 Paxton Road, north-westwards for	
	a distance of 5.5 metres	
141	Pears Road, Hounslow, the south side, from a point 3 metres west of the	-
	party wall of Nos.148 and 150 Pears Road, eastwards for a distance of 5.5	
	metres	
142	Percy Road, Isleworth, the north side, from a point 2 metres west of the	-
	party wall of Nos.18 and 20 Percy Road, eastwards for a distance of 5.5	
	metres	
142	Percy Road, Isleworth, the north side, from the western building lie of	-
	No.54 Percy Road, eastwards for a distance of 5.5 metres	
143	Percy Road, Isleworth, the south side, from a point 2 metres west of the	-
	party wall of Nos.45 and 47 Percy Road, eastwards for a distance of 5.5	
	metres	
144	Pleydell Avenue, Chiswick, the east side, from the southern building line of	_
	No.6 Pleydell Avenue, southwards for a distance of 5.5 metres	
145	Pleydell Avenue, Chiswick, the west side, from the northern building line of	
145		-
146	No.11 Pleydell Avenue, southwards for a distance of 5.5 metres	
140	Pleydell Avenue, Chiswick, the west side, from a point 11 metres north of	-
	the northern kerb-line of Vaughan Avenue, northwards for a distance of 5.5	
4 4 7	metres	
147	Pleydell Avenue, Chiswick, the west side, from a point 0.5 metres north of	-
	the party wall of Nos.25 and 27 Pleydell Avenue, northwards for a distance	
	of 5.5 metres	
148	Priory Avenue, Chiswick, the north-west side, from a point 5 metres north-	-
	east of the south-western building line of No.15 Priory Avenue, north-	
	eastwards for a distance of 5.5 metres	

1	2	3
No. of	Designated parking place	Special
parking		manner of
place		standing
149	Priory Avenue, Chiswick, the north-west side, from a point 3 metres north-	-
	east of the common boundary of Nos.11 and 13 Priory Avenue, south-	
	westwards for a distance of 5.5 metres	
150	Pyrmont Road, Chiswick, the south-east side, from a point 5.5 metres	-
	north of the party wall of Nos.36 and 38 Pyrmont Road, northwards for a	
	distance of 5.5 metres	
151	Raleigh Road, Chiswick, the west side, from the common boundary of	-
	Nos.24 and 26 Raleigh Road, northwards for a distance of 5.5 metres	
152	Raleigh Road, Chiswick, the west side, from a point 2 metres south of the	-
	common boundary of Nos.8 and 10 Raleigh Road, northwards for a	
	distance of 5.5 metres	
153	Reckitt Road, Chiswick, the north side, from a point 3 metres west of the	-
	party wall of Nos.9 and 11 Reckitt Road, eastwards for a distance of 5.5	
	metres	
154	Regent Street, Chiswick, the east side, from a point 5.5 metres south of	-
	the northern building line of No.14 Stile Hall Gardens, southwards for a	
	distance of 5.5 metres	
155	Ridgeway Road, Isleworth, the east side, from a point 6 metres south of	-
	the northern building line of no.122 Ridgeway Road, southwards for a	
	distance of 5.5 metres	
156	Riverside Walk, Isleworth, the east side, from a point 0.5 metres north of	-
	the southern boundary of No.19 Riverside Walk, southwards for a distance	
	of 5.5 metres	
157	Riverside Walk, Isleworth, the south-east side, from the party wall of	-
	Nos.35 and 36 Riverside Walk, south-westwards for a distance of 5.5	
	metres	
158	Riverview Grove, Isleworth, the east side, from a point 1 metre southwards	-
	of the northern boundary of nos.36 Riverview Grove, southwards for a	
	distance of 5.5 metres	
159	Riverview Grove, Isleworth, the north-east side, from a point 2 metres	-
	north-west of the party wall of Nos.27 and 29 Riverview Grove, south-	
	eastwards for a distance of 5.5 metres	
160	Riverview Grove, Isleworth, the south side, from a point 0.5 metres east of	-
	the party wall of Nos.28 and 30 Riverview Grove, eastwards for a distance	
	of 5.5 metres	
161	Riverview Road, Isleworth, the south-east side, from a point 5.5 metres	-
	south-west of the north-eastern building line of no.8 Riverview Grove,	
	south-westwards for a distance of 5.5 metres	
162	Roseville Avenue, Hounslow, the south-east side, from the western	2 wheels on
	building line of No.215 Cromwell Road, westwards for a distance of 5.5	footway
	metres	
163	Rothbury Gardens, Isleworth, the south-east side, from a point 2 metres	-
	south-eastwards of the north-western building line of No.2 and 4 Rothbury	
	Gardens, south-eastwards for a distance of 5 metres	
164	Rupert Road, Chiswick, the north-east side, from a point 4 metres north-	-
	west of the south-eastern building line of No.15 Priory Avenue, north-	
	westwards for a distance of 5.5 metres	
165	Rupert Road, Chiswick, the south side, from the north-western building line	-
	of No.14 Priory Avenue, south-eastwards for a distance of 5.5 metres	

4	2	0
1 No. of	2 Designated parking place	3 Special
	Designated parking place	Special
parking		manner of
place		standing
166	Sharon Road, Chiswick, the east side, from a point 1.5 metres south of the	
100	party wall of Nos.4 and 6 Sharon Road, southwards for a distance of 5.5	
	metres	
170	St Marys Grove, Chiswick, the north-east side, from a point 2 metres north-	-
	west of the common boundary of Nos.60 and 62 St Marys Grove, south-	
	eastwards for a distance of 5.5 metres	
171	St Marys Grove, Chiswick, the north-east side, from a point 0.5 metres	-
	north-west of the north-western boundary of No.80 Grove Park Terrace,	
	south-eastwards for a distance of 5.5 metres	
172	St Marys Grove, Chiswick, the south-west side, from a point 6 metres	-
	north-west of the south-eastern building line of No.83 Grove Park Terrace,	
	north-westwards for a distance of 5.5 metres	
173	St Stephens Road, Hounslow, the south-east side, from the common	-
	boundary of Nos.108 and 110 St Stephens Road, north-eastwards for a	
	distance of 5.5 metres	
174	Standard Road, Hounslow, the east side, from the party wall of Nos.107	-
	and 109 Standard Road, northwards for a distance of 5.5 metres	
175	Standard Road, Hounslow, the east side, from a point 2 metres north of	-
	the party wall of Nos.22a and 22 Standard Road, southwards for a	
	distance of 5.5 metres	
176	Standard Road, Hounslow, the east side, from a point 2.5 metres south of	-
	the party wall of Nos.134 and 136 Standard Road, northwards for a	
	distance of 5.5 metres	
177	Standard Road, Hounslow, the west side, from the party wall of Nos.117	-
	and 119 Standard Road, southwards for a distance of 5.5 metres	
178	Standard Road, Hounslow, the west side, from a point 2 metres south of	-
	the party wall of Nos.89 and 91 Standard Road, northwards for a distance	
470	of 5.5 metres	
179	Standard Road, Hounslow, the west side, from a point 3 metres south of	-
	the northern building line of No.77 Cambridge Road, northwards for a	
100	distance of 5.5 metres	
180	Star Road, Isleworth, the north-west side, from a point 2.5 metres south- west of the north-eastern building line of No.41 Star Road to a point 3	4 wheels on
	metres north-eastwards of that building line	footway
181	Staveley Gardens, Chiswick, the east side, from a point 0.5 metres north of	
101	the party wall of Nos.211 and 212 Staveley Gardens, northwards for a	-
	distance of 2.5 metres	
182	Staveley Gardens, Chiswick, the north side, from a point 1 metre south of	
102	the party wall of Nos.186 and 187 Staveley Gardens, southwards for a	_
	distance of 5 metres	
183	Staveley Gardens, Chiswick, the south side, from a point 1.5 metres east	
	of the party wall of Nos.179 and 181 Staveley Gardens, eastwards for a	
	distance of 2.5 metres	
184	Stile Hall Gardens, Chiswick, the north side, from a point 2 metres east of	_
	the party wall of Nos.71 and 73 Stile Hall Gardens, westwards for a	
	distance of 5.5 metres	
L		

1	2	3
No. of	Designated parking place	Special
parking		manner of
place		standing
P.e.c.		g
185	Stile Hall Gardens, Chiswick, the north side, from the common boundary of	-
	Nos.55 and 57 Stile Hall Gardens, eastwards for a distance of 5.5 metres	
186	Stile Hall Gardens, Chiswick, the south side, from a point 1 metre east of	-
	the party wall of Nos.40 and 42 Stile Hall Gardens, westwards for a	
	distance of 5.5 metres	
187	Stile Hall Gardens, Chiswick, the south side, from the party wall of Nos.58	-
	and 60 Stile Hall Gardens, westwards for a distance of 5.5 metres	
188	Stratton Close, Hounslow, the north side, from the south-eastern building	-
	line of No.4 Stratton Close, westwards for a distance of 5.5 metres	
189	Stratton Close, Hounslow, the south-east side, from the south-western	-
	facing flank wall of No.23 Stratton Close, south-westwards for a distance of	
	5.5 metres	
190	Sutherland Road, Chiswick, the north-west side, from the party wall of	-
	Nos.23 and 25 Sutherland Road, north-eastwards for a distance of 5.5	
	metres	
191	Sutherland Road, Chiswick, the north-west side, from the party wall of	-
	Nos.9 and 11 Sutherland Road, south-westwards for a distance of 5.5	
	metres	
192	The Butts, Brentford, the north side, from a point 9 metres north-east of the	-
	common boundary of Nos.1 and 3 The Butts, north-eastwards for a	
	distance of 2.5 metres	
193	Thorney Hedge Road, Chiswick, the east side, from the southern building	-
	line of No.56 Thorney Hedge Road, southwards for a distance of 5.5	
	metres	
194	Thorney Hedge Road, Chiswick, the east side, from a point 1.5 metres	-
	south of the southern property boundary of No.2 Thorney Hedge Road,	
	northwards for a distance of 5.5 metres	
195	Thorney Hedge Road, Chiswick, the west side, from a point 2 metres south	-
	of the party wall of Nos.47 and 49 Thorney Hedge Road, northwards for a	
	distance of 5.5 metres	
196	Thornton Avenue, Chiswick, the east side, from a point 2 metres south of	-
	the party wall of Nos.2 and 4 Thornton Avenue, northwards for a distance	
	of 5.5 metres	
197	Thornton Avenue, Chiswick, the north side, from the party wall of Nos.60	-
	and 62 Thornton Avenue, westwards for a distance of 5.5 metres	
198	Upham Park Road, Chiswick, the west side, from a point 2 metres south of	-
	the party wall of Nos.42 and 44 Upham Park Road, northwards for a	
	distance of 5.5 metres	
199	Waldeck Road, Chiswick, the north side, from a point 2.5 metres west of	-
	the party wall of Nos.2 and 4 Waldeck Road, eastwards for a distance of	
000	5.5 metres	
200	Waldeck Road, Chiswick, the south side, from a point 1.5 metres east of	-
	the eastern property boundary of No.31 Waldeck Road, eastwards for a	
004	distance of 5.5 metres	
201	Waldeck Road, Chiswick, the south side, from a point 2 metres east of the	-
	party wall of Nos.9 and 11 Waldeck Road, westwards for the distance of	
000	5.5 metres	
202	Wavendon Avenue, Chiswick, the north side, from the western building line	-
	of No.49 Wavendon Avenue, westwards for a distance of 6 metres	

1	2	3
No. of	Designated parking place	Special
parking		manner of
place		standing
•		0
203	Wavendon Avenue, Chiswick, the north side, from the eastern building line	-
	of No.71 Wavendon Avenue, eastwards for a distance of 5.5 metres	
204	Wavendon Avenue, Chiswick, the north side, from a point 4 metres east of	-
	the common boundary of Nos.87 and 89 Wavendon Avenue, eastwards for	
	a distance of 5.5 metres	
205	Wavendon Avenue, Chiswick, the north side, from the party wall of Nos.7	-
	and 9 Wavendon Avenue, eastwards for distance of 6 metres	
206	Wavendon Avenue, Chiswick, the south side, from the party wall of Nos.22	-
	and 24 Wavendon Avenue, westwards for a distance of 6 metres	
207	Wavendon Avenue, Chiswick, the south side, from a point 1 metre east of	-
	the eastern boundary of No.36 Wavendon Avenue, westwards for a	
	distance of 5.5 metres	
208	Wavendon Avenue, Chiswick, the south side, from the party wall of Nos.56	-
	and 58 Wavendon Avenue, eastwards for a distance of 5.5 metres	
209	Wavendon Avenue, Chiswick, the south side, from a point 1.5 metres	-
	eastwards of the western building line of No.82 Wavendon Avenue,	
	westwards fora distance of 5.5 metres	
210	Wavendon Avenue, Chiswick, the south side, from the party wall of Nos.62	-
	and 64 Wavendon Avenue, eastwards for a distance of 5.5 metres	
211	Wavendon Avenue, Chiswick, the south side, from the party wall of Nos.90	-
	and 92 Wavendon Avenue, westwards for a distance of 5.5 metres	
212	Wavendon Avenue, Chiswick, the south side, from the party wall of Nos.2	-
	and 4 Wavendon Avenue, eastwards for a distance of 6 metres	
213	Wellesley Road, Chiswick, the north side, from a point 0.5 metres	-
	eastwards of the eastern building line of No.13 Wellesley Road, westwards	
	for a distance of 5.5 metres	
214	Wellesley Road, Chiswick, the north side, from the common boundary of	-
	Nos.29 and 31 Wellesley Road, westwards for a distance of 6 metres	
215	Wellesley Road, Chiswick, the north side, from the eastern building line of	-
	No.42 Wellesley Road, westwards for a distance of 5.5 metres	
216	Wellesley Road, Chiswick, the north side, from the western building line of	-
	No.63 Wellesley Road, westwards for a distance of 6 metres	
217	Wellesley Road, Chiswick, the south side, from a point 4 metres west of	-
	the eastern building line of No.20 Wellesley Road, westwards for a	
	distance of 5 metres	
218	Wellesley Road, Chiswick, the south-west side, from a point 13.5 metres	-
	north-east of the north-eastern boundary of Nos.37 to 39 Wellesley Road,	
	north-eastwards for a distance of 6 metres	
219	Wellesley Road, Chiswick, the south-west side, from a point 11 metres	-
	south-west of the south-western boundary of No.58b Wellesley Road,	
	south-westwards for a distance of 6 metres	
220	Whitehall Gardens, Chiswick, the west side, from a point 2 metres south of	-
	the party wall of Nos.14 and 16 Whitehall Gardens, northwards for a	
	distance of 5.5 metres	
221	Whitehall Park Road, Chiswick, the east side, from a point 3.5 metres	-
	south of the northern building line of No.32 Wolseley Gardens, southwards	
	for a distance of 6 metres	

1	2	3
No. of parking place	Designated parking place	Special manner of standing
222	Whitehall Park Road, Chiswick, the east side, from a point 5 metres south of the northern building line of No.11 Gordon Road, southwards for a distance of 5.5 metres	-
223	Whitehall Park Road, Chiswick, the east side, from a point 3 metres south of the party wall of Nos.15 and 17 Whitehall Park Road, northwards for a distance of 6 metres	-
224	Whitehall Park Road, Chiswick, the west side, from a point 2.5 metres north of the party wall of Nos.32 and 34 Whitehall Park Road, northwards for a distance of 5.5 metres	-
225	Whitehall Park Road, Chiswick, the west side, from the party wall of Nos.6 and 8 Whitehall Park Road, northwards for a distance of 6 metres	-
226	Wilton Avenue, Chiswick, the north-west side, from a point 0.5 metres north-east of the party wall of Nos.60 and 62 Wilton Avenue, north-eastwards for a distance of 6 metres	-
227	Wilton Avenue, Chiswick, the south-east side, from the party wall of Nos.17 and 19 Wilton Avenue, north-eastwards for a distance of 6 metres	-
228	Wolseley Gardens, Chiswick, the north side, from a point 2 metres west of the party wall of Nos.53 and 55 Wolseley Gardens, eastwards for a distance of 6 metres	-
229	Wolseley Gardens, Chiswick, the south side, from the party wall of Nos.48 and 50 Wolseley Gardens, eastwards for a distance of 6 metres	-
230	Woodland Gardens, Isleworth, the east side, from a point 3 metres north of the northern building line of No.104 Woodland Gardens, southwards for a distance of 5.5 metres	-
231	York Road, Brentford, the south-east side, from a point 1 metre north-east of the south-west building line of No.45 York Road, south-westwards for a distance of 6 metres	-

Schedule 2

1	2	3
No. of parking place	Designated parking place	Special manner of standing
116	Johnson Road, Hounslow, the south side, from a point 10 metres west of the eastern kerb-line of Brabazon Road, westwards for a distance of 5.5 metres	-
117	Johnson Road, Hounslow, the south side, from a point 33 metres west of the eastern kerb-line of Brabazon Road, westwards for a distance of 5.5 metres	-
167	Southern Avenue, Feltham, the north-east side, from a point 0.5 metres north-west of the south-western extremity of Southern Avenue, north- westwards for a distance of 5.5 metres	-
168	Sparrow Farm Drive, Feltham, the north-west side, from the party wall of Nos.144 and 146 Sparrow Farm Drive, south-westwards for a distance of 2.5 metres	-
169	Sparrow Farm Drive, Feltham, the south-east side, from the party wall of Nos.143 and 145 Sparrow Farm Drive, north-eastwards for a distance of 2.5 metres	-



STATEMENT OF REASONS

Electric Vehicle (EV) Charging Bay Trial – Phase 1

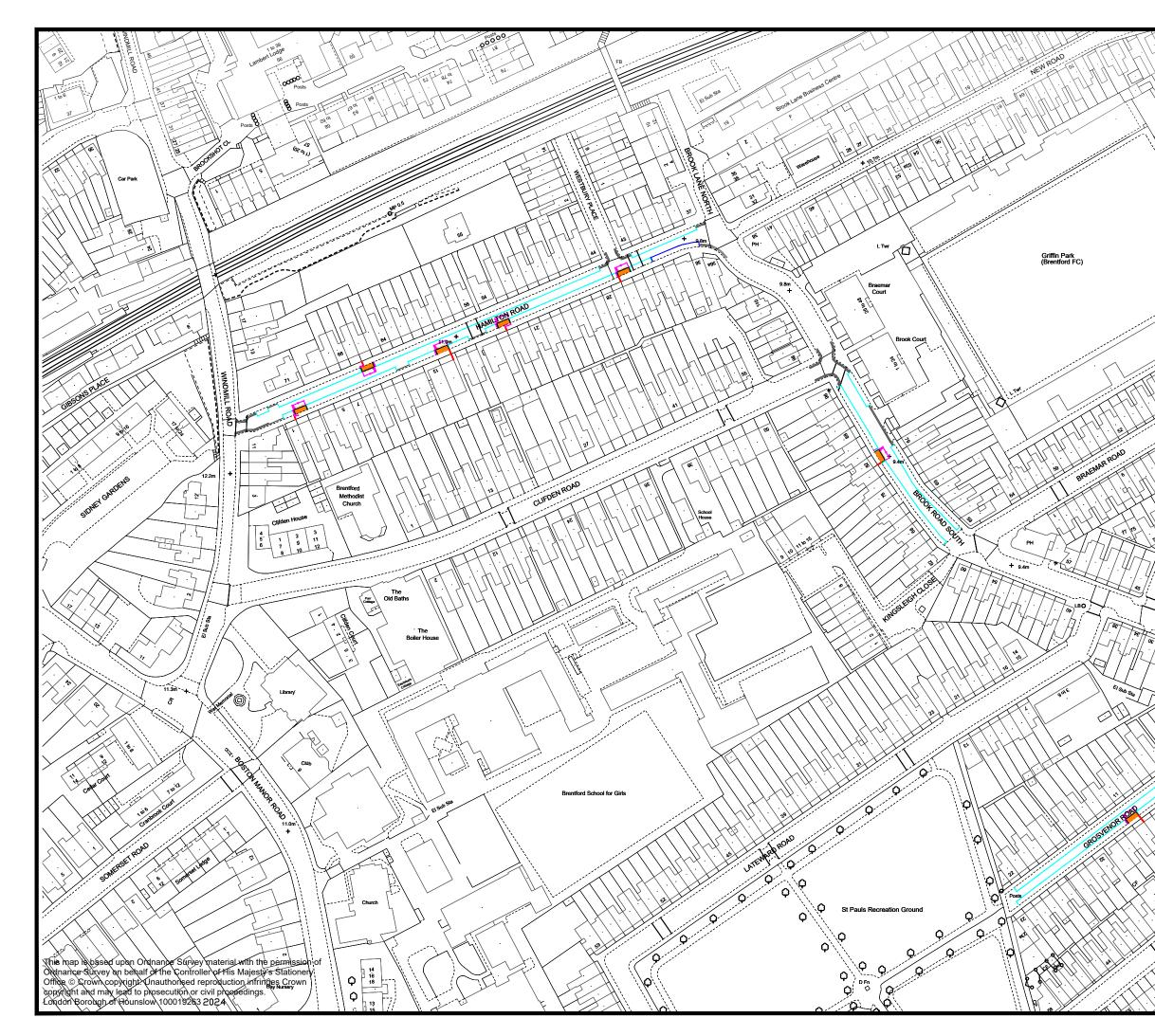
Introduction of dedicated EV parking provisions

The council is trialling the introduction of dedicated EV charging bays at all existing lamp column ChargePoint locations. At present, parking provision next to existing lamp column charge points remains either unrestricted or has permitted parking and pay for parking provision.

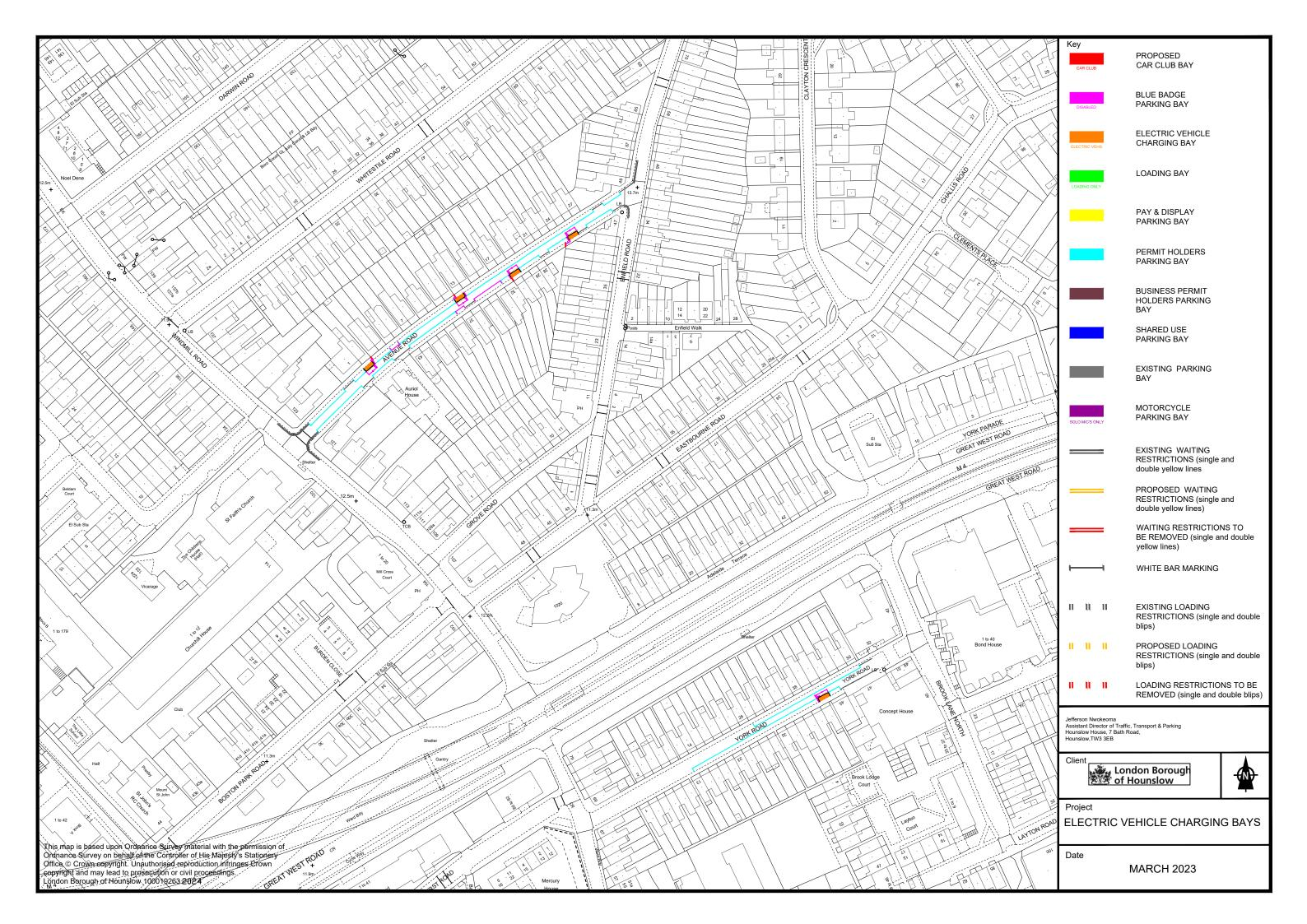
The purpose of this trial therefore is to ensure EV owners who have little to no access to off-street parking are able to access public ChargePoint's within their area in order to charge their vehicles. This, in turn, is expected to provide a greater opportunity through increased accessibility to those ChargePoint's.

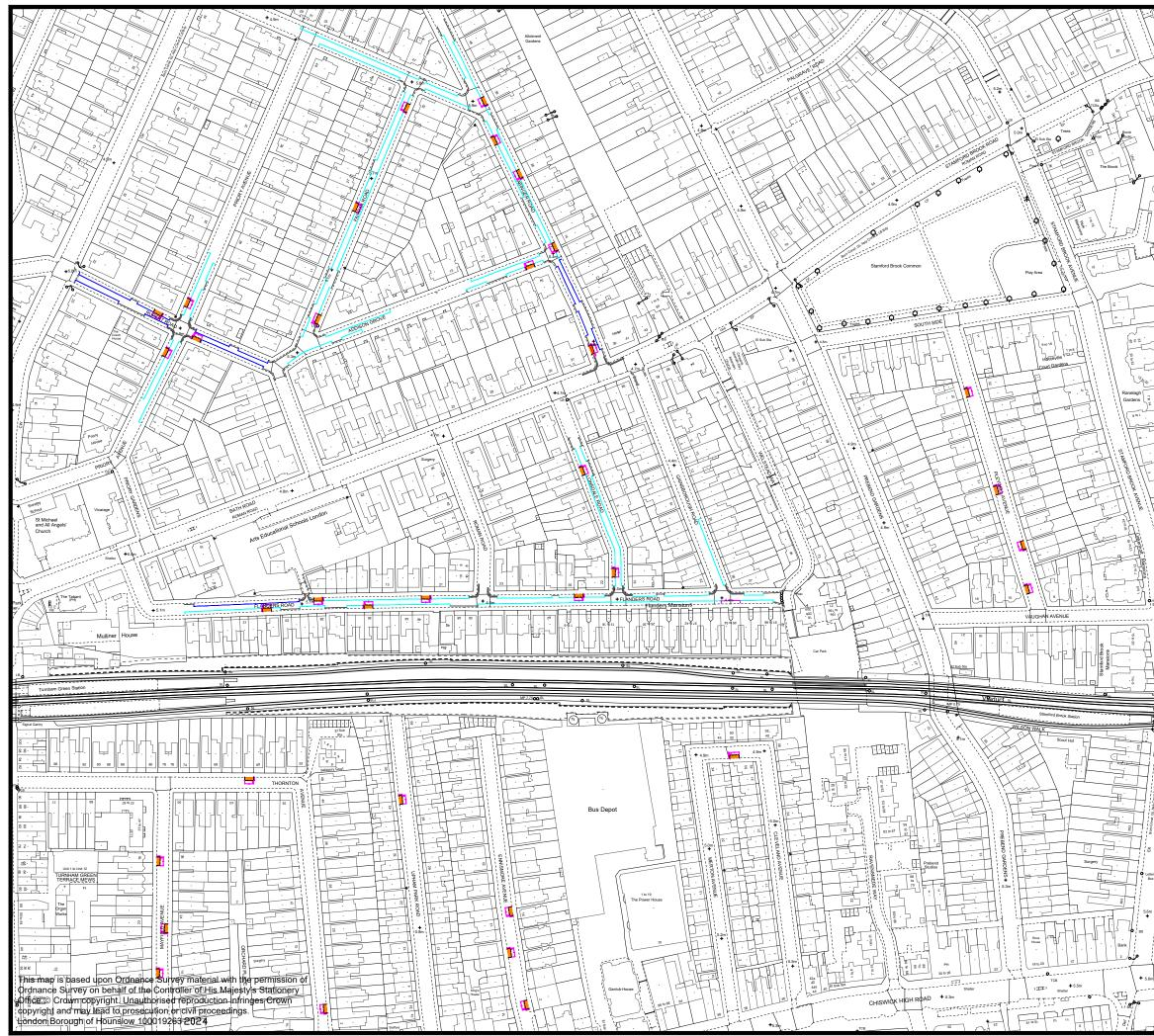
As part of the trial, EV charging bays within controlled parking zones (CPZ) will continue to give priority EV owners with valid CPZ permits during CPZ operational hours. Outside of these times, the ChargePoint's will be accessible by the general public.

The bays are being introduced as a trial in order to give residents the opportunity to gain real-world experience of the EV bays and provide feedback to the council. The feedback received during the consultation period will determine whether any amendments are needed to the restrictions.

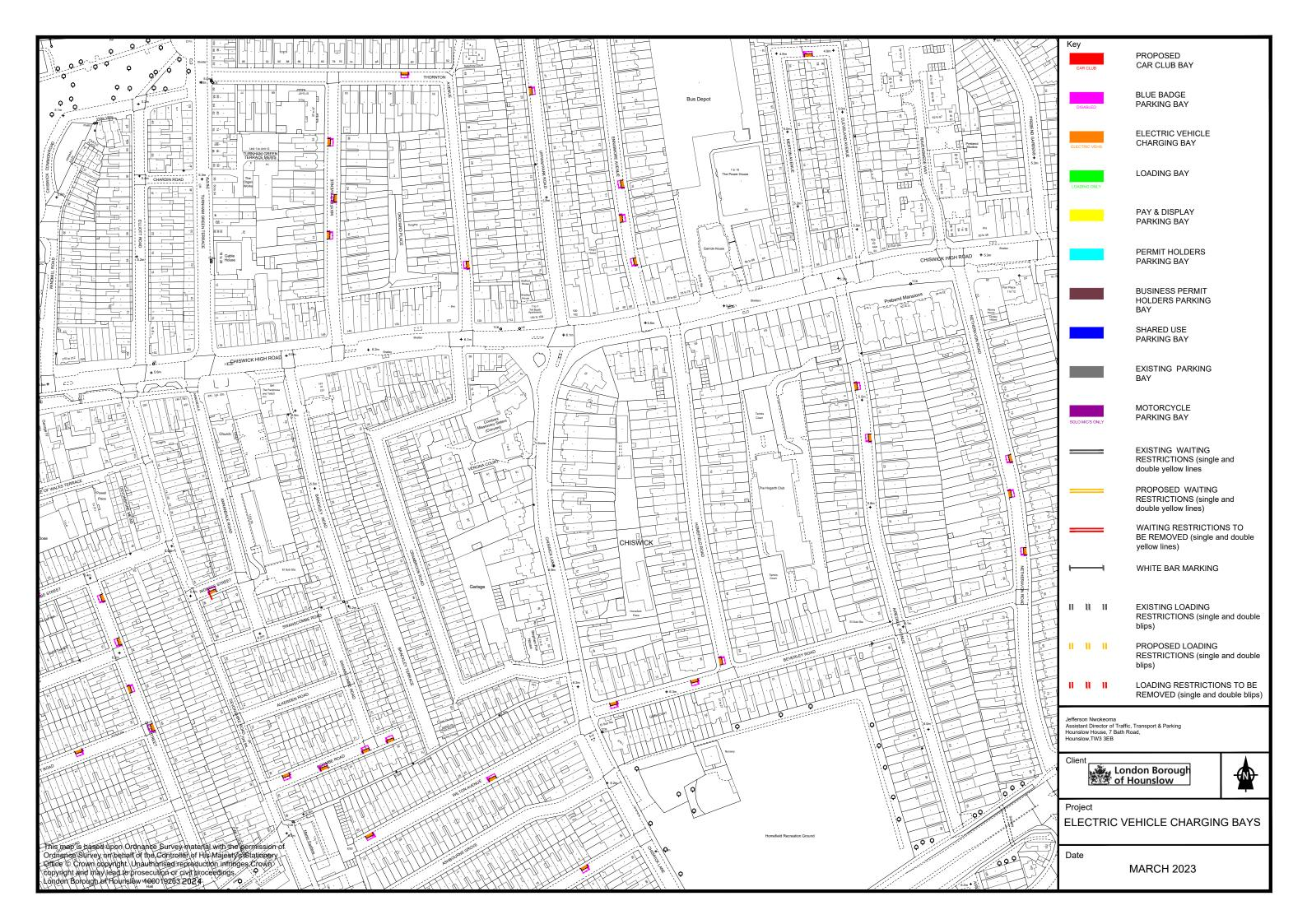


IL In	Key		
	CAR CLUB	PROPOSED CAR CLUB BAY	
	DISABLED	BLUE BADGE PARKING BAY	
El Sub Sta	ELECTRIC VEHS	ELECTRIC VEHICLE CHARGING BAY	
	LOADING ONLY	LOADING BAY	
		PAY & DISPLAY PARKING BAY	
		PERMIT HOLDERS PARKING BAY	
		BUSINESS PERMIT HOLDERS PARKING BAY	
		SHARED USE PARKING BAY	
46		EXISTING PARKING BAY	
	SOLO M/C'S ONLY	MOTORCYCLE PARKING BAY	
68		EXISTING WAITING RESTRICTIONS (single double yellow lines	and
		PROPOSED WAITING RESTRICTIONS (single double yellow lines)	and
43 39		WAITING RESTRICTIO BE REMOVED (single a yellow lines)	
	↓	WHITE BAR MARKING	
	н ң н	EXISTING LOADING RESTRICTIONS (single blips)	and double
		PROPOSED LOADING RESTRICTIONS (single blips)	and double
88	н ң п	LOADING RESTRICTIO REMOVED (single and o	
	Jefferson Nwokeoma Assistant Director of Traffic, Transport & Parking Hounslow House, 7 Bath Road, Hounslow,TW3 3EB		
80 (10) 10)	Client London Borough of Hounslow		
9.8m	Project ELECTRIC VEHICLE CHARGING BAYS		
46 to 51	Date MARCH 2023		



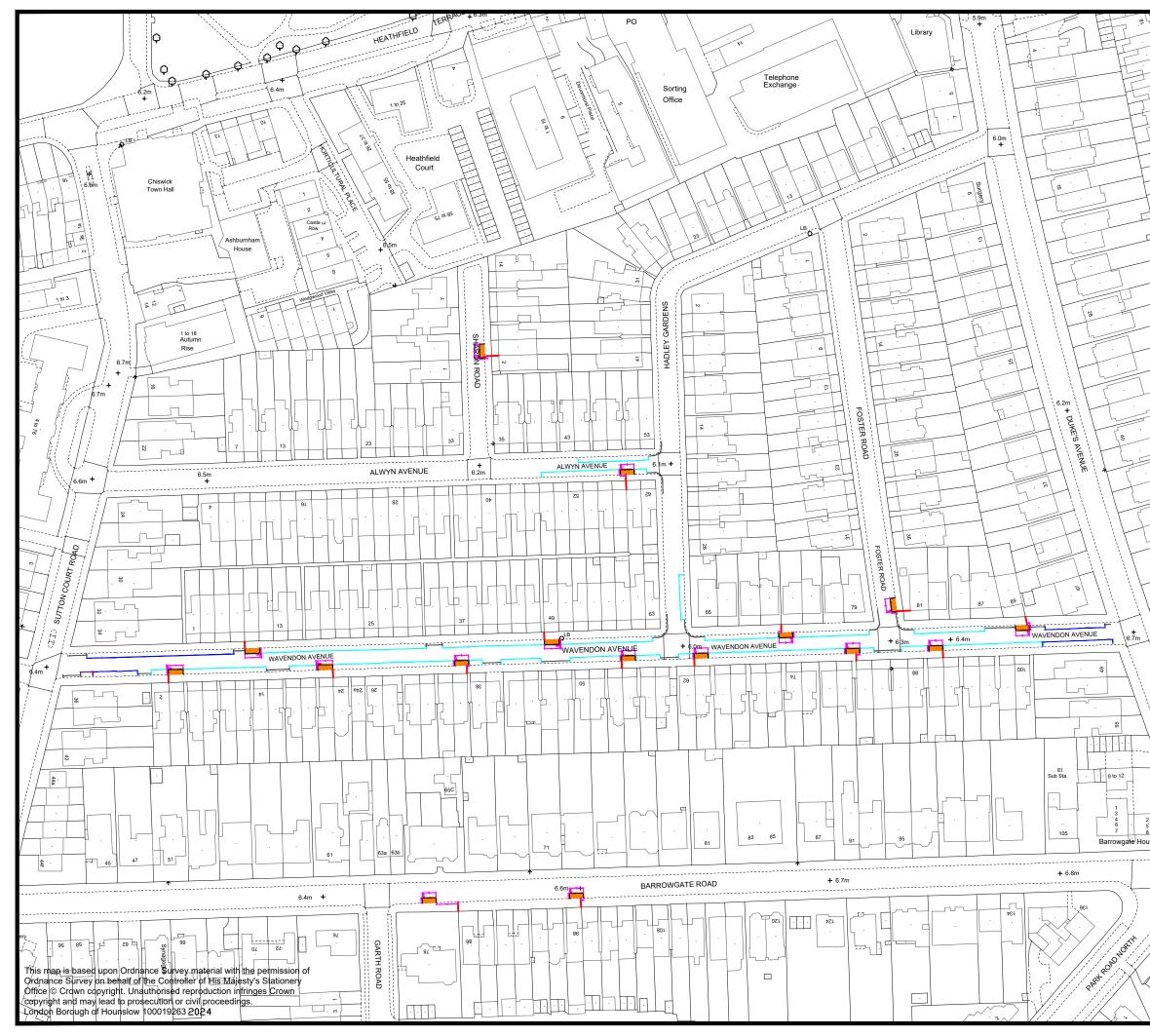


St Mary's Caut		PROPOSED CAR CLUB BAY	
	DISABLED	BLUE BADGE PARKING BAY	
	ELECTRIC VEHS	ELECTRIC VEHICLE CHARGING BAY	
cu c	LOADING ONLY	LOADING BAY	
		PAY & DISPLAY PARKING BAY	
		PERMIT HOLDERS PARKING BAY	
		BUSINESS PERMIT HOLDERS PARKING BAY	
		SHARED USE PARKING BAY	
		EXISTING PARKING BAY	
Amb	SOLO MIC'S ONLY	MOTORCYCLE PARKING BAY	
		EXISTING WAITING RESTRICTIONS (single double yellow lines	and
		PROPOSED WAITING RESTRICTIONS (single double yellow lines)	and
		WAITING RESTRICTIO BE REMOVED (single a yellow lines)	-
GOLDHAWK ROD		WHITE BAR MARKING	
	пщп	EXISTING LOADING RESTRICTIONS (single blips)	and double
5.4m		PROPOSED LOADING RESTRICTIONS (single blips)	and double
	н ң п	LOADING RESTRICTIO REMOVED (single and c	
	Jefferson Nwokeoma Assistant Director of Traffic, Hounslow House, 7 Bath Ro Hounslow,TW3 3EB	Transport & Parking bad,	
	Client London Borough of Hounslow		
	Project ELECTRIC VEHICLE CHARGING BAYS		
5 to 38	Date MARCH 2023		

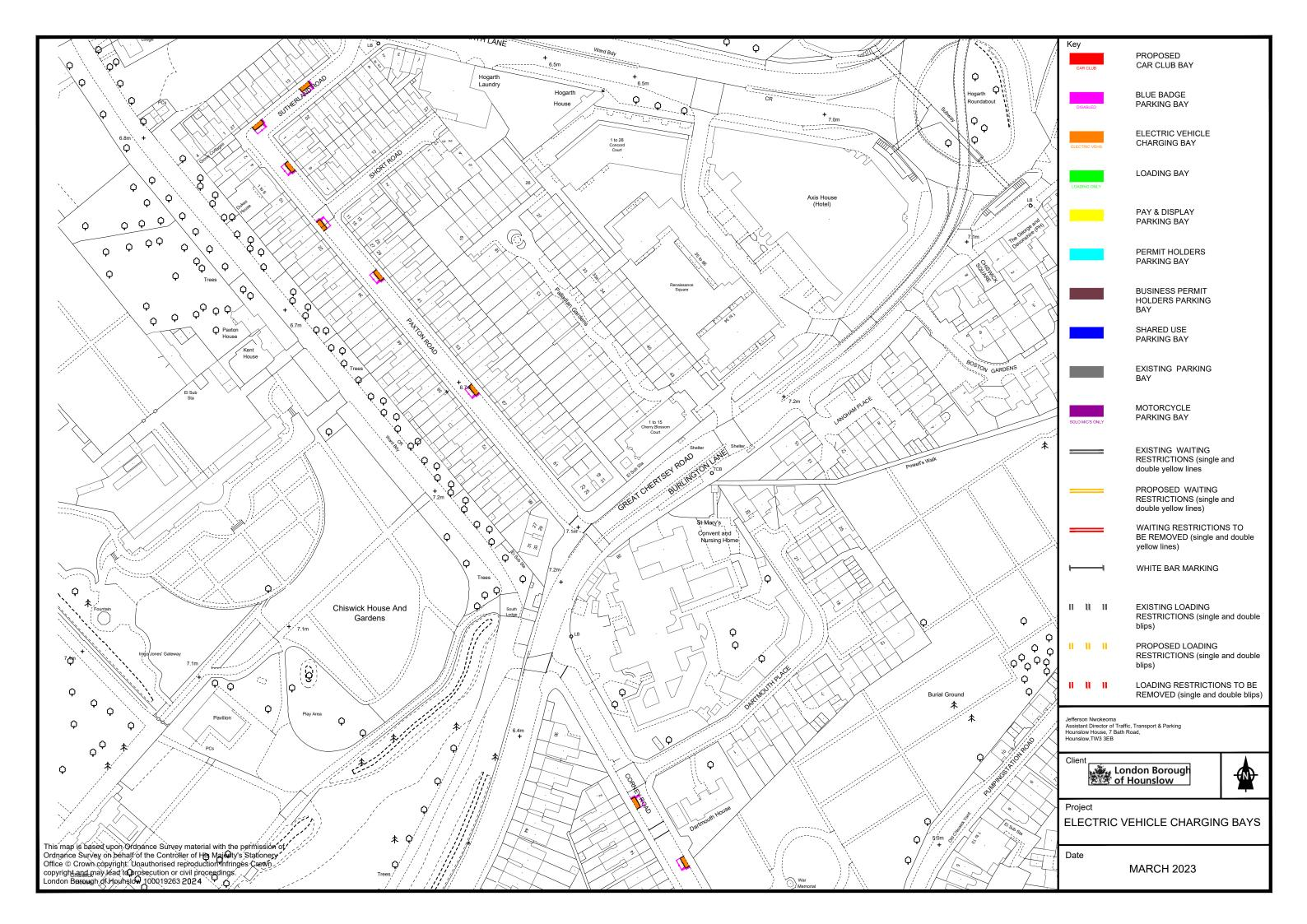


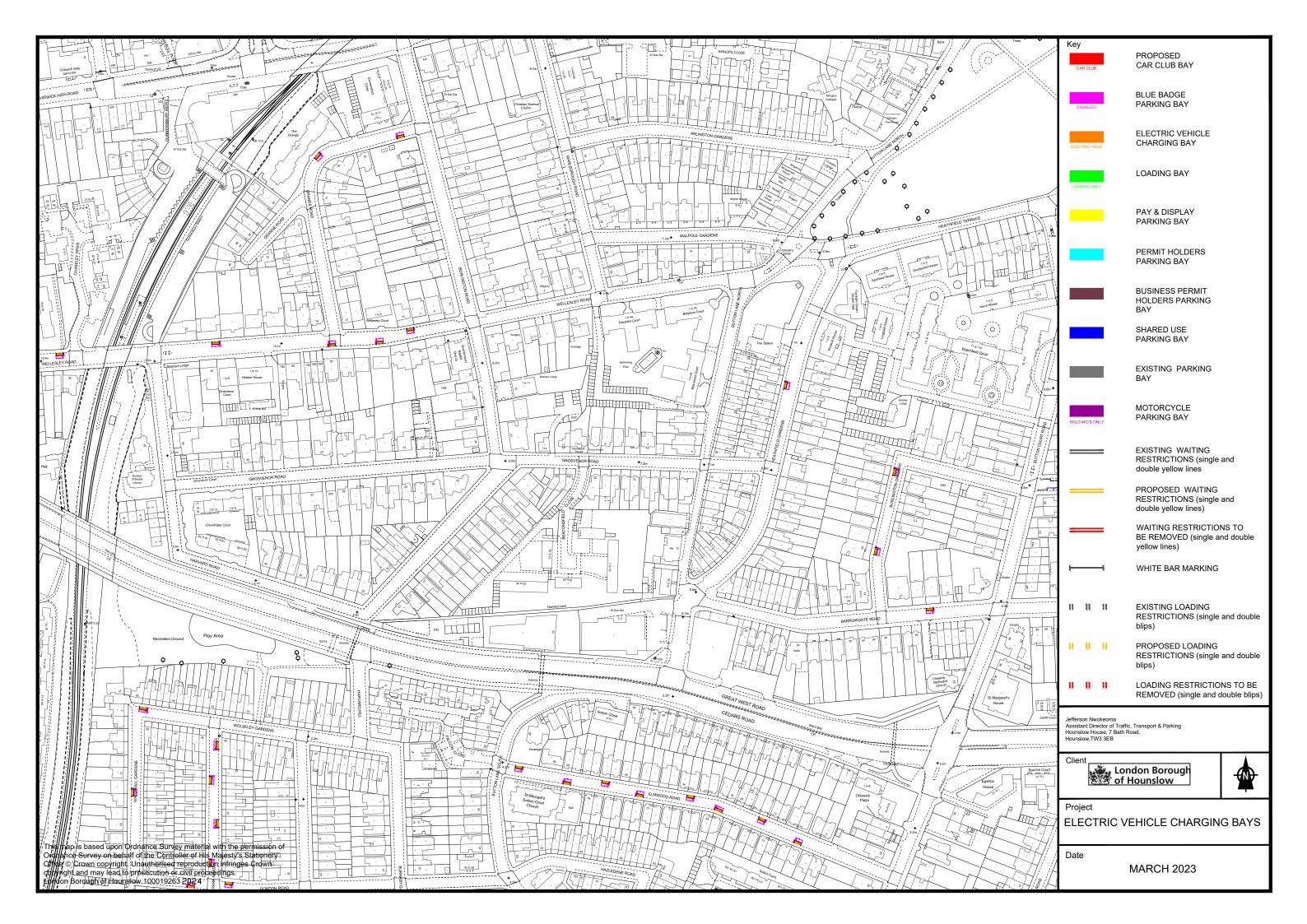


	Key CAR CLUB	PROPOSED CAR CLUB BAY	
	DISABLED	BLUE BADGE PARKING BAY	
	ELECTRIC VEHS	ELECTRIC VEHICLE CHARGING BAY	
CRAMBROOK ROAD	LOADING ONLY	LOADING BAY	
OK ROAD		PAY & DISPLAY PARKING BAY	
		PERMIT HOLDERS PARKING BAY	
96		BUSINESS PERMIT HOLDERS PARKING BAY	
		SHARED USE PARKING BAY	
TERRACE		EXISTING PARKING BAY	
	SOLO MC'S ONLY	MOTORCYCLE PARKING BAY	
		EXISTING WAITING RESTRICTIONS (single double yellow lines	and
T Wand May		PROPOSED WAITING RESTRICTIONS (single double yellow lines)	and
		WAITING RESTRICTIOI BE REMOVED (single au yellow lines)	
	••	WHITE BAR MARKING	
	пцп	EXISTING LOADING RESTRICTIONS (single blips)	and double
		PROPOSED LOADING RESTRICTIONS (single blips)	and double
	II M	LOADING RESTRICTIO REMOVED (single and c	-
	Jefferson Nwokeoma Assistant Director of Traffic, Transport & Parking Hounslow House, 7 Bath Road, Hounslow,TW3 3EB		
	Client London Borough of Hounslow		
EL.	Project ELECTRIC	VEHICLE CHARGIN	G BAYS
eksnauk,	Date	MARCH 2023	



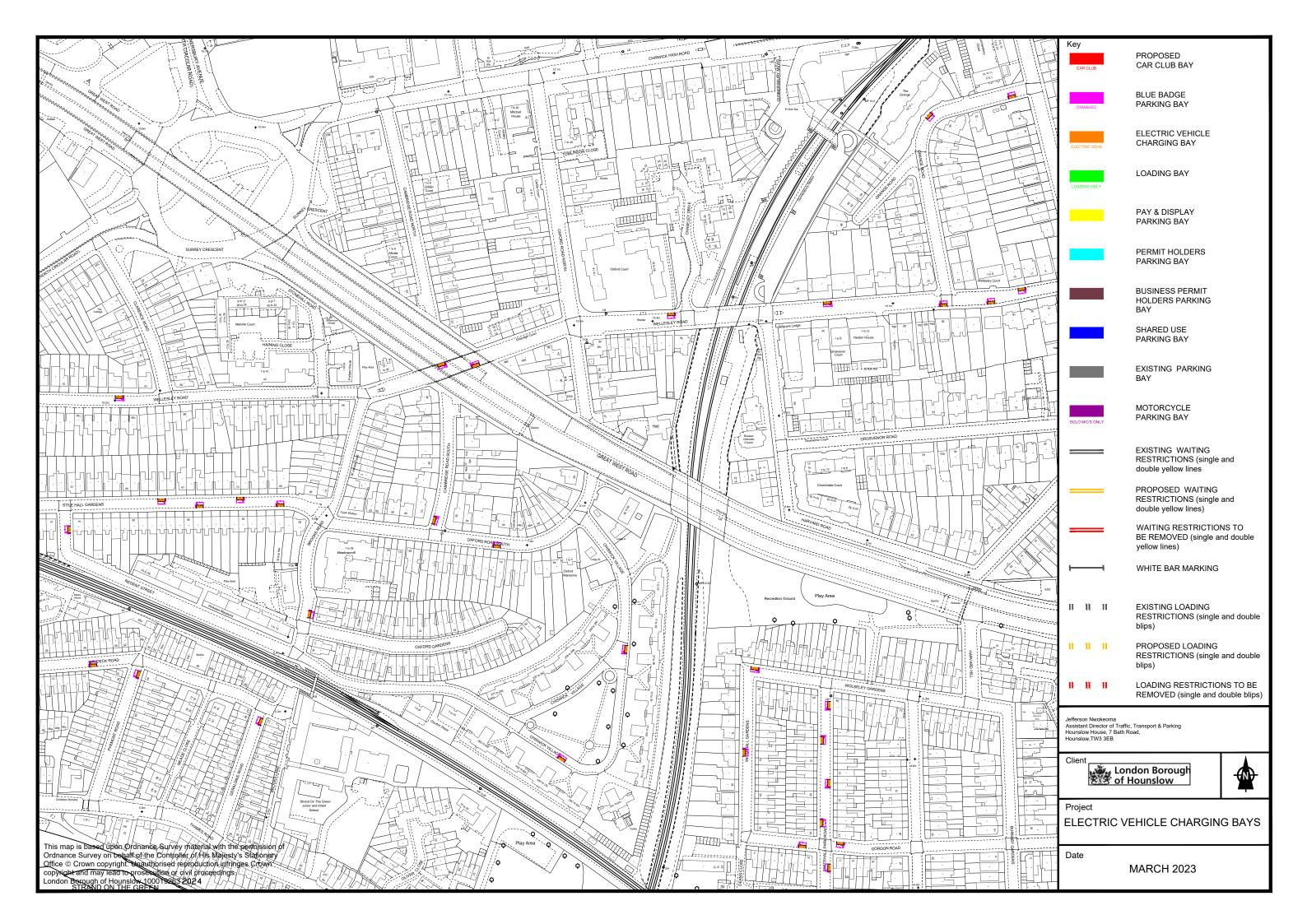
	CAR CLUB	PROPOSED CAR CLUB BAY
	DISABLED	BLUE BADGE PARKING BAY
33	ELECTRIC VEHS	ELECTRIC VEHICLE CHARGING BAY
DUKEROAD	LOADING ONLY	LOADING BAY
		PAY & DISPLAY PARKING BAY
93		PERMIT HOLDERS PARKING BAY
		BUSINESS PERMIT HOLDERS PARKING BAY
		SHARED USE PARKING BAY
		EXISTING PARKING BAY
	SOLO MIC'S ONLY	MOTORCYCLE PARKING BAY
		EXISTING WAITING RESTRICTIONS (single and double yellow lines
		PROPOSED WAITING RESTRICTIONS (single and double yellow lines)
		WAITING RESTRICTIONS TO BE REMOVED (single and double yellow lines)
	⊢	WHITE BAR MARKING
A Contraction of the second se	п ң п	EXISTING LOADING RESTRICTIONS (single and double blips)
	н ң п	PROPOSED LOADING RESTRICTIONS (single and double blips)
	нцп	LOADING RESTRICTIONS TO BE REMOVED (single and double blips)
se	Jefferson Nwokeoma Assistant Director of Traff Hounslow House, 7 Bath Hounslow,TW3 3EB	
6.9m + TCB	Client London Borough of Hounslow	
	Project ELECTRIC V	EHICLE CHARGING BAYS
	Date	MARCH 2023

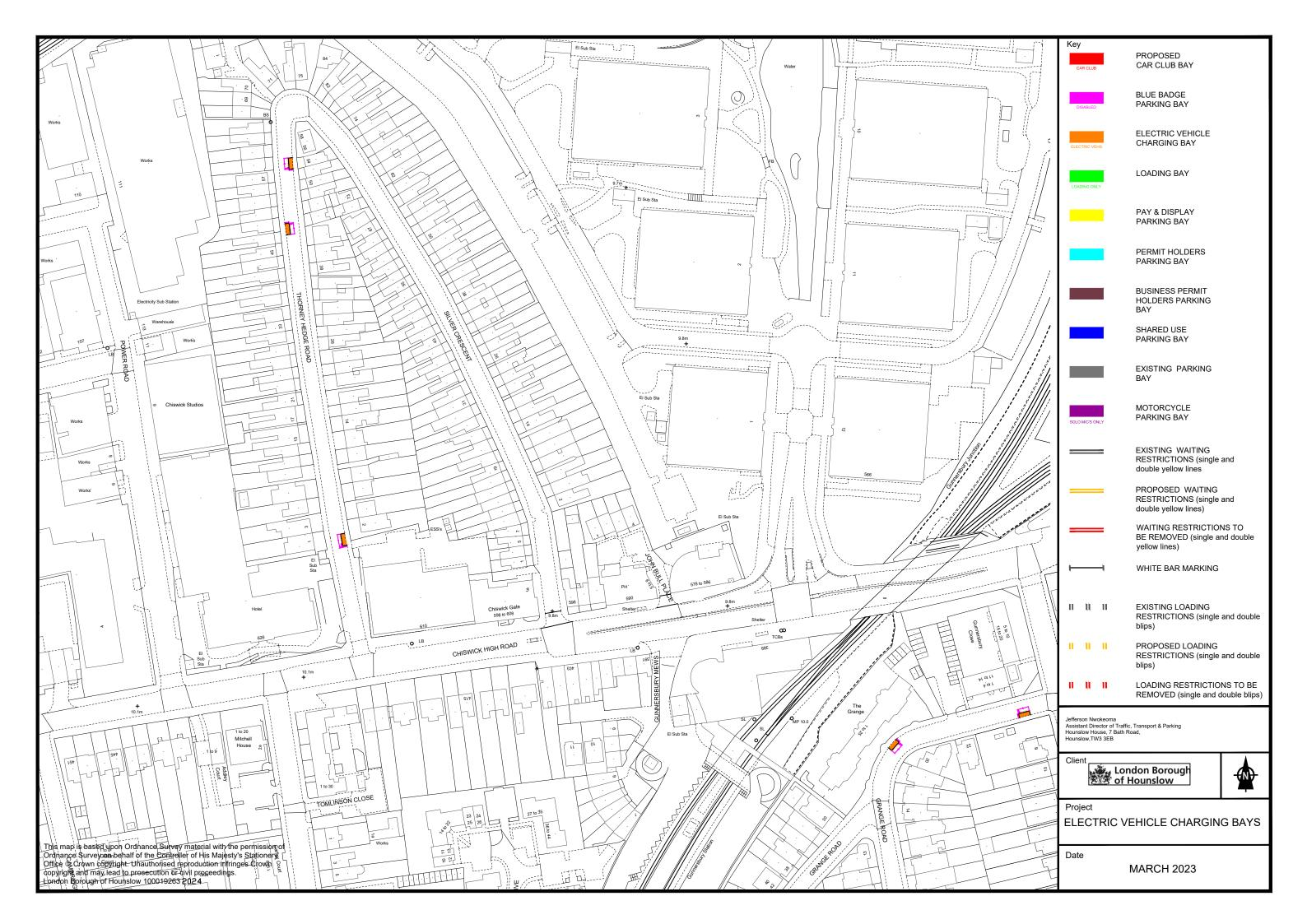






	Key		
	CAR CLUB	PROPOSED CAR CLUB BAY	
	DISABLED	BLUE BADGE PARKING BAY	
Chards Methodist at	ELECTRIC VEHS	ELECTRIC VEHICLE CHARGING BAY	
	LOADING ONLY	LOADING BAY	
+4.5m		PAY & DISPLAY PARKING BAY	
		PERMIT HOLDERS PARKING BAY	
		BUSINESS PERMIT HOLDERS PARKING BAY	
		SHARED USE PARKING BAY	
		EXISTING PARKING BAY	
	SOLO MC'S ONLY	MOTORCYCLE PARKING BAY	
		EXISTING WAITING RESTRICTIONS (single double yellow lines	and
		PROPOSED WAITING RESTRICTIONS (single double yellow lines)	and
		WAITING RESTRICTIO BE REMOVED (single a yellow lines)	-
	└─── ↓	WHITE BAR MARKING	
	пцп	EXISTING LOADING RESTRICTIONS (single blips)	and double
	нцп	PROPOSED LOADING RESTRICTIONS (single blips)	and double
	пщп	LOADING RESTRICTIO REMOVED (single and o	
	Jefferson Nwokeoma Assistant Director of Traffic, Transport & Parking Hounslow House, 7 Bath Road, Hounslow,TW3 3EB		
	Client London Borough of Hounslow		
	Project ELECTRIC VEHICLE CHARGING BAYS		
	Date MARCH 2023		







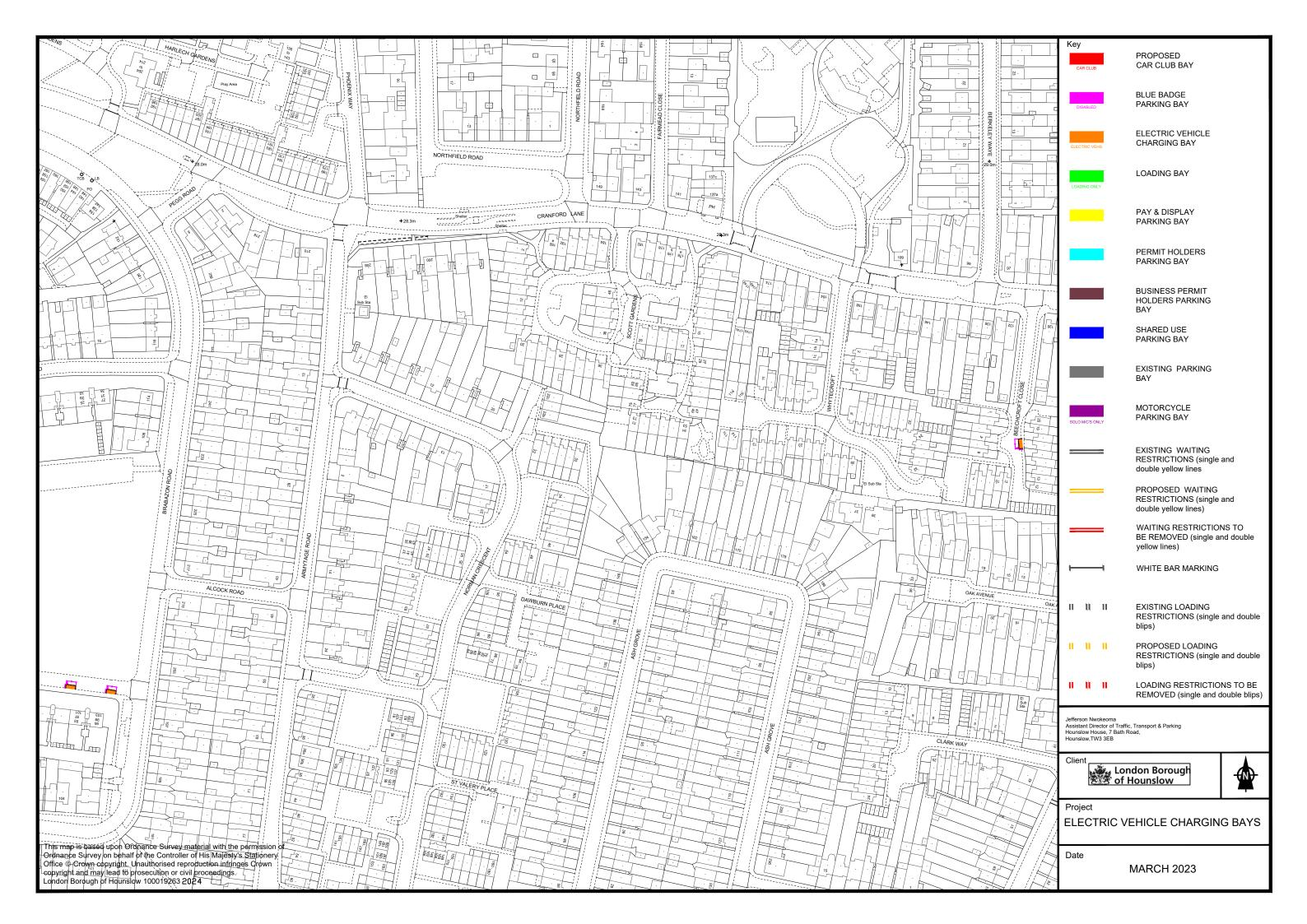
	Key CAR CLUB	PROPOSED CAR CLUB BAY
1	DISABLED	BLUE BADGE PARKING BAY
	ELECTRIC VEHS	ELECTRIC VEHICLE CHARGING BAY
	LOADING ONLY	LOADING BAY
		PAY & DISPLAY PARKING BAY
		PERMIT HOLDERS PARKING BAY
		BUSINESS PERMIT HOLDERS PARKING BAY
		SHARED USE PARKING BAY
	_	EXISTING PARKING BAY
	SOLO MC'S ONLY	MOTORCYCLE PARKING BAY
		EXISTING WAITING RESTRICTIONS (single and double yellow lines
		PROPOSED WAITING RESTRICTIONS (single and double yellow lines)
Ŧ		WAITING RESTRICTIONS TO BE REMOVED (single and double yellow lines)
. 4	⊢	WHITE BAR MARKING
	н Ц н	EXISTING LOADING RESTRICTIONS (single and double blips)
	пцп	PROPOSED LOADING RESTRICTIONS (single and double blips)
	н Ц п	LOADING RESTRICTIONS TO BE REMOVED (single and double blips)
*	Jefferson Nwokeoma Assistant Director of Traffi Hounslow House, 7 Bath R Hounslow,TW3 3EB	
	Client London Borough of Hounslow	
	Project ELECTRIC V	EHICLE CHARGING BAYS
	Date	MARCH 2023



~ / / / / \			
		PROPOSED CAR CLUB BAY	
h n	DISABLED	BLUE BADGE PARKING BAY	
	ELECTRIC VEHS	ELECTRIC VEHICLE CHARGING BAY	
		LOADING BAY	
		PAY & DISPLAY PARKING BAY	
		PERMIT HOLDERS PARKING BAY	
		BUSINESS PERMIT HOLDERS PARKING BAY	
59		SHARED USE PARKING BAY	
		EXISTING PARKING BAY	
	SOLO M/C'S ONLY	MOTORCYCLE PARKING BAY	
		EXISTING WAITING RESTRICTIONS (single	and
		double yellow lines PROPOSED WAITING	
\searrow		RESTRICTIONS (single double yellow lines)	and
•		WAITING RESTRICTIO BE REMOVED (single a yellow lines)	
$\sum /$		WHITE BAR MARKING	
	пщп	EXISTING LOADING RESTRICTIONS (single blips)	and double
	н ң п	PROPOSED LOADING RESTRICTIONS (single blips)	and double
0	нын	LOADING RESTRICTIO REMOVED (single and c	
XI	Jefferson Nwokeoma Assistant Director of Traffic, Transport & Parking Hounslow House, 7 Bath Road, Hounslow,TW3 3EB		
	Client London Borough of Hounslow		
TILLEY	Project ELECTRIC VEHICLE CHARGING BAYS		
B TILLEY ROAD	Date	MARCH 2023	



	14	
		PROPOSED CAR CLUB BAY
	DISABLED	BLUE BADGE PARKING BAY
	ELECTRIC VEHS	ELECTRIC VEHICLE CHARGING BAY
	LOADING ONLY	LOADING BAY
		PAY & DISPLAY PARKING BAY
22		PERMIT HOLDERS PARKING BAY
		BUSINESS PERMIT HOLDERS PARKING BAY
		SHARED USE PARKING BAY
		EXISTING PARKING BAY
	SOLO M/C'S ONLY	MOTORCYCLE PARKING BAY
		EXISTING WAITING RESTRICTIONS (single and double yellow lines
		PROPOSED WAITING RESTRICTIONS (single and double yellow lines)
		WAITING RESTRICTIONS TO BE REMOVED (single and double yellow lines)
28	└── ┥	WHITE BAR MARKING
STROUT	н ң п	EXISTING LOADING RESTRICTIONS (single and double blips)
STBOURNE	нйн	PROPOSED LOADING RESTRICTIONS (single and double blips)
52		LOADING RESTRICTIONS TO BE REMOVED (single and double blips)
	Jefferson Nwokeoma Assistant Director of Traffic, Transport & Parking Hounslow House, 7 Bath Road, Hounslow,TW3 3EB	
	Client London Borough of Hounslow	
	Project ELECTRIC VEHICLE CHARGING BAYS	
	Date MARCH 2023	

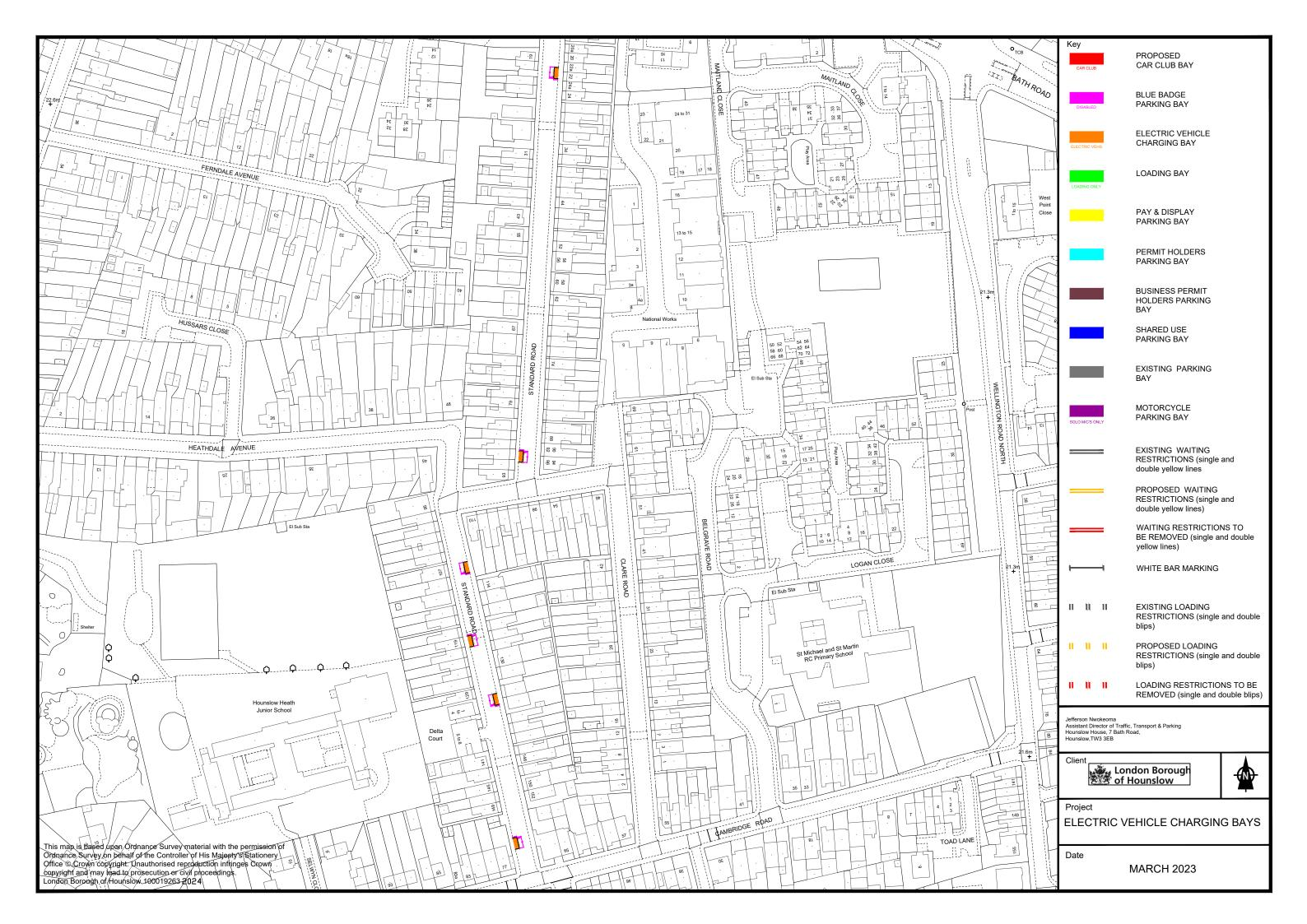


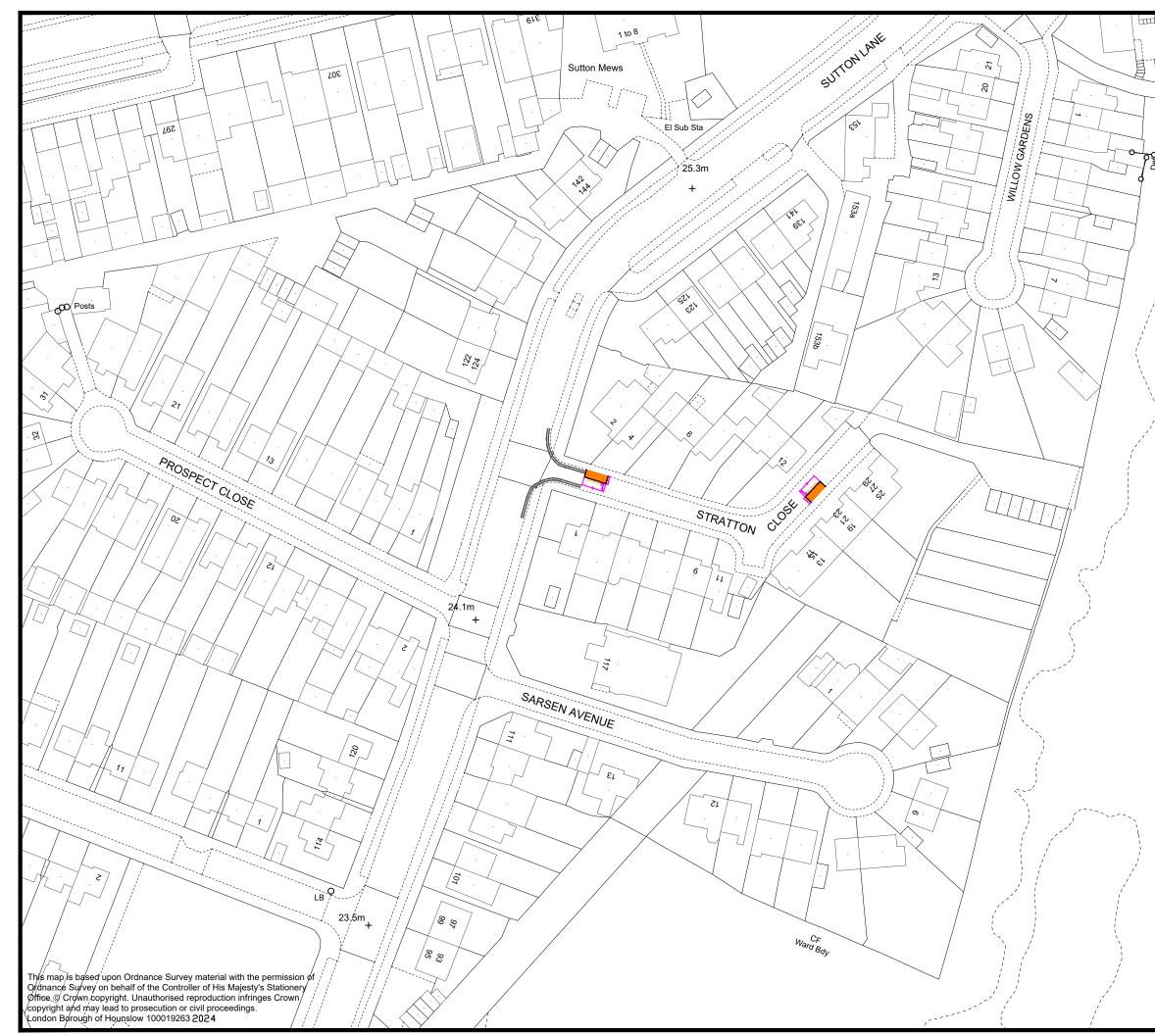


	Key	
	CAR CLUB	PROPOSED CAR CLUB BAY
	CARCEUB	
X//		BLUE BADGE
	DISABLED	PARKING BAY
12 B.		ELECTRIC VEHICLE
	ELECTRIC VEHS	CHARGING BAY
5		
		LOADING BAY
	LOADING ONLY	
it its		
11: 11		PAY & DISPLAY
		PARKING BAY
28 \\ + \\ 20.4m		
· · · · ·		PERMIT HOLDERS
		PARKING BAY
1 - The second		
<u> </u>		BUSINESS PERMIT HOLDERS PARKING
, · ·		BAY
		SHARED USE
		PARKING BAY
0		
fin i		EXISTING PARKING
		BAY
- nª		MOTORCYCLE
·	SOLO M/C'S ONLY	PARKING BAY
'T V J		
		EXISTING WAITING
		RESTRICTIONS (single and double yellow lines
		PROPOSED WAITING RESTRICTIONS (single and
		double yellow lines)
281		WAITING RESTRICTIONS TO
Int \		BE REMOVED (single and double
<u> </u>		yellow lines)
\[\] \[++	WHITE BAR MARKING
8 ⁹ / /		
	пйп	EXISTING LOADING
N ST		RESTRICTIONS (single and double blips)
$\mathbf{\mathbf{x}}$		
\mathcal{K}		PROPOSED LOADING RESTRICTIONS (single and double
/		blips)
H ~		LOADING RESTRICTIONS TO BE
		REMOVED (single and double blips)
1 1 1 1 1 1 1 1 1 1 1 1 1 1 1 1 1 1 1		
348	Jefferson Nwokeoma Assistant Director of Traffi Hourslow House, 7 Bath F	c, Transport & Parking
350	Hounslow House, 7 Bath F Hounslow,TW3 3EB	wau,
	Client	
\searrow \searrow	Lor	ndon Borough Hounslow
\searrow	ef in the second second	Hounslow
	Project	
$\langle \langle \cdot \rangle$	-	EHICLE CHARGING BAYS
		ETHOLE CHARGING BAYS
$\$		
\backslash	Date	
\searrow		MARCH 2023
$\langle \rangle / \langle \rangle$		

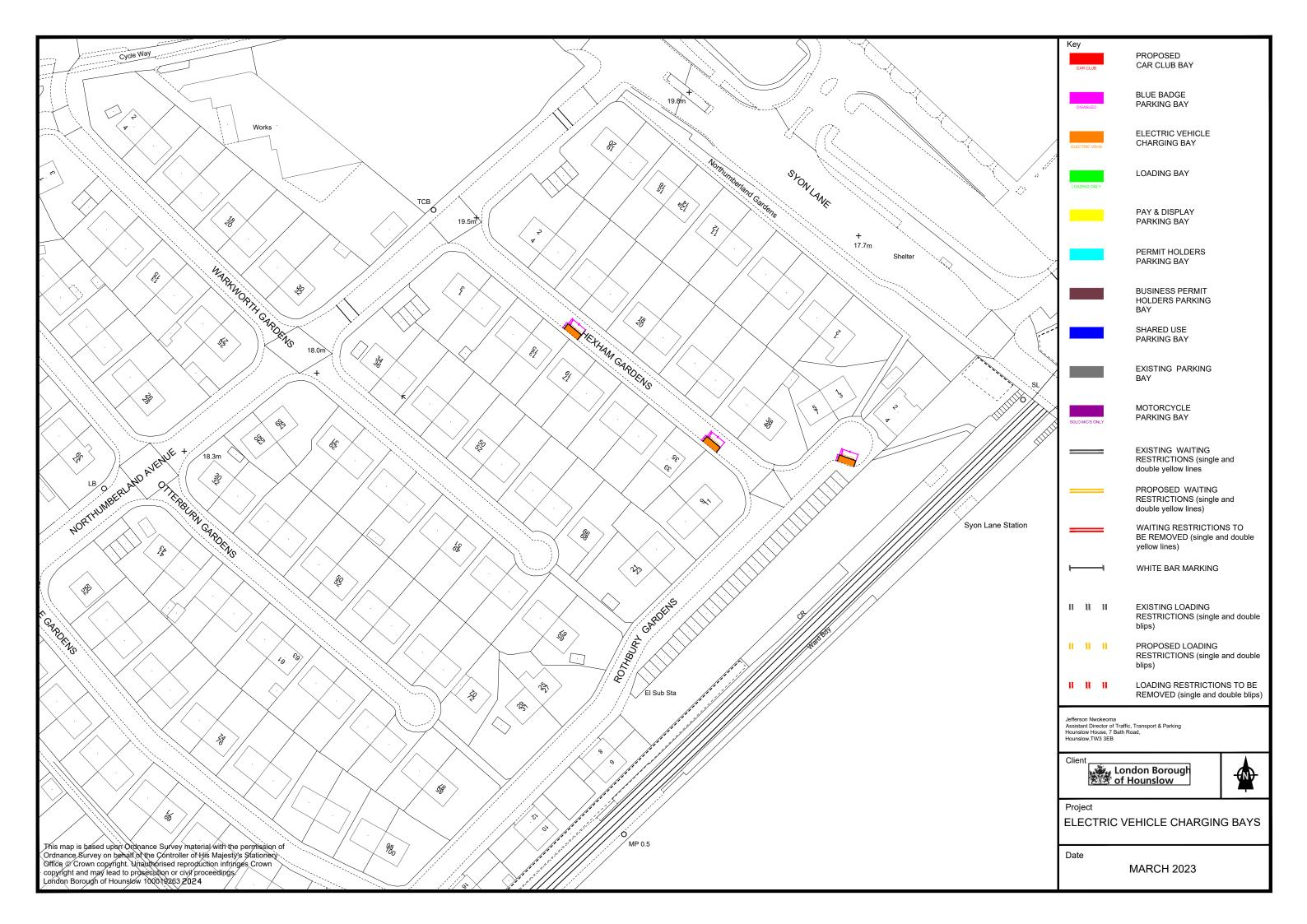


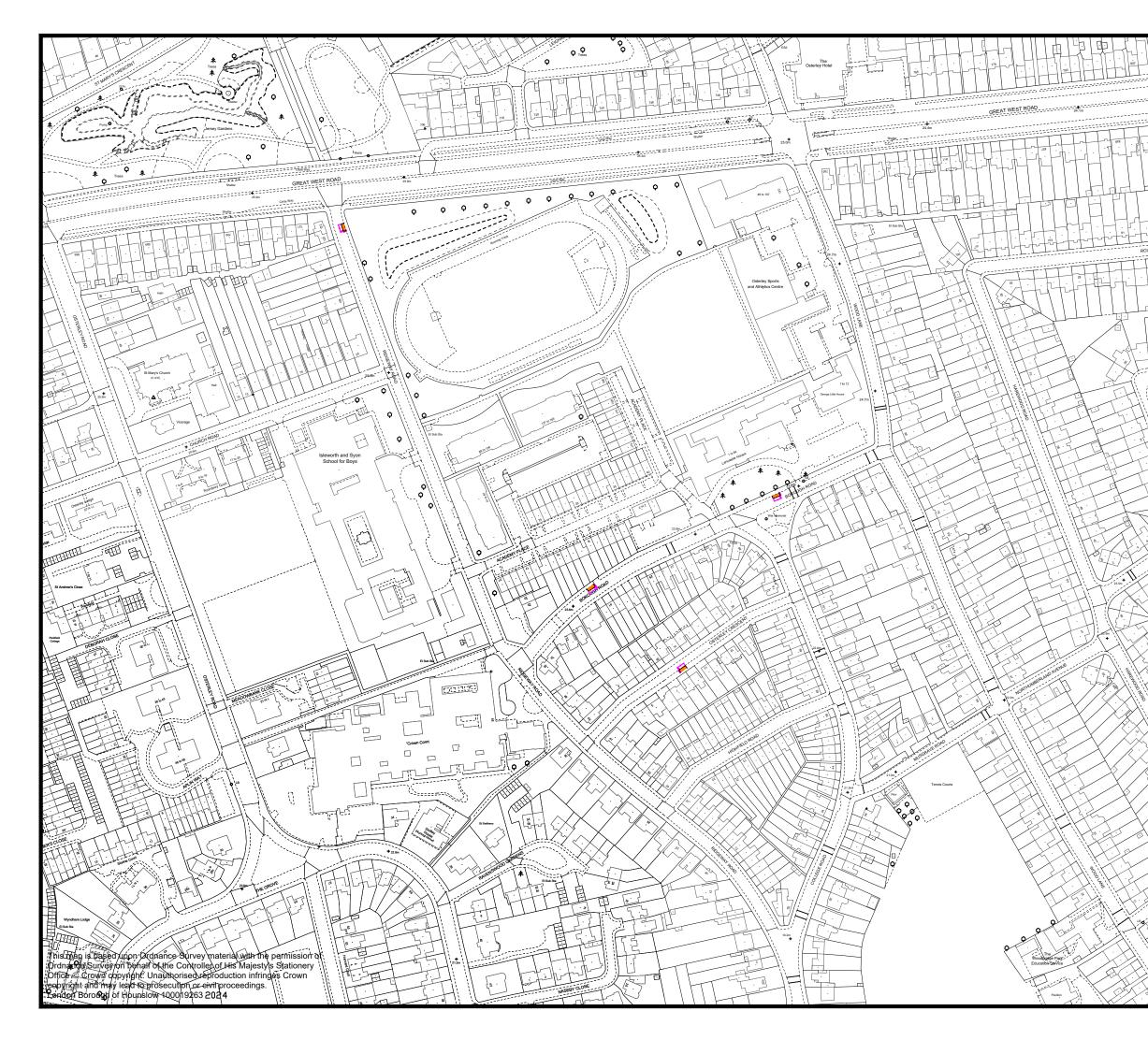
$\overline{\mathbf{v}}$			
\sum	Key CAR CLUB	PROPOSED CAR CLUB BAY	
	DISABLED	BLUE BADGE PARKING BAY	
	ELECTRIC VEHS	ELECTRIC VEHICLE CHARGING BAY	
	LOADING ONLY	LOADING BAY	
		PAY & DISPLAY PARKING BAY	
		PERMIT HOLDERS PARKING BAY	
		BUSINESS PERMIT HOLDERS PARKING BAY	
43		SHARED USE PARKING BAY	
$\left \right $		EXISTING PARKING BAY	
	SOLO MIC'S ONLY	MOTORCYCLE PARKING BAY	
<i>2</i> %		EXISTING WAITING RESTRICTIONS (single and double yellow lines	
		PROPOSED WAITING RESTRICTIONS (single and double yellow lines)	
		WAITING RESTRICTIONS TO BE REMOVED (single and double yellow lines)	
	└── →	WHITE BAR MARKING	
	п ң п	EXISTING LOADING RESTRICTIONS (single and double blips)	
\searrow		PROPOSED LOADING RESTRICTIONS (single and double blips)	
	н ц н	LOADING RESTRICTIONS TO BE REMOVED (single and double blips)	
H	Jefferson Nwokeoma Assistant Director of Traffic, Transport & Parking Hounslow House, 7 Bath Road, Hounslow,TW3 3EB		
	Client London Borough of Hounslow		
	Project ELECTRIC VEHICLE CHARGING BAYS		
200	Date MARCH 2023		



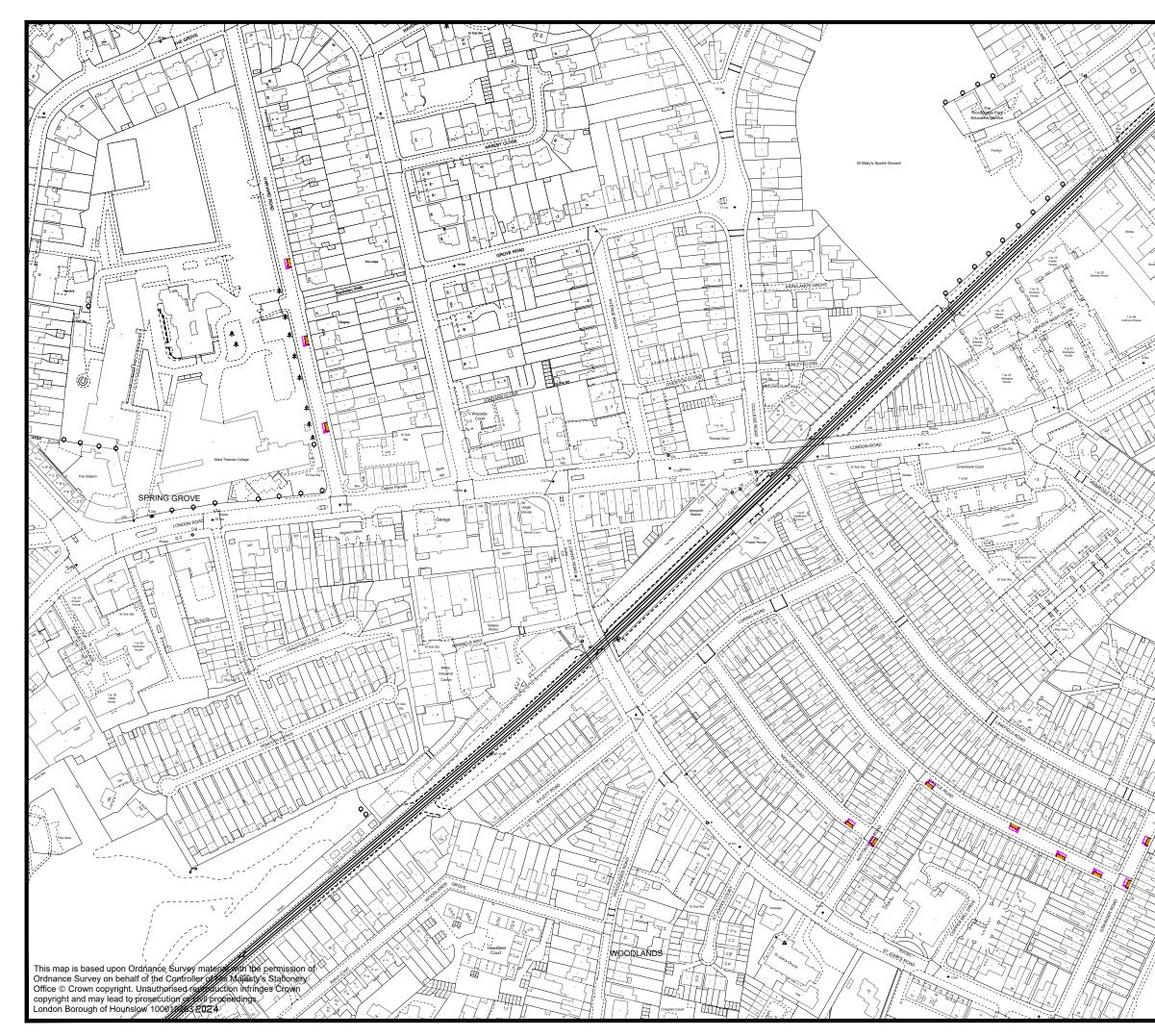


		PROPOSED CAR CLUB BAY	
	DISABLED	BLUE BADGE PARKING BAY	
`````	ELECTRIC VEHS	ELECTRIC VEHICLE CHARGING BAY	
	LOADING ONLY	LOADING BAY	
		PAY & DISPLAY PARKING BAY	
		PERMIT HOLDERS PARKING BAY	
· · · · · · · · · · · · · · · · · · ·		BUSINESS PERMIT HOLDERS PARKING BAY	
		SHARED USE PARKING BAY	
) /		EXISTING PARKING BAY	
	SOLO MIC'S ONLY	MOTORCYCLE PARKING BAY	
		EXISTING WAITING RESTRICTIONS (single and double yellow lines	
		PROPOSED WAITING RESTRICTIONS (single and double yellow lines)	
		WAITING RESTRICTIONS TO BE REMOVED (single and double yellow lines)	
	<b>I</b>	WHITE BAR MARKING	
	н Ц н	EXISTING LOADING RESTRICTIONS (single and double blips)	
	пцп	PROPOSED LOADING RESTRICTIONS (single and double blips)	
	нщи	LOADING RESTRICTIONS TO BE REMOVED (single and double blips)	
Jefferson Nwokeoma Assistant Director of Traffic, Transport & Parking Hounslow House, 7 Bath Road, Hounslow,TW3 3EB			
	Client London Borough of Hounslow		
Project ELECTRIC VEHICLE CHARGING BA			
	Date	MARCH 2023	





	Key	PROPOSED CAR CLUB BAY	
	DISABLED	BLUE BADGE PARKING BAY	
	ELECTRIC VEHS	ELECTRIC VEHICLE CHARGING BAY	
	LOADING ONLY	LOADING BAY	
KBOROUGH AVENUE		PAY & DISPLAY PARKING BAY	
o <u>v</u>		PERMIT HOLDERS PARKING BAY	
		BUSINESS PERMIT HOLDERS PARKING BAY	
ALBURY AVENUE		SHARED USE PARKING BAY	
		EXISTING PARKING BAY	
	SOLO MIC'S ONLY	MOTORCYCLE PARKING BAY	
		EXISTING WAITING RESTRICTIONS (single double yellow lines	and
		PROPOSED WAITING RESTRICTIONS (single double yellow lines)	and
		WAITING RESTRICTIO BE REMOVED (single a yellow lines)	-
	<b>↓</b>	WHITE BAR MARKING	
	пщп	EXISTING LOADING RESTRICTIONS (single blips)	and double
	пцп	PROPOSED LOADING RESTRICTIONS (single blips)	and double
		LOADING RESTRICTIO REMOVED (single and c	
	Jefferson Nwokeoma Assistant Director of Traffic, Transport & Parking Hounslow House, 7 Bath Road, Hounslow,TW3 3EB		
	Client London Borough of Hounslow		
	Project ELECTRIC VEHICLE CHARGING BAYS		
	Date MARCH 2023		



	Key CAR CLUB	PROPOSED CAR CLUB BAY	
	DISABLED	BLUE BADGE PARKING BAY	
	ELECTRIC VEHS	ELECTRIC VEHICLE CHARGING BAY	
	LOADING ONLY	LOADING BAY	
		PAY & DISPLAY PARKING BAY	
		PERMIT HOLDERS PARKING BAY	
Harton School		BUSINESS PERMIT HOLDERS PARKING BAY	
		SHARED USE PARKING BAY	
		EXISTING PARKING BAY	
	SOLO MIC'S ONLY	MOTORCYCLE PARKING BAY	
		EXISTING WAITING RESTRICTIONS (single and double yellow lines	
		PROPOSED WAITING RESTRICTIONS (single and double yellow lines)	
		WAITING RESTRICTIONS TO BE REMOVED (single and double yellow lines)	
	<b>↓</b>	WHITE BAR MARKING	
SMALLBERRY AVENU	н ң п	EXISTING LOADING RESTRICTIONS (single and double blips)	
	нцп	PROPOSED LOADING RESTRICTIONS (single and double blips)	
	н ң п	LOADING RESTRICTIONS TO BE REMOVED (single and double blips)	
	Jefferson Nwokeoma Assistant Director of Traffic, Transport & Parking Hounslow House, 7 Bath Road, Hounslow,TW3 3EB		
	Client London Borough of Hounslow		
•	Project ELECTRIC VEHICLE CHARGING BAYS		
()	Date MARCH 2023		

