

Deposited Documents – Reference TMO/P020/22

Held on deposit online Placed on deposit on Friday, 27 October 2023

Amendment to Osterley Station Controlled Parking Zone.

Contents:

- 1. Notice of Intent dated 27 October 2023
- 2. Made Traffic Management Orders
 - A. The London Borough of Hounslow (Waiting and Loading Restriction) (Amendment No.334) Order 2023
 - B. The London Borough of Hounslow (Osterley Station) (Parking Places) (2009, No.10) (Amendment No.13) Order 2023
- 3. Notice of Intent dated 19 August 2022
- 4. Proposed Traffic Management Orders
 - C. The London Borough of Hounslow (Waiting and Loading Restriction) (Amendment No.**) Order 20**
 - D. The London Borough of Hounslow (Osterley Station) (Parking Places) Order 20**
- 5. Statement of Reasons
- 6. Plans
- 7. Existing Traffic Management Orders

Any queries regarding these deposited documents should be sent by email to trafficorders@hounslow.gov.uk or alternatively a voicemail can be left on extension 3322.



Amendments to Osterley Station Controlled Parking Zone - Osterley Avenue

- A. The London Borough of Hounslow (Waiting and Loading Restriction) (Amendment No.334) Order 2023
- B. The London Borough of Hounslow (Osterley Station) (Parking Places) (2009, No.10) (Amendment No.13) Order 2023
- The London Borough of Hounslow hereby gives notice that on 26 October 2023 it made the above Orders under the Road Traffic Regulation Act 1984. The Orders will come into operation on 28 October 2023.
- The general effect of the Waiting and Loading Order will be to amend the lengths of waiting restrictions in Osterley Avenue to accommodate extended parking bays and one new parking bay.
- 3. The general effect of the Osterley Station Parking Places Order would be to increase the length of parking bays and introduce one new parking bay in Osterley Avenue.
- 4. Documents giving further information of the proposed Orders can be viewed for a period of six weeks from the date of this Notice online at hourslow.gov.uk by typing in the term "traffic notices" in the search bar.
- 5. Any person desiring to question the validity of the Orders or any provision contained therein on the grounds that they are not within the relevant powers of the Road Traffic Regulation Act 1984, or that any of the relevant regulations made thereunder have not been complied with in relation to the Orders may, within six weeks of the date on which the Orders were made, make an application for the purpose to the High Court.

Dated 26 October 2023

Jefferson Nwokeoma Assistant Director Traffic, & Transport & Parking

Page 1 of 1 P020-22 NOM



Traffic Management Order

2023 No.69

The London Borough of Hounslow (Waiting and Loading Restriction) (Amendment No.334) Order 2023

Made on 26 October 2023 Coming into operation on 28 October 2023

The Council of the London Borough of Hounslow, after consulting the Commissioner of Police of the Metropolis, in exercise of the powers conferred by sections 6 and 124 to the Road Traffic Regulation Act 1984¹ as amended, and of all other enabling powers hereby make the following Order:

- This Order shall come into operation on 28 October 2023 and may be cited as the London Borough of Hounslow (Waiting and Loading Restriction) (Amendment No.334) Order 2023.
- Without prejudice to the validity of anything done or to any liability incurred in respect of any act or omission before the coming into operation of this Order, The London Borough of Hounslow (Waiting and Loading Restriction) Order 2008² shall have effect as though the item numbered 391 in Schedule 1 to that Order was substituted with the items similarly numbered and set out in the Schedule to this Order.

Dated this twenty-sixth day of October 2023

Assistant Director for Traffic, Transport & Parking (the officer appointed for the purpose)

1 1984 c.27

² 2008/34

Page 1 of 3 2023/69

Schedule

	1 -		
1 Street Reference	2 Item Number	3 Street	4 Prescribed hours - see Schedule 3
391	ai	Osterley Avenue, Isleworth, north-west side, between the south-western kerb-line of Thornbury Road and a point 10 metres south-west of that kerb-line	A
391	aii	Osterley Avenue, Isleworth, north-west side, from a point 13 metres south-west of the south-western kerb-line of Thornbury Road to a point 15.3 metres east of the north-eastern boundary wall of No.1 Osterley Avenue	PP
391	aiii	Osterley Avenue, Isleworth, north-west side, from a point 5.3 metres east of the north-eastern boundary wall of No.1 Osterley Avenue to a point 2.4 metres west of the north-eastern boundary wall of No.1 Osterley Avenue	PP
391	aiv	Osterley Avenue, Isleworth, north-west side, from a point 13.4 metres southwest of the north-eastern boundary wall of No.1 Osterley Avenue to a point 9.9 metres north-east of the north-eastern flank wall of No.13 Osterley Avenue	PP
391	av	Osterley Avenue, Isleworth, north-west side, from a point 1.4 metres north-east of the north-eastern flank wall of No.13 Osterley Avenue to a point 6 metres north-east of the party wall of Nos.17/19 Osterley Avenue	PP
391	avi	Osterley Avenue, Isleworth, north-west side, from a point 6 metres south-west of the party wall of Nos.17/19 Osterley Avenue to a point 1 metre north-east of the party wall of Nos.25/27 Osterley Avenue	PP
391	avii	Osterley Avenue, Isleworth, north-west side, from a point 4.1 metres south-west of the party wall of Nos.25/27 Osterley Avenue to a point 10 metres north-east of the party wall of Nos.29c/31 Osterley Avenue	PP
391	aviii	Osterley Avenue, Isleworth, north-west side, between a point opposite the common boundary of Nos.29c/31 Osterley Avenue north-eastwards for a distance of 10 metres	А
391	aix	Osterley Avenue, Isleworth, north-west side, from the party wall of Nos.29c/31 Osterley Avenue to a point 4.5 metres north-east of the party wall of Nos.31/33 Osterley Avenue	PP
391	ax	Osterley Avenue, Isleworth, north-west side, from a point 5.0 metres south-west of the party wall of Nos. 31/33 Osterley Avenue to a point 1.5 metres south-west of the party wall of Nos. 33/35 Osterley Avenue	PP
391	axi	Osterley Avenue, Isleworth, north-west side, from a point 2.5 metres north-east of the south-western flank wall of No.35 Osterley Avenue to a point 3 metres south-west of the boundary of Nos.35/37a Osterley Avenue	PP
391	axii	Osterley Avenue, Isleworth, north-west side, from a point 3 metres south-west of the common boundary of Nos.35 and 37a Osterley Avenue south-westwards for 10 metres	A
391	bi	Osterley Avenue, Isleworth, south-east side, from the south-western extremity of Osterley Avenue to a point 4.5 metres south-west of the party wall of Nos.32/34 Osterley Avenue	PP

Page 2 of 3 2023/69

Schedule (continued)

1 Street Reference	2 Item Number	3 Street	4 Prescribed hours - see Schedule 3
391	bii	Osterley Avenue, Isleworth, south-east side, from a point 5 metres north-east from the party wall of Nos. 32/34 Osterley Avenue to a point 5 metres south-west of the party wall of Nos.30/30A Osterley Avenue	PP
391	biii	Osterley Avenue, Isleworth, south-east side, from a point 5.0 metres north-east of the party wall of Nos. 30/30A Osterley Avenue to a point 5.0 metres south-west of the party wall of Nos. 26/28 Osterley Avenue	PP
391	biv	Osterley Avenue, Isleworth, south-east side, from a point 5 metres north-east of the party wall of Nos.26/28 Osterley Avenue to a point 12.8 metres south-west of the north-eastern flank wall of No.22 Osterley Avenue	PP
391	bv	Osterley Avenue, Isleworth, south-east side, from a point 2.8 metres south-west of the north-eastern flank wall of No.22 Osterley Avenue to a point 5 metres south-west of Nos.18/20 Osterley Avenue	PP
391	bvi	Osterley Avenue, Isleworth, south-east side, from a point 5 metres north-east of the party wall of Nos.18/20 Osterley Avenue to a point 1.6 metres north-east of the south-western flank wall of No.16 Osterley Avenue north-eastwards	PP
391	bvii	Osterley Avenue, Isleworth, south-east side, from the party wall of Nos.14/16 Osterley Avenue to the party wall of Nos.6/8 Osterley Avenue	PP
391	bviii	Osterley Avenue, Isleworth, south-east side, from the party wall of Nos. 2/4 Osterley Avenue to a point 8.5 metres north-east of the common boundary of No. 2 Osterley Avenue and No. 152 Thornbury Road	PP
391	bix	Osterley Avenue, Isleworth, south-east side, between the south-western kerb-line of Thornbury Road and a point 10 metres south-west of that kerb-line	А

EXPLANATORY NOTE

(This Note is not part of the Order, but is intended to indicate its general purport.)

This Order further amends the Hounslow (Waiting and Loading Restriction) Order 2008 by amending waiting restrictions in Osterley Avenue, Isleworth.

Page 3 of 3 2023/69



Traffic Management Order

2023 No.68

The London Borough of Hounslow (Osterley Station) (Parking Places) (2009, No.10) (Amendment No.13) Order 2023

Made on 26 October 2023 Coming into operation on 28 October 2023

The Council of the London Borough of Hounslow, after consulting the Commissioner of Police of the Metropolis, in exercise of the powers conferred by Sections 45, 46, 49, 51 and 124 of the Road Traffic Regulation Act 1984¹ as amended, and of all other enabling powers hereby make the following Order:

- 1. This Order which shall come into operation on 28 October 2023 may be cited as the London Borough of Hounslow (Osterley Station) (Parking Places) (2009, No.10) (Amendment No.13) Order 2023.
- 2. Without prejudice to the validity of anything done or to any liability incurred in respect of any act or omission before the coming into operation of this Order, the London Borough of Hounslow (Osterley Station) (Parking Places) (No.10) 2009² shall have effect as though the items numbered 153, 157, 158 and 161 in Schedule 7 to that Order were substituted with the items similarly numbered and set out in the Schedule to this Order, and that the item numbered 162a set out in the Schedule to this Order was added to Schedule 7 to that Order.

Dated this twenty-sixth day of October 2023

Jefferson Nwokeoma

Assistant Director of Traffic, Transport & Parking

Page 1 of 2 2023/68

¹ 1984 c.27

² LBH 2009/25

Schedule

1 No. of parking place	2 Designated parking place	3 Special manner of standing
153	Osterley Avenue, Isleworth, the north-west side, from a point 1.4 metres north-east of the north-eastern flank wall of No.13 Osterley Avenue north-eastwards for a distance of 8.5 metres	-
157	Osterley Avenue, Isleworth, the north-west side, from a point 2.5 metres north-east of the south-western flank wall of No. 35 Osterley Avenue north-eastwards for a distance of 9.4 metres	-
158	Osterley Avenue, Isleworth, the south-east side, from a point 5.0 metres north-east from the party wall of Nos. 32/34 Osterley Avenue southwestwards for a distance of 9.5 metres	-
161	Osterley Avenue, Isleworth, the south-east side, from a point 2.8 metres south-west of the north-eastern flank wall of No. 22 Osterley Avenue south-westwards for a distance of 10 metres	-
162a	Osterley Avenue, Isleworth, the south-east side, from a point 1.6 metres north-east of the south-western flank wall of No.16 Osterley Avenue north-eastwards for a distance of 4.5 metres	-



Proposed amendments to Osterley Station Controlled Parking Zone

- A. The London Borough of Hounslow (Waiting and Loading Restriction) (Amendment No.**) Order 20**
- B. The London Borough of Hounslow (Osterley Station) (Parking Places) Order 20**
- The London Borough of Hounslow proposes to make the above Orders under the Road Traffic Regulation Act 1984.
- The general effect of the Waiting and Loading Order would be to reduce the length of "no waiting" restrictions to accommodate extended parking bays and one new parking bay on Osterley Avenue.
- 3. The general effect of the Osterley Station Parking Places Order would be to increase the length of four "permit holder" parking bays and introduce one new "permit holder" parking bay on Osterley Avenue.
- Documents giving further information of the proposed Orders can be viewed for a period of 21 days from the date of this Notice online at hounslow.gov.uk by typing in the term "traffic notices" in the search bar.
- 5. Any person wishing to object to the proposed Orders should send a statement in writing, stating the grounds of the objection, to the Assistant Director of Traffic, Transport & Parking, Hounslow Council, Hounslow House, 7 Bath Road, Hounslow, Middlesex TW3 3EB or by email to trafficorders@hounslow.gov.uk quoting the reference TMO/P020/22, to be received by no later than Friday, 9 September 2022.

Dated 19 August 2022

Jefferson Nwokeoma Assistant Director Traffic, & Transport & Parking

Page 1 of 1 P020-22 NOI



Traffic Management Order

20** No.**

The London Borough of Hounslow (Waiting and Loading Restriction) (Amendment No.**) Order 20**

Made on ** ***** 20**
Coming into operation on ** ***** 20**

The Council of the London Borough of Hounslow, after consulting the Commissioner of Police of the Metropolis, in exercise of the powers conferred by sections 6 and 124 to the Road Traffic Regulation Act 1984¹ as amended, and of all other enabling powers hereby make the following Order:

- 1 This Order shall come into operation on ** ***** 20** and may be cited as the London Borough of Hounslow (Waiting and Loading Restriction) (Amendment No.**) Order 20**.
- Without prejudice to the validity of anything done or to any liability incurred in respect of any act or omission before the coming into operation of this Order, The London Borough of Hounslow (Waiting and Loading Restriction) Order 2008² shall have effect as though the item numbered 391 in Schedule 1 to that Order was substituted with the item similarly numbered and set out in the Schedule to this Order.

Dated this ***** day of ***** 20**

Assistant Director for Traffic, Transport & Parking (the officer appointed for the purpose)

Page 1 of 3 20**/**

^{1 1984} c.27

² 2008/34

Schedule

1	2	3
Item Number	Street	Prescribed hours
391	Osterley Avenue, Isleworth,	
	(a) north-west side,	
	(i) from a point 0.90 metre north-east of the party wall of Nos 1/3 Osterley Avenue, south-westwards for a distance of 7.2 metres.	PP
	(ii) from a point 9.9 metres north-east of the north-eastern flank wall of No. 13 Osterley Avenue, north-eastwards for a distance of 22.0 metres.	PP
	(iii) from a point 1.4 metres north-east of the north-eastern fank wall of No. 13 Osterley Avenue, south-westwards for a distance of 16.0 metres.	PP
	(iv) from a point 3.0 metres south-west of the south-western flank wall of No. 35 Osterley Avenue, north-eastwards for a distance of 5.6 metres.	PP
	(b) south-east side,	PP
	(i) from a point 6.1 metres north-east of the south-western flank wall of No. 16 Osterley Avenue, north-eastwards for a distance of 30.0 metres.	PP
	(ii) from a point 1.6 metres north-east of the south-western flank wall of No. 16 Osterley Avenue, south-westwards for a distance of 8.0 metres.	PP
	(iii) from a point 2.8 metres south-west of the north-eastern flank wall of No. 22 Osterley Avenue, north-eastwards for a distance of 9.0 metres.	PP
	(iv) from a point 5.0 metres north-east of the party wall of Nos. 26/28 Osterley Avenue, north-eastwards for a distance of 7.0 metres.	
	(v) from a point 5.0 metres north-east of the party wall of Nos. 32/34 Osterley Avenue, north-eastwards for a distance of 11.4 metres.	PP PP
	(vi) from the south-western extremity of Osterley Avenue to a point 2.8 metres south-west of the party wall of Nos. 32/34 Osterley Avenue.	

20**/**

EXPLANATORY NOTE

(This Note is not part of the Order, but is intended to indicate its general purport.)

This Order further amends the Hounslow (Waiting and Loading Restriction) Order 2008 by amending waiting restrictions in Osterley Avenue, Isleworth.

Page 3 of 3 20**/**



Traffic Management Order

20** No.**

The London Borough of Hounslow (Osterley Station) (Parking Places) (Amendment No.**) Order 20**

Made on ** ***** 20** Coming into operation on ** ***** 20*

The Council of the London Borough of Hounslow, after consulting the Commissioner of Police of the Metropolis, in exercise of the powers conferred by Sections 6 and 124 of the Road Traffic Regulation Act 1984¹ as amended, and of all other enabling powers hereby make the following Order:

- This Order which shall come into operation on ** ***** 20** may be cited as the 1. London Borough of Hounslow (Osterley Station) (Parking Places) (2009, No. 10) (Amendment No.**) Order 20**.
- 2. Without prejudice to the validity of anything done or to any liability incurred in respect of any act or omission before the coming into operation of this Order, the London Borough of Hounslow (Osterley Station) (Parking Places) (No. 10) 2009² shall have effect as though the items numbered 153, 157, 158 and 161 in Schedule 7 to that Order were substituted with the item similarly numbered and set out in the Schedule to this Order, and that the item numbered 162A set out in the Schedule to this Order was added to Schedule 7 to that Order.

Dated this ***** day of ***** 20**

Jefferson Nwokeoma Assistant Director of Traffic, Transport & Parking

¹ 1984 c.27

² LBH 2009/25

SCHEDULE 1 Resident Permit Holders Mon - Fri 9.30am - 5.30pm Except Christmas Day, Good Friday or a Bank Holiday

1 No. of	2 Designated parking place	3 Special
parking place	Designated parking place	manner of
		standing
153.	Osterley Avenue, Isleworth, the north-west side, from a point 1.4 metres north-east of the north-eastern flank of wall of No.13 Osterley Avenue north-eastwards for a distance of 8.5 metres.	-
157.	Osterley Avenue, Isleworth, the north-west side, from a point 2.5 metres north-east of the south-western flank wall of No. 35 Osterley Avenue north-eastwards for a distance of 9.4 metres.	-
158.	Osterley Avenue, Isleworth, the south-east side, from a point 5.0 metres north-east from the party wall of No's 32 & 34 Osterley Avenue south-westwards for a distance of 9.5 metres.	-
161.	Osterley Avenue, Isleworth, the south-east side, from a point 2.8 metres south-west of the north-eastern flank of wall of No.22 Osterley Avenue south-westwards for a distance of 10.0 metres.	-
162A.	Osterley Avenue, Isleworth, the south-east side, from a point 1.6 metres north-east of the south-western flank of wall of No.16 Osterley Avenue north-eastwards for a distance of 4.5 metres.	-



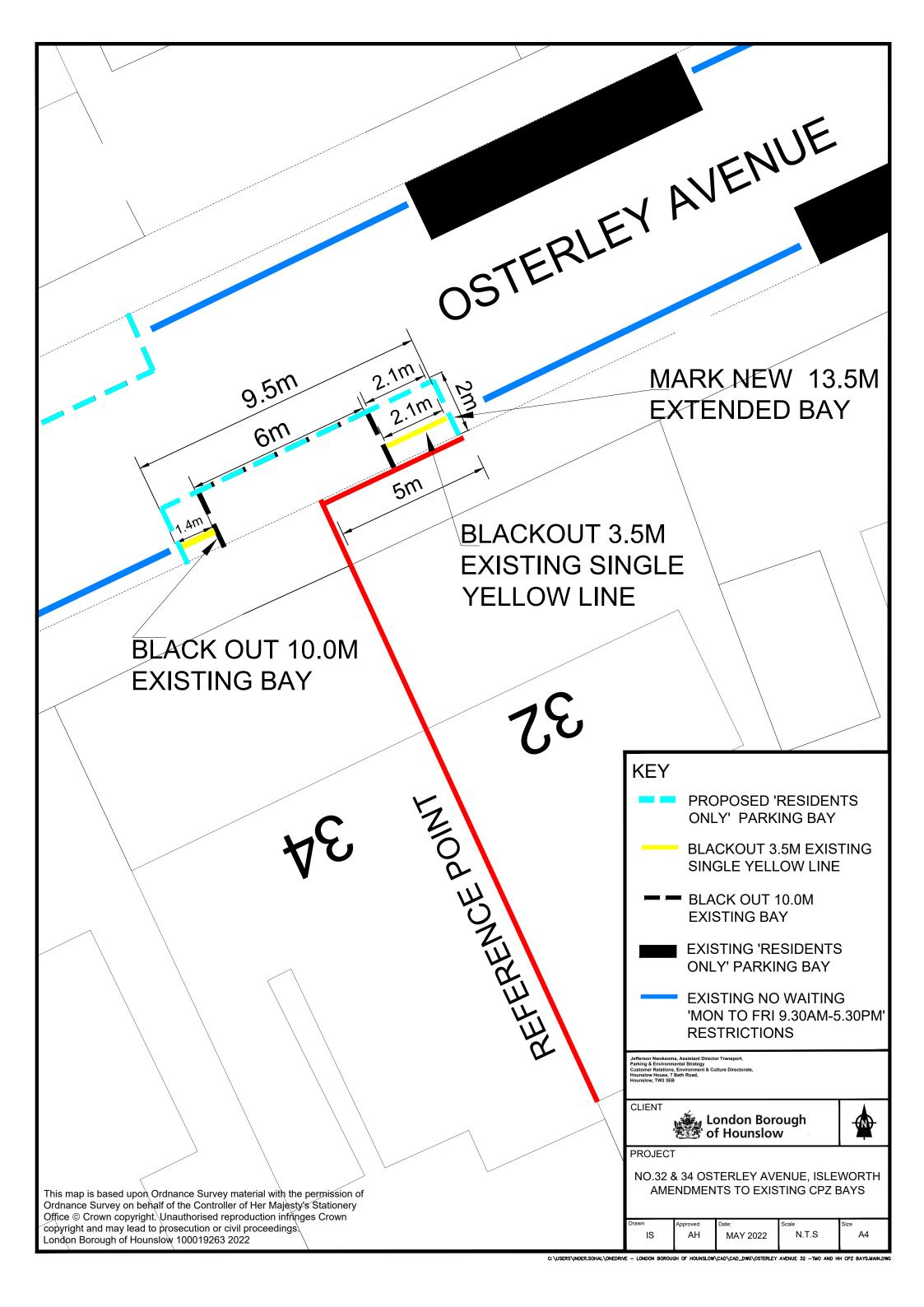
STATEMENT OF REASONS

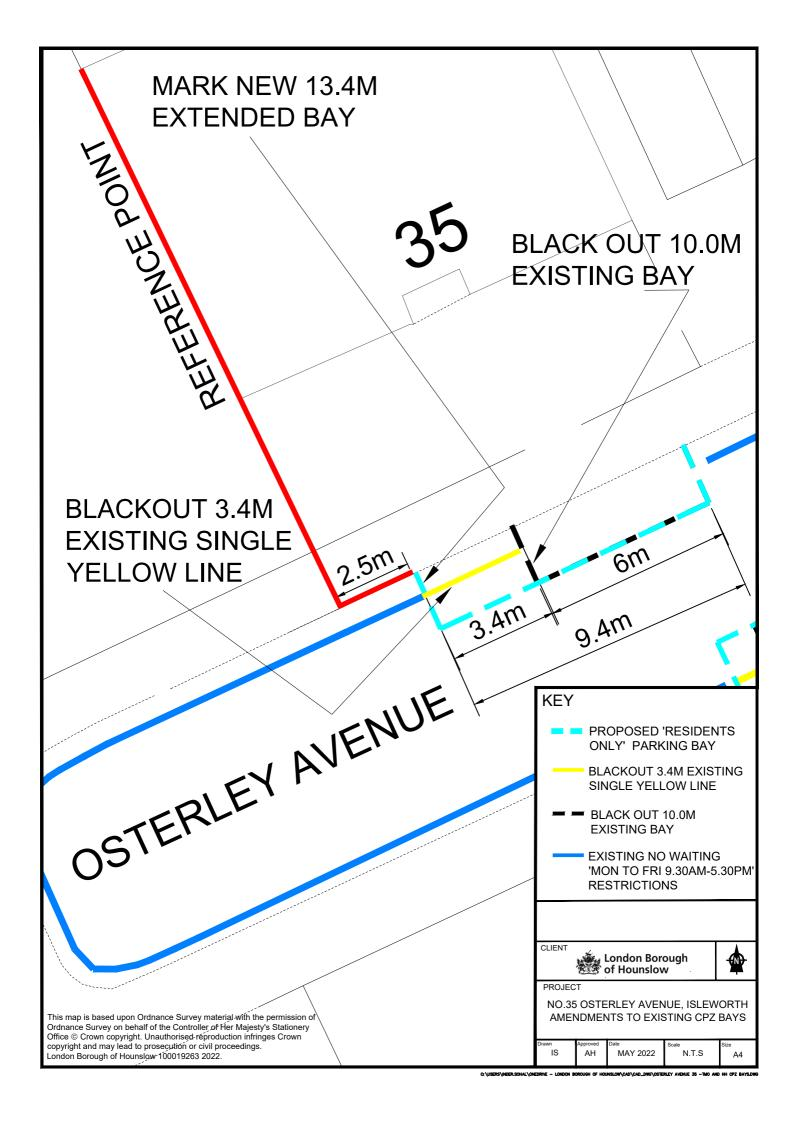
Proposed amendment to Osterley Station Controlled Parking Zone.

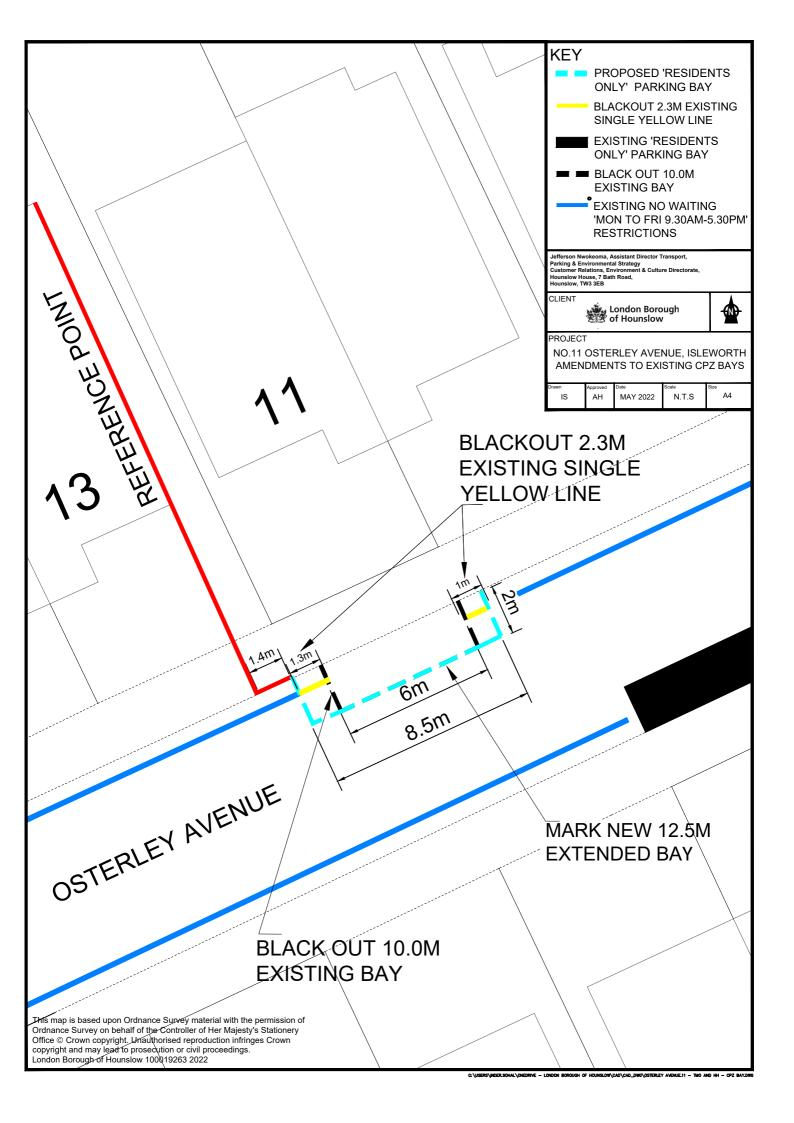
Following the rationalisation of the disabled bay, parking bays and Waiting & Loading restrictions. The council is proposing to amend extend parking bays and introduce a new parking bay in Osterley Avenue, with the current operational times from Monday-Friday, 9.30am-5.30pm.

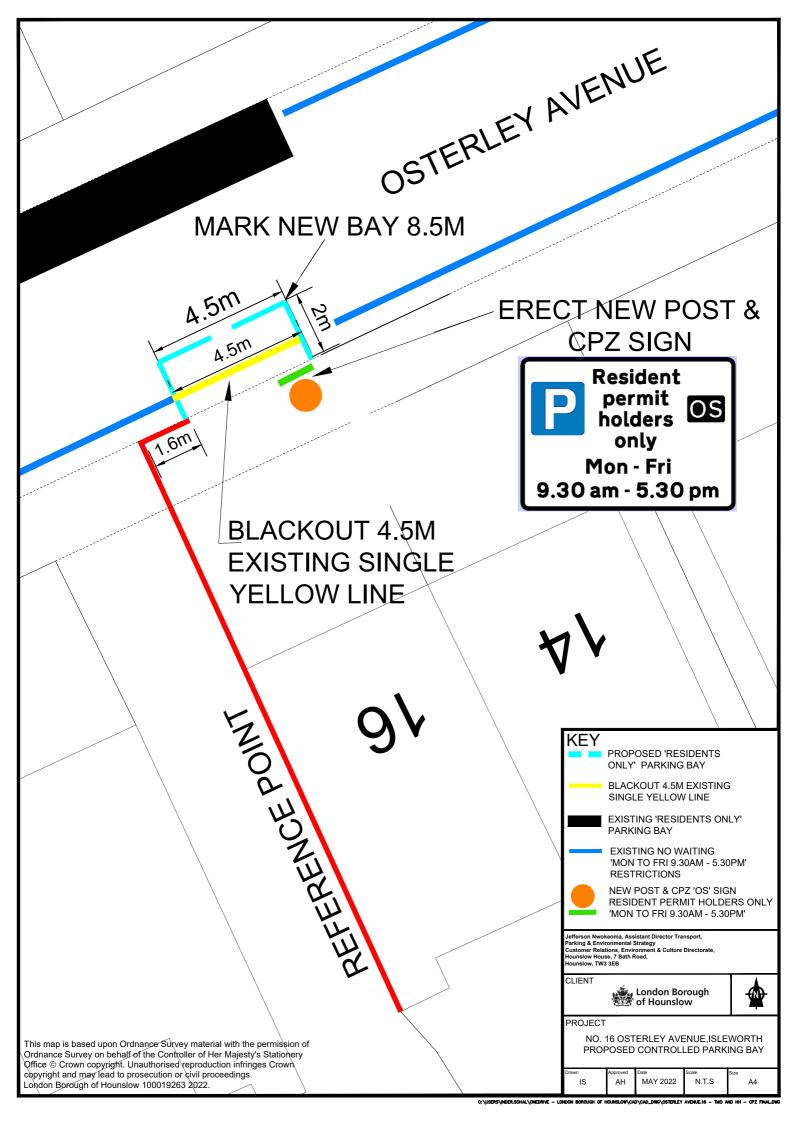
The proposed changes are anticipated to increase the level of parking spaces within Osterley Avenue for residents and visitors.

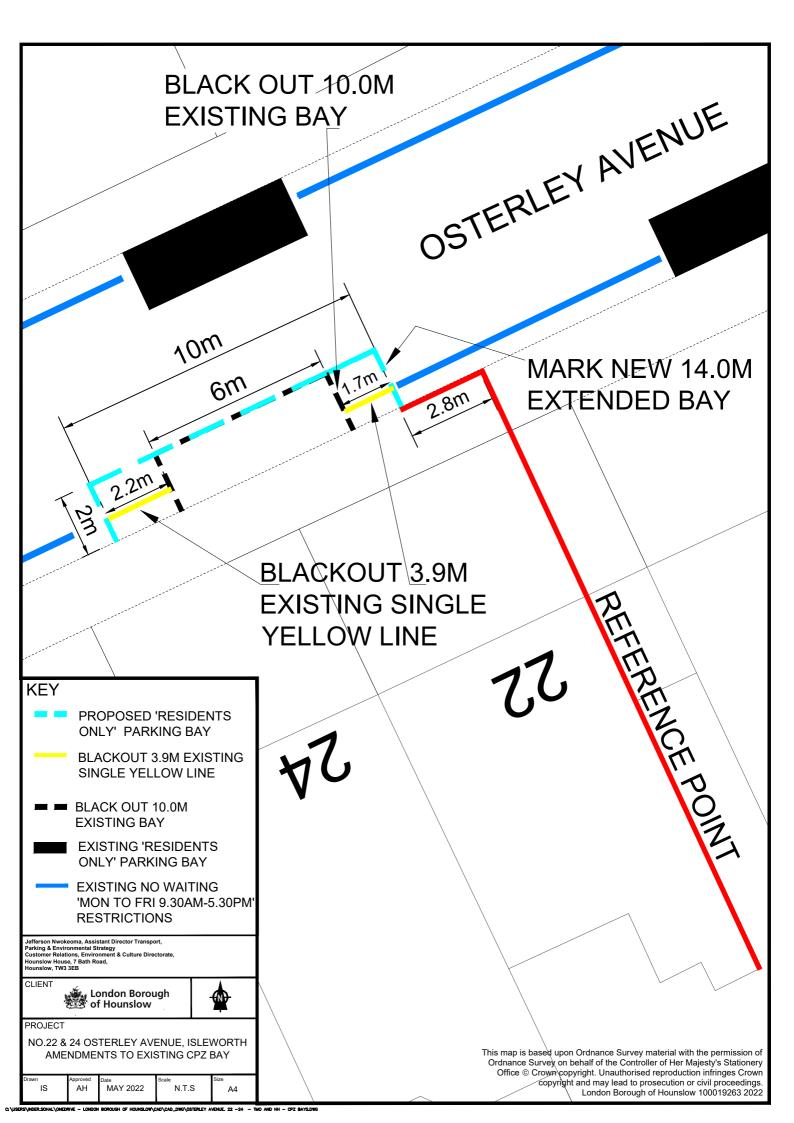
Any objections received will be reported to Assistant Director of Traffic, Transport & Parking in consultation with Local Ward Councillors, who will determine whether the proposed changes should be introduced or otherwise.











ndon Borough Hounslow

ific Management Order

2008 No.24

London Borough of Hounslow (Waiting and Loading Restriction) (Civil Enforcement Area) der 2008

Made on 4 August 2008

PART I

Coming into operation on 11 August 2008

ARRANGEMENT OF ARTICLES

77107			A	Article
Commencement and citation	1808		. 1	
Revocation	WW		. 2	2
Interpretation	***		. 3	3
Application of Order	**		. 4	4
PART II RESTRICTIONS			2	Article
Restrictions applicable to streets specified in Schedule 1, Schedule 2 or Schedule 6				5
Restrictions applicable to restricted streets Specified in Schedule 4, 4A and 4B .	¥134		(6
Restrictions applicable to streets specified in Schedule 5				7
PART III CONTRAVENTION OF WAITING RESTRIC	CTIONS			
	¥		2	Article
Restriction on vehicles	••	••		8
Contravention of waiting restrictions				9
Manner of payment of penalty charge				10
Removal of vehicle from waiting restrictions	* *			11

PART IV EXCEPTIONS AND EXEMPTIONS FROM RESTRICTIONS Article Persons boarding or alighting from vehicles 12 Excepted vehicles 13 Furniture removals and other exceptional loading or unloading 14 Miscellaneous exemptions 15 PART V ADDITIONAL PROVISIONS Article Duty to move on 16 Restrictions on methods of loading or unloading vehicles 17 Restriction on street trading ... 18 Restriction on advertising 19 Power to suspend the use of a motor cycle parking area 20 **SCHEDULES** Page 1. Restricted streets referred to in Article 5(1) ... 11 2. Streets referred to in Article 5(2)(a) 227 3. Prescribed/restricted hours 261 4. Restricted streets referred to in Article 6 265 5. Restricted streets referred to in Article 7 where stopping is restricted. 268 6. Streets referred to in Articles 5(2)(b)(i) and 12 270 7. Side streets (adjoining restricted streets specified in Schedule 1) excepted

The London Borough of Hounslow, after consulting the Commissioner of Police of the Metropolis, in exercise of powers conferred by sections 6 and 124 of and Part IV of Schedule 9 to the Road Traffic Regulation Act 1984^a, as amended by section 8 and Schedule 5 of the Local Government Act 1985^b, the Road Traffic Act 1991^c and Part 6 of the Traffic Management Act 2004^d and of all other powers thereunto enabling hereby make the following Order:

271

278

from the definition of restricted street

Motor cycle parking areas

8.

^a 1984 c.27

^b 1985 c.51

c 1991 c.40

d 2004 c.18

PART I

Commencement and citation

 This Order shall come into operation on 11 August 2008 and may be cited as the London Borough of Hounslow (Waiting and Loading Restriction) (Civil Enforcement Area) Order 2008.

Revocation

2. Without prejudice to the validity of anything done or to any liability incurred in respect of any act or omission before the coming into operation of this Order, the Hounslow (Waiting and Loading Restriction) Order 1977^a is hereby revoked.

Interpretation

- 3. (1) In this Order, except where the context otherwise requires:
 - "bus" has the same meaning as in Regulation 22 of the Traffic Signs Regulations and General Directions 2002^b;
 - "civil enforcement officer" means a person appointed by or on behalf of the Council to enforce the restrictions imposed by this Order;
 - "Council" means the Council of the London Borough of Hounslow;
 - "enactment" means any enactment, whether public general or local, and includes any order, byelaw, rule, regulation, scheme or other instrument having effect by virtue of an enactment;
 - "goods" means goods of any kind whether animate or inanimate and includes postal packets of any description; and "delivering" and "collecting", in relation to any goods, include checking the goods for the purpose of their delivery or collection;
 - "goods vehicle" has the same meaning as in the Traffic Signs Regulations and General Directions 2002;
 - "motor cycle parking area" means that part of a restricted street specified in Schedule 8;
 - "parking contravention" has the meaning assigned to it in Part 1 of Schedule 7 of the Traffic Management Act 2004;
 - "penalty charge and reduced penalty charge" means the charge set by the Council under the provisions of the Road Traffic Act 1991 or Part 6 of the Traffic Management Act 2004 and following approval of the Secretary of State or the Mayor of London, which is to be paid to the Council, which in the case of a penalty charge is to be paid within 28 days beginning on the date of the Notice, or in the case of a reduced penalty charge is to be paid following the issue of a penalty charge notice within 14 or 21 days of the issue or service of that notice;
 - "prescribed hours", in relation to a restricted street, means the time specified in column 2 of Schedule 3 in relation to the letter set out in column 1 of the Schedule and which letter is the letter set out in column 3 of Schedule 1 or 4 in relation to that street;
 - "provision of a universal postal service" and "universal service provider" have the same meanings as in Section 126 of the Postal Services Act 2000°;
 - "restricted hours", in relation to any street specified in Schedule 2 means the time specified in column 2 of Schedule 3 and which number set out in column 3 of Schedule 2 in relation to that street;

^a GLC1977/642 – including all amendments up to 2008/15

^b SI.2002/3113 (as amended)

c 2000 c.26

"restricted street" means any street within the London Borough of Hounslow specified in Schedule 1 or 4 (hereinafter referred to as a "scheduled street") and includes, except where the context otherwise requires, so much of every other street within that London Borough which is not a scheduled street or a street specified in Schedule 5 and which joins any scheduled street specified in Schedule 1 as lies between the kerb-line of the schedule street and a point 18.29 metres distant there from, and any reference in this Order to any restricted street specified in Schedule 1 shall be construed accordingly:

Provided that the expression "restricted street" shall not for the purpose of this Order include:

- (a) any area on a highway or any place within the London Borough of Hounslow for the time being designated or described as a parking place by any Order made or having effect as if made or having effect as if made under section 6, section 32 (as extended by section 63 thereof) or section 45 of the Road Traffic Regulation Act 1984; or
- (b) in its application to a street specified in column 1 of Schedule 7, that the length of street which extends 18.29 metres measured in the direction specified in column 2 of that Schedule from the kerb-line of the scheduled street specified in column 3 of that Schedule,

and in this definition the expression "kerb-line" in relation to a scheduled street shall mean that imaginary line which is the projection of the lines formed by the edge of the main carriageway of the scheduled street adjacent to its junction with the side in question of any other street";

"Scheduled" means a Schedule to this Order;

"telecommunications system" has the same meaning as in the Telecommunications Act 1984^a.

- (2) For the purpose of this order a vehicle shall be deemed to wait:
 - (a) in a restricted street if any point in that street is below the vehicle or its load (if any) and the vehicle is stationary; or
 - (b) for more than a specified period in the same place in a restricted street if any one point in that street is below the vehicle or its load (if any) throughout a period exceeding the specified period whether or not that vehicle is moved during that period.
- (3) Any reference in this Order to any enactment shall be construed as a reference to that enactment as amended, applied, consolidated, re-enacted by or as having effect by virtue of any subsequent enactment.
- (4) Any reference in this Order to a length of street shall, unless otherwise specified, be construed as a reference to the whole width of that length of street.
- (5) The Interpretation Act 1978^b shall apply for the interpretation of this Order as it applies for the interpretation of an Act of Parliament
- (6) The restrictions, prohibitions and requirements imposed by this Order are in addition to and not in derogation of any restrictions, prohibitions or requirement imposed by any other enactment and any exception for exemption from the provisions of this Order is without prejudice to the provisions of any other enactment.

[&]quot;street" includes any part of the street;

^a 1984 c.12(b)

^b 1978 c.30

(7) For the purposes of this Order a vehicle shall be regarded as displaying a disabled persons' badge and parking disc in the relevant position when it is so regarded for purposes of Regulation 3(1) of the Local Authorities' Traffic Orders (Exemption for Disabled Persons) (England and Wales) Regulations 2000^a and "relevant position" has the same meaning as in Regulation 4 of those Regulations.

Application of Order

4. The restrictions imposed by Part II of this Order are subject to the exceptions and exemptions set out in Part III of this Order, and any such exceptions or exemptions are subject to the provisions of Part IV of this Order.

PART II

RESTRICTIONS

Restrictions applicable to streets specified in Schedule 1, Schedule 2 or Schedule 6

- 5. (1) No person shall cause or permit any vehicle to wait during the prescribed hours in any restricted street specified in Schedule 1 except, subject to the provisions of the next paragraph, for so long as may be necessary for the purpose of delivering or collecting goods or loading or unloading the vehicle at premises adjacent to the street.
 - (2) No person shall cause or permit any vehicle to wait for the purpose of delivering or collecting goods or loading or unloading the vehicle
 - (a) in any of the streets specified in Schedule 2 (which consist of restricted streets or parts thereof specified in Schedule 1) during the restricted hours, or
 - (b) without prejudice to the provisions of the last fore-going sub-paragraph
 - (i) for a period of more than forty minutes in the same place during the prescribed hours in any part of the street in the London Borough of Hounslow specified in Schedule 6 which is a restricted street; or
 - (ii) for a period of more than forty minutes in the same place during the prescribed hours in any other restricted streets specified in Schedule 1.

Restrictions applicable to restricted streets specified in Schedules 4, 4A and 4B

- 6. (1) No person shall cause or permit any vehicle to wait during the prescribed hours in any restricted street specified in Schedule 4 -
 - (a) for a longer period than 20 minutes or,
 - (b) if a period of less than 20 minutes has elapsed since the termination during the prescribed hours of the last period of waiting (if any) of the vehicle in that street;
 - (2) No person shall cause or permit any vehicle to wait during the prescribed hours in any restricted street specified in Schedule 4A -
 - (a) for a longer period than 30 minutes or,
 - (b) if a period of less than 1 hour has elapsed since the termination during the prescribed hours of the last period of waiting (if any) of the vehicle in that street;
 - (3) No person shall cause or permit any vehicle to wait during the prescribed hours in any restricted street specified in Schedule 4B -

a SI.2000/683

- (a) for a longer period than 1 hour or,
- (b) if a period of less than an 1 hour has elapsed since the termination during the prescribed hours of the last period of waiting (if any) of the vehicle in that street;

Provided that

- (i) for the purposes of sub-paragraphs 1(b), 2(b) or 3(b) of this Article no account shall be taken of any period during which a vehicle is waiting in that street for any purpose specified in Part IV of this Order;
- (ii) nothing in sub-paragraphs 1(b), 2(b) or 3(b) of this Article shall apply in respect of a disabled person's vehicle which displays in the relevant position a disabled person's badge issued by any local authority.

Restrictions applicable to streets specified in Schedule 5

7. No person shall cause or permit any vehicle to stop or remain at rest in any street specified in Schedule 5

PART III

CONTRAVENTION OF WAITING RESTRICTIONS

Restriction on vehicles

8. Without prejudice to the validity of anything done or to any liability incurred in respect of any act or omission before the coming into operation of this Order, no person shall cause or permit any motor vehicle to wait in any prescribed or restricted street during the prescribed hours.

Contravention of waiting restrictions

9. Except as provided in Article 13 of this Order, if a vehicle waits in any street referred to in the Schedules to this Order during the prescribed hours a parking contravention shall have occurred and a penalty charge shall be payable. A penalty charge notice may then be issued by a civil enforcement officer or served by the Council.

Manner of payment of the penalty charge

- 10. The penalty charge shall be paid to the Council by cash, cheque, postal order or other accepted means which shall be delivered or sent by post to the Finance Department of the Council at the address indicated on the penalty charge notice and in accordance with instructions on that notice, to arrive during the hours when such office is open, or to be paid by credit card or debit card by telephone or other means as the Council may from time to time allow -
 - (a) on the fourteenth day in the case of a reduced penalty charge where the notice was issued under Regulation 9 of the Civil Enforcement of Parking Contraventions (England) General Regulations 2007 beginning on the date the notice was served;
 - (b) on the twenty-first day in the case of a reduced penalty charge where the notice was issued under Regulation 10 of those Regulations beginning on the date the notice was served; or
 - (c) on the twenty-eighth day in the case of a penalty charge, beginning on the date the notice was served:-

Provided that, if the said fourteenth, twenty-first or twenty-eighth day falls upon a day on which the said payment office is closed, the period within which payment of the said charge

shall be payable to the Council shall be extended until the next day on which the office is open.

Removal of a vehicle from waiting restrictions

11. Where a civil enforcement officer is of the opinion that any of the provisions contained in Articles 8 or 9 of this Order have been contravened or not complied with they may, under the provisions of the Road Traffic Act 1991, the Traffic Management Act 2004 and the Removal and Disposal of Vehicles Regulations 1986, remove or cause to be removed the vehicle from the waiting restriction and, where it is so removed, shall provide for its safe custody of the vehicle.

PART IV

EXCEPTIONS AND EXEMPTIONS FROM RESTRICTIONS

Persons boarding or alighting from vehicles

12. Nothing in Article 5 or 6 of this Order shall render it unlawful to cause or permit a vehicle to wait in any restricted street for so long as may be necessary for the purpose of enabling any person to board or alight from the vehicle or to load thereon or unload therefrom his personal luggage:

Excepted Vehicles

- 13. The restrictions imposed by Part II of this Order shall not apply in relation to the following vehicles, that is to say
 - (a) public service vehicles operated by Transport for London whilst waiting at an authorised stopping place or at a terminal or turning point;
 - (b) vehicles when used for fire brigade, ambulance or police purposes;
 - (c) vehicles when used in the service of a local authority in pursuance of statutory powers or duties provided that in all the circumstances it is reasonably necessary in the exercise of such powers or the performance of such duties for the vehicle to wait in the place in which it is waiting;
 - (d) hackney carriages whilst waiting upon any duly authorised cab rank;
 - (e) vehicles whilst waiting in any restricted street for so long as may be necessary in connection with the taking in of petrol, oil, water or air, if such taking in cannot be effected unless the vehicle waits in that place where it is waiting.
 - (f) a motor cycle propelled by mechanical power, not being an invalid carriage, with less than four wheels and the weight of which does not exceed 410 kilograms whilst waiting wholly within the limits of a motor cycle parking area.

Furniture removals and other exceptional loading or unloading

- (1) Nothing in Article 5 or 6 of this Order shall apply so as to restrict the loading or unloading of any vehicle while the vehicle is in actual use in any restricted street in connection with the removal of furniture to or from one office, dwelling-house or depository adjacent to that restricted street from or to another office, dwelling-house or depository:
 - Provided that this paragraph shall not apply to a vehicle waiting in any restricted street to which the provisions of Article 5(2)(a) or 6 of this Order apply unless notice is given twenty-four hours in advance to the London Borough of Hounslow, their consent is obtained, and such reasonable conditions as they may impose are complied with.
 - (2) Without prejudice to the provisions of the last foregoing paragraph, nothing in Article 5 or 6 of this Order shall apply so as to restrict the loading or unloading of any vehicle

while the vehicle is in actual use in any restricted street in connection with the collection or delivery of goods from or to premises in or adjacent to that street if those goods cannot reasonably be loaded or unloaded outside the prescribed hours or within the time (if any) allowed in relation to that street, as the case may be, if notice is given twenty-four hours in advance to the London Borough of Hounslow, their consent is obtained, and such reasonable conditions as the may impose are complied with.

Miscellaneous exemptions

- 15 (1) Nothing in Part II of this Order shall render it unlawful to cause or permit a vehicle to wait in any restricted street or remain at rest in any street specified in Schedule 5
 - (a) while postal packets addressed to premises adjacent to any such street in which a vehicle bearing a livery which is used by a universal service provider and which is waiting for as long as may be necessary for the purpose of the provision of a universal postal service;
 - (b) while the vehicle is being used in connection with any building operation, demolition or excavation in or adjacent to any such street, the removal of any obstruction to traffic in any street, the maintenance, improvement, reconstruction, cleansing or lighting of any street, the laying, erection, alteration or repair in or adjacent to any street of any sewer or of any main, pipe or apparatus for the supply of gas, water or electricity, or of any telegraphic line, or the placing, maintenance or removal of any traffic sign, if the vehicle cannot conveniently and lawfully be used for that purpose in any street not being a street specified in Schedule 5 or a restricted street or outside the prescribed hours;
 - (c) while any gate or other barrier at the entrance to premises, to which the vehicle requires access or from which it has emerged is being opened or closed, if it is not reasonably practicable for the vehicle to wait in any other place while such gate or barrier is being opened or closed.
 - (2) Nothing in Part II of this Order shall apply to anything done with the permission or at the direction of a police constable in uniform or where the person in control of the vehicle is required by law to stop, or wait or remain at rest, or is obliged to do so in order to avoid an accident.
 - (3) Nothing in Article 5 or 6 of this Order shall render it unlawful for a person who is licensed by the Council of the London Borough of Hounslow to sell goods from a stationary vehicle on a pitch in any restricted street to cause or permit a vehicle to wait on that pitch for that purpose.
 - (4) Nothing in Article 7 of this Order shall render it unlawful to cause or permit a vehicle to stop in any street specified in Schedule 5 if that vehicle thereupon remains at rest for any reason specified in paragraph (1) of this Article.

PART V

ADDITIONAL PROVISIONS

Duty to move on

16. Notwithstanding any exception or exemption contained in this Order, the person in control of a vehicle waiting during the prescribed hours in any restricted street or in any street specified in Schedule 5 shall move the vehicle on the instructions of a police constable in uniform whenever such moving may be reasonably necessary for the purpose of preventing or removing obstructions.

Restriction on methods of loading or unloading vehicles

- 17 (1) No person shall cause any goods to be loaded on to or unloaded from any vehicle in any street in the London Borough of Hounslow otherwise than in accordance with the following conditions, that is to say-
 - (d) no such goods shall be deposited on any carriageway or footway except on the carriageway immediately at the rear of the vehicle and no goods shall remain on any carriageway before the arrival of or after the departure of the vehicle;
 - (b) no part of any rope, chain, wire, apparatus or machinery used in connection with such loading or unloading and no load suspended therefrom, shall be less than 4.88 metres above a carriageway, except when over any vehicle being loaded or unloaded, or less than 2.74 metres above the footway;
 - (c) no such goods shall be passed from hand to hand across any part of any carriageway or footway;

Provided that nothing in this Article shall apply in relation to -

- (i) any vehicle specified in sub-paragraph (b) or sub-paragraph (c) of Article 13 of this Order or any vehicle while it is being used as mentioned in paragraph (1)(c) or Article 15 of this Order; or
- (ii) anything done with the permission or at the direction of a police constable in uniform.
- (2) Nothing in sub-paragraph (b) of paragraph (1) of this Article shall apply to any pipe, apparatus or machinery being used in connection with loading or unloading of any petrol, water, oil or liquid fuel on to or from any vehicle in any street or from any premises adjacent to any street, provided that all necessary means are taken to give adequate warning of any possible obstruction.

Restriction on street trading

- 18. No person shall, on any day other than on Sunday, sell, offer or expose for sale goods from a vehicle which is in any restricted street unless
 - (a) that person is licensed by the Council of the London Borough of Hounslow to sell goods from a stationary vehicle on a pitch in that street and sells goods from that pitch; or
 - (b) the goods are immediately delivered at or taken into premises adjacent to the vehicle from which the sale is affected.

Restriction on advertising

19. No person shall in any restricted street or in any street specified in Schedule 5, either wholly or mainly for the purposes of advertisement, ride, drive, conduct, use or employ or cause to be ridden, driven, conducted, used or employed any animal or vehicle of any kind, or wear or cause to be worn any fancy dress or other costume.

Power to suspend the use of a motor cycle parking area

- 20. (1) Notwithstanding any other provision of this Order, the council of the London Borough of Hounslow or the Commissioner of Police of the Metropolis, on the occasion of any public procession or for other good and sufficient reason, or a civil enforcement officer or a police constable or traffic warden in uniform, in case of an emergency, may suspend the use of any motor cycle parking area or any part thereof during such period as may be reasonably necessary;
 - (2) the Council of the London Borough of Hounslow or the Commissioner of Police of the Metropolis, or a civil enforcement officer or a police officer or traffic warden in

uniform suspending the use of a motor cycle parking area or any part thereof in accordance with the provisions of paragraph (1) of this Article, shall thereupon place or cause to be placed in or adjacent to that motor cycle parking area or that part thereof, as the case may be, the use of which is suspended, a traffic sign indicating that the waiting of vehicles is prohibited;

(3) no person shall cause or permit a vehicle to wait in a motor cycle parking area or any part thereof during such period that there is in or adjacent to that motor cycle parking area or that part thereof, as the case may be, a traffic sign placed in pursuance of paragraph (2) of this Article:

Provided that nothing in this paragraph shall apply to anything done with the permission of the Council of the London Borough of Hounslow or the Commissioner of Police of the Metropolis or a civil enforcement officer or a police constable or traffic warden in uniform or in relation to any vehicle being used for fire brigade, ambulance or police purposes or to any vehicle which is waiting for any reason specified in Article 15(2)

Dated this fourth day of August 2008.

// Director of Environment

(The officer appointed for this purpose)



AMENDMENT DATE:
AMENDED BY
TMO NO.

29/10/18

Traffic Management Order

2009 No.25

The London Borough of Hounslow (Osterley Station) (Parking Places) (No.10) Order 2009

Made on 15 June 2009 Coming into operation on 22 June 2009

Restriction on the removal of permits, tickets and notices indications by ticket machine and tickets as evidence indications by ticket machine and tickets as evidence indications and evidence by the telephone payment parking system. No tickets to be displayed other than those obtained on payment of the parking charge interval before a vehicle may again be left in a parking place. Restriction on the use of a parking place. Restriction on waiting by a vehicle in a parking place. Manner of waiting in a parking place. Manner of waiting in a parking place. Section 2 - Permits. Application for and issue of residents' permits for the use of parking places. Refund of charge paid in respect of residents' permit.	15 16 16 17 18 19 20 21 21 22 23 23 24 25 27 28
tickets to be displayed other than those obtained on payment of the king charge	19
nterval before a vehicle may again be left in a parking place	20
Power to suspend the use of a parking place Restriction on the use of a parking place	21 22
Restriction on waiting by a vehicle in a parking place	23
Manner of waiting in a parking place	24
nstallation of ticket parking meters, placing of traffic signs, etc	25
ion for and issue of residents'	26
Refund of charge paid in respect of residents' permit	27
Application for and issue of business permits for the use of parking places	28
Refund of charge in respect of business permits	29
Surrender, withdrawal and validity of permits	30
Application for and issue of duplicate permits	3
⁻ orm of permits	32
Section 3 - Residents' Visitor Parking Cards	
Application for and issue of residents' visitor parking cards for the use of parking places	ယ္သ
Refund of charge paid in respect of a residents' visitor parking card	34
Surrender, withdrawal and validity of residents' visitor parking card	35
Application for the issue of replacement residents' visitor parking cards	36
orm of residents' visitor parking cards	37

SCHEDULES

- Schedule 1 Pay & Display parking places
- Schedule 2 Pay & Display and Business Permit parking places
- Schedule 3 places Pay & Display, Resident Permit and Residents' Visitor Parking Card parking
- Schedule 4 -Pay & Display, Business Permit, Resident Permit and Residents' Visitor Parking Card parking places parking places
- Schedule 5 **Business Permit parking places**
- Schedule 6 - Business Permit, Resident Permit and Residents' Visitor Parking Card parking places
- Schedule 7 Resident Permit and Residents' Visitor Parking Card parking places
- Schedule 8 Resident Permit parking places
- Schedule 9 Streets or parts of streets for the purpose of the definition of business user
- Schedule 10 Streets or parts of streets for the purpose of the definition of resident
- Schedule 11 On-Street Pay & Display parking charges
- Schedule 12 Business Permit charges
- Schedule 13 Resident Permit charges

and Part III and Part IV of Schedule 9 to the Road Traffic Regulation Act 1984^a and the Traffic Management 2004^b and of all other enabling powers hereby ma of the Metropolis, in exercise of the powers conferred by sections 45, 46, 49 and 51 and 124 of Order: The Council of the London Borough of Hounslow, having consulted the Commissioner of Police and of all other enabling powers hereby make the following as amended

Page 3 of 60

Б В 1984 c.27 2004 c.18

PART I - PRELIMINARY

-Citation and Commencement

 Ξ 22 June 2009. (Parking Places) (No.10) Order 2009 and shall come into operation for all purposes on This Order may be cited as The London Borough of Hounslow (Osterley Station)

5 Revocation

- \exists are hereby revoked: any act or omission before the coming into operation of this Order the following Orders Without prejudice to the validity of anything done or to any liability incurred in respect of
- <u>a</u>
- ਭ The London Borough of Hounslow (Parking Places) (No. 1) Order 2003

 The London Borough of Hounslow (Parking Places) (2003, No. 1) (Amendment 1) Order 2005
- <u>ල</u> No. 1) Order 2007 The London Borough of Hounslow (Parking Places) (2003. No. 1) (Amendment

ယ Interpretation

 \exists have the meanings hereby respectively assigned to them: In this Order, except where the context otherwise requires, the following expressions

"business permit" means a business permit issued under the provisions of Article 27;

non-residential purposes; in any street or part of street described in Schedule 9 and who uses such premises for "business user" means a person who occupies premises the postal address of which is

civil enforcement officer" has the same meaning as in the Traffic Management Act 2004;

"Council" means the Council of the London Borough of Hounslow;

Disabled Persons (Badges for Motor Vehicles) (England) Regulations 2000^a, "disabled person" and "disabled person's badge" have the same meanings as in the

"disabled person's vehicle" has the same meaning as in the Local Authorities' Traffic Orders (Exemptions for Disabled Persons) (England and Wales) Regulations 2000 b

vehicle at the time it was left in the parking place; "driver" in relation to a vehicle waiting in a parking place means the person driving the

order, byelaw, rule, regulation, scheme or other instrument having effect by virtue of an "enactment" means any enactment, whether public, general or local, and includes any

includes checking the goods for the purpose of their delivery or collection; packets of any description; and "delivering" and "collecting" in relation to any goods "goods" means goods of any kind whether animate or inanimate and includes postal

carriage of goods or burden of any description and not drawing a trailer; "goods carrying vehicle" means a motor vehicle constructed or adapted for use for the

SI.2000/882 SI.2000/683

Q D

officer, which is programmed to interface with the telephone payment parking systems; "hand-held device" means a wireless hand-held computer used by a civil enforcement

and who is a resident for the purposes of this Order; may not be related) living or staying at the same address with common housekeeping "householder" means either one person living alone or a group of people (who may or

where the telephone payment parking system is operational; "location identification number" means the unique number assigned to the parking place

"motor cycle and invalid carriage" have the same meaning respectively as of the Road Traffic Regulation Act 1984; in Section 136

(England) General Regulations 2007^a, owner", has the same meaning as in the Civil Enforcement of Parking Contraventions"

"parking contravention" has the meaning as assigned to it in Part 1 of Schedule 7 of the Traffic Management Act 2004;

"parking place" means any area on a highway designated as such by this Order;

"parking space" means a space in a parking place referred to in Schedules 1, 2, 3, 6, 7 and 8 which is provided for the leaving of vehicles; 4, 5,

constructed or adapted solely for the carriage of not more than eight passengers (exclusive of the driver) and their effects and not drawing a trailer; "passenger vehicle" means a motor vehicle (other than a motor cycle or invalid carriage)

Contraventions (England) General Regulations 2007 "penalty charge" has the same meaning as in the Civil Enforcement of Parking

the provisions of Part 6 of the Traffic Management 2004 and with the approval of the charge, following the issue of the penalty charge notice; beginning on the date of the Notice, or in 14 days in the case of a reduced penalty "penalty charge and reduced penalty charge" means a charge set by the Council under Secretary of State for Transport which is to be paid to the Council within 28 days

"penalty charge notice" has the same meaning as in the Civil Enforcement of Parking Contraventions (England) General Regulations 2007;

"permitted hours", in relation to a parking place, means the period specified at the beginning of the Schedule relating to that parking place;

of Article 25 or Article 27 of this Order; "protective cover" means the protective cover issued by the Council under the provisions

"resident" means a person whose usual place of abode is at the premises the postal address of which is in any street or part of a street described in Schedule 10;

"residents' permit" means a residents' permit issued under the provisions of Article 25;

Page 5 of 60

^a SI.2007/3483

under the provisions of Article 25; "residents' permit holder" means a person to whom a residents' permit has been issued

provisions of Article 32; "residents' visitor parking card" means a residents' visitor parking card issued under the

operate, administer and maintain the payment of parking charges using the telephone payment parking system; "service provider" means the company authorised and appointed by the Council to

addition to the parking charge in accordance with the provisions of Article 8) for vehicles "service charge" means any charge which may be payable to the service provider (in using the telephone payment parking system;

"Schedule" means a Schedule to this Order;

"telecommunications system" has the same meaning as in the Telecommunications Act

accordance with instructions indicated on signs located at each parking place where the system is operational; payment of parking charges using telephone communication with the service provider in "telephone payment parking system" means a system to facilitate and monitor the

"ticket" means a ticket issued by a ticket machine relating to a parking place

referred to in Article 8 of this Order and the period in respect of which the charge has designed to indicate the time and to issue tickets indicating the payment of the charge the Road Traffic Regulation Act 1984 for the purposes of this Order being apparatus "ticket machine" means a type of parking meter as defined in regulation 46(2) (a) (i) of been paid;

used; "user", in relation to a vehicle, means the person by whom such a vehicle is kept and

entering the following indications by or on behalf of the driver: "valid residents' visitor parking card" means a residents' visitor parking card validated by

- (a) the registration mark of the vehicle;
- **b** the month and the date in the month;
- <u>ල</u> the time of arrival.
- (2) virtue of any subsequent amendment. enactment as amended, applied, consolidated, re-enacted by or as having effect by Any reference in this Order to any enactment shall be construed as a reference to that
- (<u>3</u> person's badge in the relevant position when it is so regarded for the purposes of For the purposes of this Order a vehicle shall be regarded as displaying a disabled (England and Wales) Regulations 2000° Regulation 3 of the Local Authorities' Traffic Orders (Exemptions for Disabled Persons)

Page 6 of 60

<u>Б</u> В ^a 1984 c.12 ^b SI 2000/683

PART II - DESIGNATION OF PARKING PLACES

4 Designation of parking places

- \exists designated as a parking places. The areas of highway as described in column 2 of Schedules 1, Ŋ ွယ 4 5, 6, 7 and 8 are
- 2 The limits of each parking place and the limits of each parking space within a parking place shall be indicated on the highway in accordance with the Traffic Signs Regulations and General Directions 2002^a

Ġ Number and situation of parking spaces

- Ξ The number of parking spaces in each parking place shall not be less than the number specified in relation to that parking place in column 3 of Schedules 1, 2, 3, 4, 5, 6, 7 and
- 2 by the Council The number and situation of parking spaces in each parking place shall be determined

6 Manner of standing in a parking place

- Ξ within the limits of any parking space or parking place Every vehicle left in a parking place shall stand so that every part of the vehicle is wholly
- 2 Every vehicle left in a parking place in relation to which special provisions as to the manner of standing of a vehicle in that parking place is specified in column 5 of Schedules 2, 3, 4, 5, 6, 7 and 8 shall stand so that as to be in accordance with those provisions

7. Vehicles for which parking places are designated

- Ξ as are passenger vehicles, goods carrying vehicles, motor cycles, or invalid carriages to the provisions of this Order for the leaving during the permitted hours of such vehicles Each parking place referred to in Schedules 1, 2, 3, 4, 5, 6, 7 and 8 may be used subject
- 2 referred to in Schedule 1 during the permitted hours shall either: Subject to the provisions of this Order, a person leaving a vehicle in a parking place
- (a) use the telephone payment parking system; or cause to be displayed a valid ticket.
- ਰ
- 3 referred to in Schedule 2 during the permitted hours shall either: Subject to the provisions of this Order, a person leaving a vehicle in a parking place
- (a) make payment through the telephone payment parking system; or
- 9 to be displayed a valid ticket; or
- <u>O</u> to be displayed a valid business permit
- 4 referred to in Schedule 3 during the permitted hours shall either Subject to the provisions of this Order, a person leaving a vehicle in a parking place
- (b) (a) make payment through the telephone payment parking system; or
- cause to be displayed a valid ticket; or
- cause to be displayed a valid residents' permit; or

Page 7 of 60

SI 2002/3113

- <u>a</u> cause to be displayed a valid residents' visitors parking card
- 5 referred to in Schedule 4 during the permitted hours shall either: Subject to the provisions of this Order, a person leaving a vehicle in a parking place
- make payment through the telephone payment parking system; or
- cause to be displayed a valid ticket; or
- O(D)cause to be displayed a valid business permit; or
- <u>a</u> cause to be displayed a valid residents'
- cause to be displayed a valid residents' permit; or cause to be displayed a valid residents' visitors parking card
- <u>6</u> business permit. referred to in Schedule 5 during the permitted hours shall cause to be displayed a valid Subject to the provisions of this Order, a person leaving a vehicle in a parking place
- \Box referred to in Schedule 6 during the permitted hours shall either: Subject to the provisions of this Order, a person leaving a vehicle in a parking place
- (a)
- 9 cause to be displayed a valid business permit; cause to be displayed a valid residents' permit permit; or
- <u>ල</u> cause to be displayed a valid residents' visitors parking card
- 8 Subject to the provisions of this Order, a person leaving a vehicle in a parking place referred to in Schedule 7 during the permitted hours shall either:
- (a) cause to be displayed a valid residents' permit; or
- cause to be displayed a valid residents' visitors parking card
- 9 residents' permit. referred to in Schedule 8 during the permitted hours shall cause to be displayed a valid Subject to the provisions of this Order, a person leaving a vehicle in a parking place

œ Display of permits and tickets

- Ξ At all times during which a vehicle is left in a parking place during the permitted hours and where required to do so by Article 6, the driver shall cause either a valid ticket, a displayed on the front or kerb side of the vehicle so that either: valid permit, or a valid residents' visitor parking card, issued for that vehicle, to be
- (a) charge has been paid are clearly visible from the front or kerb side of the vehicle; all the details on the side of the ticket which bears the indication that the parking
- **(b)** visible from the front or kerb side of the vehicle; or all of the particulars of the residents' permit referred to in Article 28(1) are clearly
- <u>ල</u> visible from the front or kerb side of the vehicle; or all of the particulars of the business permit referred to in Article 28(2) are clearly
- **a** all of the particulars of the visitor parking card referred to in Article 34(1) are clearly visible from the front or kerb side of the vehicle and have been duly completed.

9 Charge for use of parking places

- \exists A charge shall be paid for the leaving of a vehicle in a parking place described in Schedule 1 during the permitted hours, such charge being as specified in Schedule
- \odot A charge shall be paid for the leaving of a vehicle in a parking place described in Schedules 2, 3 and 4 during the permitted hours, such charge being either:

- (a) as specified in Schedule 11; or
- **b** business permit fee as specified in Schedule 12; or
- 0 a residents' permit fee as specified in Schedule 13; or
- <u>a</u> a residents' visitors parking card fee as specified in Schedule 14
- <u>(</u> Schedules 5, 6 7 and 8 during the permitted hours, such charge being either: A charge shall be paid for the leaving of a vehicle in a parking place described in
- (a) a business permit fee as specified in Schedule 12; or
- **b** a residents' permit fee as specified in Schedule 13; or
- <u>ල</u> a residents' visitors parking card fee as specified in Schedule 14
- 4 specified in Schedule 11 plus the payment of an additional twenty (20) pence For users of the telephone payment system the parking charge will be the same convenience fee.
- (5) No period for a vehicle left in a parking place referred to in Schedule 1, 2, 3 and 4 shall exceed the allocated time as stated in the permitted hours.

Payment of parking charge at parking places with ticket machines

- 3 such steps as may be necessary to cause the ticket machine to issue a ticket (such as be used as a means of collecting the parking charge imposed by this Order, and take obtain a valid ticket by inserting the appropriate coins into the ticket machine, which shall press a button to confirm that they have paid the charge for the period they wish to park). A person leaving a vehicle in a parking place referred to in Schedules 1, 2, 3 and 4, can
- \odot service provider in accordance with instructions indicated on signs located at the parking this Order, for the period they wish to park by making telephone communication with the can use the telephone payment parking system to pay the parking charge, imposed by A person leaving a vehicle in a parking place referred to in Schedules 1, 2, 3 and 4,
- ω parking charge In the case of only one of the methods of payment, as mentioned in paragraphs (1) and (2) of this Article, being available, that method shall be used for the payment of the

11. Exemption from charges

 Ξ parking place if the use of that part has not been suspended. displaying in the relevant position a disabled person's badge may be left in any part of a Notwithstanding the foregoing provisions of this Order any disabled person's vehicle

12. Contravention

- Ξ parking contravention within Part 1 of Schedule 7 to the Traffic Management Act 2004, complying with the provisions of this Order, then a contravention of this Order and a If a vehicle is left in a parking place at any time during the permitted hours without shall deemed to have occurred
- 2 Where a vehicle is left in a parking place without complying with the provisions of this Order, the vehicle may be removed or caused to be removed from that parking place as

provided for by Regulations made under section 99 of the Road Traffic Regulation Act

<u>,</u> Movement of a vehicle in a parking place in an emergency

 \exists cause to be moved a vehicle from a parking place in an emergency. A police constable in uniform, a traffic warden or Civil Enforcement Officer may move or

PART III - SUPPLEMENTARY PROVISIONS

Section 1 - General

Period a vehicle may be left after the penalty charge has been incurred

 Ξ after the penalty charge has been incurred shall not exceed one hour The period for which a vehicle may be left in a parking place during the permitted hours

15. Restriction on the removal of tickets and permits

 \exists Where a ticket or permit has been displayed on a vehicle, no person, not being the driver so by the driver. of the vehicle, shall remove the ticket or permit from the vehicle unless authorised to do

16. Indications by ticket machine and tickets

- \exists manner specified in Article 7(1)(b). of a ticket indicating a charge paid in respect of the period in accordance with Schedule 3 and 4 shall be indicated by the issue by a ticket machine relating to that parking place Payment of the charge for a vehicle left in a parking place referred to in Schedules 1, 2, 11, the day and date of issue, the expiry date and by the display of that ticket in the
- 2 parking place referred to in Schedules 1, 2, 3 and 4 shall be indicated by the display on the vehicle in accordance with the provisions of Article 7(1)(b) of a ticket issued by a ticket machine relating to that parking place showing the day and date of issue, charge minutes later than the time shown on the ticket. is so left or the time shown on the clock on the said ticket machine is more than two and expiry time of the charge, and the day so shown is not the day on which the vehicle The expiry of the period for which payment was made by the charge for a vehicle left in a
- (S) The expiry of the period mentioned in Article 13 (being the period for which a vehicle may remain in a parking place after the penalty charge has been incurred) shall be indicated which the vehicle is so left or the time shown on the clock on the said ticket parking issued by a ticket machine relating to that parking place showing the day and date of the display on the vehicle in accordance with the provisions of Article 7(1)(b) a ticket in the case of a vehicle left in a parking place referred to in Schedules 1, 2, 3 and 4 by meter is more than one hour later than the time shown on the ticket. issue, charge and expiry time of the charge, and the day so shown is not the day on

17. Indications by ticket machine and tickets as evidence

 \exists 4 during the permitted hours no ticket issued by a ticket machine relating to that parking place is displayed on that vehicle in accordance with the provisions of Article 7(1)(b) it shall be presumed unless the contrary is proved that the charge has not been duly paid If at any time while a vehicle is left in a parking place referred to in Schedules 1, 2, 3 and

- 2 place and displayed on the vehicle in accordance with the provisions of Article 7(1)(b) payment was made by the charge has already expired. charge has been duly paid in respect of that vehicle, and that the period for which mentioned in Article 15(2), it shall be presumed unless the contrary is proved that the and the clock on the ticket machine by which such ticket was issued give the indication 4 during the permitted hours the ticket issued by a ticket machine relating to that parking If at any time while a vehicle is left in a parking place referred to in Schedule 1, 2, 3 and
- (<u>3</u> contravention under the Traffic Management Act 2004: mentioned in Article 15(3), that indication shall in any proceedings for a parking and the clock on the ticket machine by which such ticket was issued give the indication place and displayed on the vehicle in accordance with the provisions of Article 7(1)(b) 4 during the permitted hours the ticket issued by a ticket machine relating to that parking If at any time while a vehicle is left in a parking place referred to in Schedules 1, 2, 3 and
- (a) of leaving a vehicle in that parking place for longer than after the penalty charge has been incurred than the time authorised by Article 13, be evidence that it was so left; and
- छ of failing to pay the penalty charge, be evidence that the charge was incurred
- 4 day shown thereon when the clock on the ticket parking meter by which such ticket was issued indicated the expiry time shown on the said ticket less the period. Any ticket issued by a ticket machine relating to a parking place referred to in Schedule 1, 2, 3 and 4 shall be presumed unless the contrary is proved to have been issued on the

28 Indications and evidence by the telephone payment parking system

- Ξ and the parking period for which payment has been made shall either: using the telephone payment parking system, an indication that payment has been made Where a vehicle has been left in a parking place referred to in Schedules 1, 2, 3 and 4
- a) appear on a hand-held device; or
- be obtained by a civil enforcement officer contacting the service provider.
- 2 unless the contrary is proved, that either: that the parking period for which payment was made has expired, it shall be presumed charge has been made using the telephone payment parking system, or an indication parking place referred to in the Schedule and no indication that payment of the parking Without prejudice to the provisions of this Order, if at any time while a vehicle is left in a
- (a) the parking charge has not been duly paid in respect of that vehicle; or
- **b** the parking period for which payment was made had already expired

19. No tickets to be displayed other than those obtained on payment of the parking

 \mathfrak{I} machine relating to that parking place upon payment of the parking charge in respect of and 4 during the permitted hours any ticket other than the ticket issued by the ticket No person shall display on a vehicle left in a parking place referred to in Schedule 1, 2, 3 that vehicle

20. Interval before a vehicle may again be left in a parking place

 Ξ parking place during the permitted hours. shall until the expiration of one hour from the time it was taken away again be left in the from a parking place during the permitted hours, after the charge has been incurred, Without prejudice to the provisions of Article 18, no vehicle which has been taken away

21. Power to suspend the use of a parking place

- \exists whenever he considers such suspension reasonably necessary: A Civil Enforcement Officer duly authorised by the council or by the Commissioner of Police of the Metropolis may suspend the use of a parking place or any part thereof
- (a) for the purpose of facilitating the movement of traffic or promoting its safety
- ਰ the cleansing of gullies in or adjacent to the parking place, the laying, erection, for the purpose of any building operation, demolition or excavation adjacent to the telecommunication system or the placing, maintenance or removal of any traffic pipe or apparatus for the supply of gas, water or electricity or any alteration or repair in or adjacent to the parking place of any sewer or of any main, parking place, the maintenance, improvement or reconstruction of the highway or
- <u>O</u> occasion of the removal of furniture to or from one office or dwelling house for the convenience of occupiers of premises adjacent to the parking place on any adjacent to the parking place from or to a depository, another office or dwelling
- **a** street will be thronged or obstructed; or on any occasion on which it is likely by reason some special attraction that any
- **e** times of weddings or funerals, or on other special occasions for the convenience of occupiers of premises adjacent to the parking place at
- (2) or promoting its safety. suspension reasonably necessary for the purposes of facilitating the movement of traffic four hours the use of a parking place or any part thereof whenever they consider A police constable in uniform or traffic warden may suspend for not longer than twenty
- 3 any size, colour and type prescribed or authorised under Section 64 of the Road Traffic placed in or adjacent to any part of that parking place which is suspended a traffic sign of as the case may be, paragraph (2) of this Article shall thereupon place or cause to be parking place or any part thereof in accordance with the provisions of paragraph (1), or A Civil Enforcement Officer, police constable or traffic warden suspending the use of a Regulation Act 1984 indicating that waiting by vehicles is prohibited.
- 4 in pursuance of paragraph (3) of this Article. Provided that nothing in this paragraph shall such period as there is in or adjacent to that part of the parking place a traffic sign placed No person shall cause or permit a vehicle to wait in a parking place or part thereof during
- (a) vehicle which is waiting for any reason specified in Article 24(1) (b) to (c); or any vehicle being used for fire brigade, ambulance or police purposes or any
- <u></u> parking place or part thereof in pursuance of paragraph (1) of this Article anything done with the permission of the person suspending the use of the

22. Restriction on use of a parking place

- Ξ person in or near the parking place or in connection with the selling or offering for sale of Article shall prevent the sale of goods from a vehicle: his skill in handicraft or his services in any other capacity. Provided that nothing in this is in a parking place in connection with the sale or offering for sale of any goods to any During the permitted hours no person shall use any parking place or any vehicle while it
- (a) vehicle from which the sale effected; or if the goods are immediately delivered at or taken into premises adjacent to the
- छ if the vehicle is one to which provisions of Article 19(1) (h) or (i) apply

23. Restriction on waiting by a vehicle in a parking place

- Ξ if the use of that part has not been suspended and if the vehicle is waiting: Any vehicle may wait during the permitted hours anywhere in any part of a parking place
- (a) for so long as is necessary to enable a person to board or alight from the vehicle and to load thereon or unload therefrom their personal luggage;
- **6** adjacent to the parking pace; premises adjacent to the parking place or unloaded from the vehicle to premises for so long as is necessary to enable goods to be loaded onto the vehicle from
- <u>O</u> premises or posting boxes adjacent to the parking place in which the vehicle is for so long as is necessary for postal packets to be collected from or delivered to
- <u>a</u> whilst being used for fire brigade, ambulance or police purposes or, not being a the vehicle to wait in the place in which it is waiting; necessary in the exercise of such powers or in the performance of such duties for statutory powers or duties provided that in all the circumstances it is reasonably passenger vehicle, is being used in the service of a local authority in pursuance of
- (e) in connection with the removal of any obstruction to traffic; the vehicle is waiting only for so long as may be necessary to enable it to be used
- \ni control or to such waiting being necessary in order to avoid an accident; owing to the driver being prevented from proceeding by circumstances beyond his
- (g) the vehicle not being a passenger vehicle is waiting only for so long as may be reasonably necessary to enable it to be used for any purpose specified in Article
- Ξ one office or dwellinghouse adjacent to the parking place from or to a depository, another office or dwelling house; or the vehicle is in actual use in connection with the removal of furniture to or from
- \equiv the vehicle is waiting otherwise than in a parking bay or parking space if goods in a parking space. licensed by the Council to sell goods from a stationary vehicle on a pitch situated are being sold or offered or exposed for sale from the vehicle by a person who is
- 2 of any vehicle waiting in a parking place in accordance with the foregoing provisions of No charge specified in the foregoing provisions of this Order shall be payable in respect this Article
- <u>ဩ</u> which would be a contravention of any Regulations made or having effect as if made under Section 25 of the Road Traffic Regulation Act 1984. Nothing in the foregoing provisions of this Order shall be taken as authorising anything

24. Manner of waiting in a parking place

- Ξ parking place unless the width of the vehicle precludes compliance with this paragraph. (g), (h) or (i) shall stand so that every part of the vehicle is wholly within the limits of the Every vehicle waiting in a parking place by virtue of the provisions of Article 19(1) (e), (f)
- 2 is parallel to the edge of the carriageway and the distance between the said edge and the nearest wheel of the vehicle is not more than 300 millimetres. vehicle waiting in the parking place shall stand so that the longitudinal axis of the vehicle If the width of the vehicle does preclude compliance with paragraph (1) of this Article the
- 3 manner of standing of a vehicle in that parking place is specified in column 5 Every vehicle left in a parking place in relation to which special provisions as to the Schedules 1, 2, 3, 4, 5, 6, 7 and 8 shall stand so that as to be in accordance with those

25. Installation of ticket machines, placing of signs etc

- The Council shall:
- (a) install and maintain in proper working order at least one ticket machine relating to each parking place referred to in Schedule 1, 2, 3 and 4 to this Order; and
- **(b)** markings) of any size, colour and type prescribed or authorised under Section 64 on the carriageway by placing and maintaining thereon traffic signs (road cause the limits of each parking place and of each parking space to be indicated of the Road Traffic Regulation Act 1984; and
- (C) Regulation Act 1984; and size, colour and type prescribed by or authorised under the Road Traffic place and maintain in or in the vicinity of each parking place traffic signs of any
- **a** carry out such other work as is reasonably required for the purpose of the satisfactory operation of a parking place

Section 2 - Residents' Permits

26. Application for and issue of residents' permits for the use of parking places

- Ξ overall length of which does not exceed 5.25 metres, a motor cycle or an invalid carriage, may apply to the Council for the issue of a residents' permit in respect of that vehicle and vehicle, a goods vehicle the overall height of which does not exceed 2.28 metres and the and shall include the particulars and information required by such form to be supplied any such application shall be made on a form issued by and obtainable from the Council Any resident who is the user of a vehicle of the following class, that is to say a passenger
- 2 by them as they may reasonably call for to verify that the residents' permit is valid any particulars of information given to them or in respect of any residents' permit issued application for a residents' permit made to them as they may reasonably call for to verify permit holder to produce to an officer of the Council such evidence in respect of an The Council may at any time require an applicant for a residents' permit or a residents'
- (<u>3</u> that the applicant is a resident and is the user of a vehicle of the class specified in In receipt of an application duly made under the foregoing provisions of this Article and upon receipt of the charge specified in Schedule 13, the Council, upon being satisfied paragraph (1) of this Article, shall issue to the applicant therefor:

- (a) one residents' permit for the leaving during the permitted hours in a parking place referred to in Schedules 3, 4, 6, 7 and 8 of the vehicle to which such residents' shall not issue a residents' permit to any resident which would be valid during any period during Which any other residents' permit issued to that resident is or would hire or reward. Provided that, subject to the provisions of Article 23, the Council consent of the owner other than a person to whom such vehicle has been let for permit relates by the owner of such vehicle or by any person using such with the be valid; and
- **(b)** one protective cover for the display therein of a residents' permit
- 4 Subject to the provisions of this Order a residents' permit shall be valid for a period of six, twelve or twenty-four months running from the beginning of the month in which the residents' permit first became valid.

27. Refund of charge paid in respect of a residents' permit

- Ξ becomes valid shall be entitled to a refund of the charge paid in respect thereof. A residents' permit holder who surrenders a residents' permit to the Council before
- (2) residents' permit is surrendered to the Council. paid pro rata for any complete months which remain unexpired at the time when the A residents' permit holder who surrenders a residents' permit to the Council after it has become valid shall be entitled to a refund of a part of the charge paid. The refund will be

28. Application for and issue of business permits for the use of parking places

- 3 vehicle and any such application shall be made on a form issued by and obtainable from cycle may apply to the Council for the issue of a business permit in respect of that Any business user who is the owner of a vehicle of the following class, that is to say a supplied the Council and shall include the particulars and information required by such form to be passenger vehicle, a goods carrying vehicle the overall height of which does not exceed 2.50 metres and the overall length of which does not exceed 5.25 metres or a motor
- 2 any particulars or information given to them or in respect of any business permit issued application for a business permit made to them as they may reasonably call for to verify The Council may at any time require an applicant for a business permit or a business permit holder to produce to an officer of the Council such evidence in respect of an by them as they may reasonably call for to verify that the business permit is valid
- <u>ဩ</u> Upon receipt of an application duly made under the foregoing provisions of this Article specified in paragraph (1) of this Article, shall issue to the applicant therefor: being satisfied that the applicant is a business user is the owner of a vehicle of the class and upon receipt of the charge specified in Schedule 12 of this Article, the Council upon
- (a) one business permit for the leaving during the permitted hours in a parking space in any parking place referred to in Schedule 2, 4, 5 and 6 to this Order of the any person using such vehicle with the consent of the owner other than a person vehicle to which such business permit relates by the owner of such vehicle or by to whom such vehicle has been let for hire or reward;
- **(b)** protective cover for the display therein of the business permit
- 4 twelve months running from the date on which the business permit first becomes valid Subject to the provisions of this Order a business permit shall be valid for a period of

29. Refund of charge paid in respect of business permits

- Ξ becomes valid shall be entitled to a refund of the charge paid in respect thereof A business permit holder who surrenders a business permit to the Council before
- \odot permit is surrendered to the Council. become valid shall be entitled to a refund of the charge paid. The refund will be paid pro rata for any complete months which remain unexpired at the time when the residents' A business permit holder who surrenders a business permit to the Council after it has
- 4 issued at any one time in respect of businesses. The Council may at its absolute discretion limit the number of business permits that are

30. Surrender, withdrawal and validity of permits

- $\stackrel{\text{\tiny 1}}{\bigcirc}$ of this Article or in accordance with the provisions of paragraph (5) of this Article. permit to the Council on the occurrence of any one of the events set out in paragraph (3) A permit holder may surrender a permit to the Council at any time and shall surrender a
- 2 hours of the receipt of the afore-mentioned notice. one of the events set out in paragraph (3)(a), (b) or (d) of this Article has occurred and person's place of abode, withdraw a residents' permit if it appears to the Council that any person on the application for the permit or at any other address believed to be that by recorded delivery service to the residents' permit holder at the address shown by that the residents' permit holder shall surrender the residents' permit to the Council within 48 The Council may, by notice in writing served on the permit holder by sending the same
- <u>ဩ</u> The events referred to in the foregoing provisions of this Article are:
- (a) the permit holder ceasing to be a resident or a business user;
- 9 the permit holder ceasing to be the owner of the vehicle in respect of which the permit was issued;
- <u>O</u> of this Article; the withdrawal of such permit by the Council under the provisions of paragraph (2)
- <u>a</u> such a manner that it is not a vehicle of the class specified in respect of the the vehicle in respect of which such permit was issued being adapted or used in parking place;
- (e) the issue of the duplicate permit by the Council under the provisions of Article 27;
- (5) the permit ceasing to be valid pursuant to the provisions of paragraph (4) of this
- **4** valid at the expiration of the period specified thereon or the occurrence of any one of the events set out in paragraph (3) (a), (b), (c), (d), (e) or (f) of this Article, whichever is the Without prejudice to the foregoing provisions of this Article, a permit shall cease to be
- 5 person on the application for the permit or any other address believed to be that person's shall by notice in writing served on the person to whom the permit was issued by subsequently dishonoured, the permit shall cease to be of any effect and the Council Where a permit is issued to any person upon receipt of a cheque and the cheque sending the same by recorded delivery service to him at the address shown by that

place of abode, require that person to surrender the permit to the Council within 48 hours receipt of the afore-mentioned notice

<u>3</u> Application for and issue of a duplicate permit

- Ξ the permit holder shall either surrender it to the Council or apply to the Council for the issue a duplicate permit so marked and upon such issue the permit shall become valid become illegible or the colour of the permit has become altered by fading or otherwise, a permit is mutilated or accidentally defaced or the figures or particulars thereon have to him of a duplicate permit and the Council upon the receipt of the permit, shall
- (2) destruction, shall issue a duplicate permit so marked and upon such issue the permit shall become valid him of a duplicate permit and the Council, upon being satisfied as to the loss or If a permit is lost or destroyed, the permit holder may apply to the Council for the issue to
- 3 as if it were a permit or, as the case may be, an application therefor. The provisions of this Order shall apply to a duplicate permit and an application therefore

32. Form of permit

- Ξ A residents' permit shall be in writing and shall include the following particulars:
- (a) the registration mark of the vehicle in respect of which the permit is issued;
- 9 the period during which, subject to the provisions of Article 22(4), the residents' permit shall remain valid;
- <u>O</u> the hours during which the vehicle may be left in a parking place;
- <u>a</u> an indication that the residents' permit has been issued by the Council; and
- (e) an indication that the charge for the issue thereof has been paid to the Council.
- 2 A business permit shall be in writing and shall include the following particulars
- (a) or the name of the company to which the permit has been issued; the registration mark of the vehicle in respect of which the permit has been issued
- **(()** the period during which, subject to the provisions of Article 24(4), the business permit shall remain valid;
- 0 the hours during which the vehicle may be left in a parking place;
- **a** an indication that the business permit has been issued by the Council; and
- an indication that the charge for the issue thereof has been paid to the Council.

Section 3 - Residents' Visitor Parking Cards

<u>ვვ</u> Application for the issue of residents' visitor parking cards for the use of parking

- Ξ required by such form to be supplied. by and obtainable from the Council and shall include the particulars and information person visiting that household and any such application shall be made on a form issued parking cards for a vehicle of the class described in Article 22(1) and belonging to a Any householder may apply to the Council for the issue of up to ten residents' visitor
- 2 produce to an officer of the Council such evidence in respect of an application for such a The Council may at any time require an applicant for residents' visitor parking cards to

any particulars or information given to them. residents' visitor parking cards made to them as they may reasonably call for to verify

- <u>(3</u> being satisfied that the applicant is a householder, shall issue to the applicant thereof a On receipt of an application duly made under the foregoing provisions of this Article and maximum of ten residents' visitors parking cards in any 12 month period. upon receipt of the charge specified in paragraph (4) of this Article, the Council upon
- 4 The charge referred to in paragraph (3) of this Article shall be fifteen pounds in respect of the supply of each residents' visitors parking card.

34. Refund of charge paid in respect of a residents' visitor parking card

 Ξ becomes valid shall be entitled to a refund of the charge paid A householder who surrenders a residents' visitor parking card to the Council before it

35. Surrender, withdrawal and validity of a residents' visitor parking card

- 3 and shall surrender a residents' visitor parking card to the Council on the occurrence of the event set out in paragraph (3) of this Article or in accordance with the provisions of paragraph (5) of this Article A householder may surrender a residents' visitor parking card to the Council at any time
- 2 Council that the event set out in paragraph (3)(a) of this Article has occurred and the householder shall surrender the residents' visitor parking card to the Council within 48 person's place of abode, withdraw a residents' visitor parking card if it appears to the application for the residents' visitor parking card or any other address believed to be that recorded delivery service to the householder at the address shown by that person on the The Council may, by notice in writing served on the householder by sending the same by hours of the receipt of the afore-mentioned notice
- 3 The events referred to in the foregoing provisions of this Article are:
- (a) the householder ceasing to be a resident;
- **(b)** the withdrawal of such a residents' visitor parking card by the Council under the provisions of paragraph (2) of this Article;
- <u>O</u> paragraph (4) of this Article. the residents' visitor parking card ceasing to be valid pursuant to the provisions of
- 4 Without prejudice to the foregoing provisions of this Article, a residents' visitor parking whichever is the earlier. occurrence of any one of the events set out in paragraph (3) (a) or (b) of this Article card shall cease to be valid at the expiration of the period specified thereon or on the
- (5) Where residents' visitor parking cards are issued to any person upon receipt of a cheque for the residents' visitor parking cards or at any other address believed to be that recorded delivery service to him at the address shown by that person on the application to whom the residents' visitor parking cards were issued by sending the same by cease to be of any effect and the Council shall by notice in writing served on the person and the cheque is subsequently dishonoured, the residents' visitor parking cards shall cards to the Council within 48 hours of the receipt of the afore-mentioned notice person's place of abode, require that person to surrender the residents' visitor parking

36. Application for and issue of replacement residents' visitor parking cards

- \exists to the Council or apply to the Council for the issue of a replacement residents' visitor issue a replacement residents' visitor parking card. parking card and the Council, upon receipt of the residents' visitor parking card, shall card has become altered by fading or otherwise, the householder shall either surrender it particulars thereon have become illegible or the colour of the residents' visitor parking If a residents' visitor parking card is mutilated or accidentally defaced or the figures or
- 2 and an application therefor as if it were a residents' visitor parking card or, as the case may be, an application therefor. The provisions of this Order shall apply to a replacement residents' visitor parking card

37. Form of residents' visitor parking card

- Ξ particulars: A residents' visitor parking card shall be in writing and shall include the following
- (a) the month;
- (b) the date in the month;
- (c) the time of arrival;
- (d) the vehicle registration mark;
- (e) visitor parking card may remain valid; the period during which, subject to the provisions of Article 29(3), the residents'
- \ni the hours during which a vehicle may be left in a parking place, subject to the foregoing provisions of this Order;
- **(g)** an indication that the residents' visitor parking card has been issued by the

Dated this fifteenth day of June 2009.

Director of Environment

In relation to a parking place referred to in this Schedule, the expression "permitted hours" means the period between 9.30am and 5.30pm on Mondays to Fridays inclusive, any such day not being a Sunday or a public holiday.

Parking places in respect of which a vehicle may be left during the permitted hours if it displays a valid parking ticket from a ticket machine – maximum stay 2 hour.

, `	<u></u> -	No. of parking place
Bassett Gardens, the north-west to southeast arm, the south-west side, from a point 3.00 metres south-east of the north-western boundary fence of No.21a Bassett Gardens south-eastwards for a distance of 12.00 metres.	2.	Designated parking place
	ώ	Mimimum number of parking bays
0	.4	Minimum total length in metres not to be occupied by parking bays
(10)	, O	Special manner of standing

Parking places in respect of which a vehicle may be left during the permitted hours if it displays a valid parking ticket from a ticket machine or a valid business permit.

	No. of parking place
2.	Designated parking place
င့ပ	Minimum number of parking bays
,4	Minimum total length in metres not to be occupied by parking bays
ù	Special manner of standing

No items.

In relation to a parking place referred to in this Schedule, the expression "permitted hours" means the period between 9.30am and 5.30pm on Mondays to Fridays inclusive, any such day not being a Sunday or a public holiday.

Parking places in respect of which a vehicle may be left during the permitted hours if it displays a valid residents' permit, residents' visitor parking card or a valid ticket from a ticket machine - maximum stay 4 hours.

<u>-1</u> -1	110	. `	No. of parking place
St Mary's Crescent, the south side, from a point 5.70 metres west of the common boundary of Nos.18 to 20 St Mary's Crescent westwards for a distance of 16.00 metres.	St Mary's Crescent, the south side, from appoint 3.00 metres west of the west boundary wall of "Whitney", St Mary's Crescent westwards for a distance of 18.00 metres.	2.	Designated parking place
->		ώ	Minimum number of parking bays
0	0	. 4	Minimum total length in metres not to be occupied by parking bays
ar	ï	ίλι	Special manner of standing

In relation to a parking place referred to in this Schedule, the expression "permitted hours" means the period between 9.30am and 5.30pm on Mondays to Fridays inclusive, any such day not being a Sunday or a public holiday.

Parking places in respect of which a vehicle may be left during the permitted hours if it displays a valid residents' permit, residents' visitor parking card, business permit or a valid ticket from a ticket machine – maximum stay 4 hours.

ွ်ာ	ည	4,	က်	ю	<u>~</u>	No. of parking place
Cranmore Avenue, the north-east side, from a point 10.00 metres south-east of the south-eastern kerb-line of Jersey Road south-eastwards for a distance of 36.00 metres.	Bassett Gardens, the north-west to southeast arm, the south-west side, from a point 10.00 metres south-east of the south-eastern kerb-line of Jersey Road south-eastwards for a distance of 30.00 metres.	Bassett Gardens, the north-west to southeast arm, the north-east side, from a point opposite the common boundary between No.2 Bassett Gardens and No.157 Jersey Road north-westwards for a distance of 30.00 metres.	Bassett Gardens, the north-east to southwest arm, the south-east side, from a point 7.00 metres south-west of the northeasternmost boundary wall of No.31 Penwerris Avenue south-westwards for a distance of 24.00 metres.	Bassett Gardens, the north-east to southwest arm, the north-west side, from a point 10.40 metres north-east of the north-eastern kerb-line of Penwerris Avenue northeastwards for a distance of 29.00 metres.	2.,	Designated parking place
-1	_		_		ယ့	Minimum number of parking bays
0	0	0	, O	0	4	Minimum total length in metres not to be occupied by parking bays
(1)	£	Ĭ.	1	* É	Ćη	Special manner of standing

96	95	-1	410.	, o	œ œ	7,,	<u></u>	No. of parking place
Lulworth Avenue, the south side, from a point 6.00 metres east of the common boundary of No.2 Lulworth Avenue eastwards for a distance of 24.00 metres.	Lulworth Avenue, the north side, from a point 2.20 metres east of the west building line of No.13 Stucley Road, westwards for a distance of 24.00 metres.	Penwerris Avenue, the south-west side, from a point 9.00 metres north-west of the north-western boundary wall of Nos. 3 and 4 Gervais Court, Penwerris Avenue north-westwards for a distance of 46.00 metres.	Penwerris Avenue, the south-west side, from a point 8.20 metres south-east of the common boundary between No.30 Penwerris Avenue and Penwerris Court, Great West Road south-eastwards for a distance of 22.00 metres.	Penwerris Avenue, the north-east side, from a point 9.50 metres south-east of the common boundary wall between No.37 Penwerris Avenue and "West Court" Great West Road south-eastwards for a distance of 22.00 metres.	Penwerris Avenue, the north-east side, from a point 9.10 metres south-east of the south-eastern kerb-line of Jersey Road south-eastwards for a distance of 34.00 metres.	Cranmore Avenue, the south-west side, from a point 29.50 metres north-west of the boundary wall between No.2 Cranmore Avenue and No.135 Jersey Road north-westwards for a distance of 24.00 metres.	2.	Designated parking place
_	_		Amended	<u> </u>	-	_	ို့လ	Minimum number of parking bays
0	0	0	0	0	0	0	.4	Minimum total length in metres not to be occupied by parking bays
1		Ē.	2010/16	ï	ï	an and an analysis of the second	Ċī	Special manner of standing

103	102	¥101	100	99	98	97	-	No. of parking place
St. Mary's Crescent, the south side, from a point opposite the common boundary of Nos.66/68 St Mary's Crescent westward for a distance of 12.00 metres.	St. Mary's Crescent, the north side_from a point 4.20 metres east of the west building line of No.153 Thornbury Road, eastwards for a distance of 10.00 metres.	Pevensey Close, the south-east side, from a point opposite the north building line of No.111 Jersey Road, southwards for a distance of 36.00 metres.	Osterley Avenue, the south-west side_from a point 8.50 metres east of the common boundary of No.2 Osterley Avenue and No.152 Thornbury Road eastwards for a distance of 24.00 metres.	Osterley Avenue, the north-west side, from a point 5.30 metres east of the common boundary between No.1 Osterley Avenue and the rear access-ways of Nos. 145-162 Thornbury Road, eastwards for a distance of 10.00 metres.	Lulworth Avenue, the north-west side, from a point 5.50 metres north of the common boundary of No 66 Lulworth Avenue and No.71 Jersey Road northwards for a distance of 24.00 metres.	Lulworth Avenue, the north-east side, from a point opposite the north building line of No.73 Jersey Road southwards for a distance of 29.00 metres.	2.	Designated parking place
->	_	1 updated	_	_	_	× _	င့်ပ	Minimum number of parking bays
0	0	by 2012/50	0	0	0	0	.4	Minimum total length in metres not to be occupied by parking bays
	î	_\$	ĵĝi	Ü	i	1	ပ်ာ	Special manner of standing

109	108	107	106	105	104	, `	No. of parking place
Stucley Road, the north-west side, from a point 5.70 metres south of the common boundary of No.19 Stucley Road and No.588 Great West Road, southwards for a distance of 40.00 metres.	Stucley Road, the south-east side. from a point 6.30 metres south of the common boundary of No.26 Stucley Road, southwards for a distance of 16.00 metres.	St. Mary's Crescent, the south side, from a point 600 millimetres east of the west building line of No.151 Thornbury Road, eastwards for a distance of 17.00 metres.	St. Mary's Crescent, the south side, from a point 12.00 metres west of the common boundary of Nos.40/42 St Mary's Crescent westward for a distance of 12.00 metres.	St. Mary's Crescent, the south side, from a point 10.50 metres east of the common boundary of Nos.50/52 St Mary's Crescent westward for a distance of 72.00 metres.	St. Mary's Crescent, the south side, from a point opposite the common boundary of Nos.62/64 St Mary's Crescent westward for a distance of 24.00 metres.	2.	Designated parking place
_	_	_	_	_	<u>~</u>	ယ	Minimum number of parking bays
0	0	0	0	0	0	.4.	Minimum total length in metres not to be occupied by parking bays
Ÿ	ï	6	6	1	ı	, 'n	Special manner of standing

<u>~</u>	No. of parking place
2.	Designated parking place
့သ	Minimum number of parking bays
4	Minimum total length in metres not to be occupied by parking bays
Ċı	Special manner of standing

<u>, </u>	No. of parking place
2.	Designated parking place
က်	Minimum number of parking bays
.4	Minimum total length in metres not to be occupied by parking bays
ĊΠ	Special manner of standing

t a	No. of parking place
2,	Designated parking place
ώ	Minimum number of parking bays
, 4	Minimum total length in metres not to be occupied by parking bays
Çī	Special manner of standing

Parking places in respect of which a vehicle may be left during the permitted hours if it displays a valid business permit.

<u>,-</u>	No. of parking place
2.	Designated parking place
μ	Minimum number of parking bays
4.	Minimum total length in metres not to be occupied by parking bays
Ċū	Special manner of standing

No items.

Parking places in respect of which a vehicle may be left during the permitted hours if it displays a valid business permit or a valid residents' permit or a residents' vistor parking card.

<u>-</u> -	No. of parking place
2.	Designated parking place
ω	Minimum number of parking bays
. 4	Minimum total length in metres not to be occupied by parking bays
Ċι	Special manner of standing

No items.

In relation to a parking place referred to in this Schedule, the expression "permitted hours" means the period between 9.30am and 5.30pm on Mondays to Fridays inclusive, any such day not being a Sunday or a public holiday.

Parking places in respect of which a vehicle may be left during the permitted hours if it displays a valid residents' permit or a valid residents' visitor parking card.

17.	16.	15.	14	;3	12.	,	No. of parking place
Bassett Gardens, the north-west to southeast arm, the north-east side, from a point 5.00 metres north-west of the party wall of Nos.20 and 22 Bassett Gardens southeastwards for a distance of 10.0 metres.	Bassett Gardens, the north-west to southeast arm, the south-west side, from a point opposite the party wall of Nos.17 and 19 Bassett Gardens north-westwards for a distance of 5.00 metres.	Bassett Gardens, the north-west to southeast arm, the south-west side, from a point 6.00 metres south-east of the party wall of Nos13 and 15 Bassett Gardens northwestwards for a distance of 12.00 metres.	Bassett Gardens, the north-west to southeast arm, the south-west side, from a point 5.00 metres south-east of the party wall of Nos.9 and 11 Bassett Gardens northwestwards for a distance of 10.00 metres.	Bassett Gardens, the north-west to southeast arm, the south-west side, from a point 6.00 metres south-east of the party wall of Nos.5 and 7 Bassett Gardens, northwestwards for a distance of 12.00 metres.	Bassett Gardens, the north-west to southeast arm, the south-west side, from a point 6.00 metres south-east of the party wall of Nos.1 and 3 Bassett Gardens northwestwards for a distance of 12.00 metres.	2.	Designated parking place
_	_	_	٦	_	_	ယု	Minimum number of parking spaces
0	0	0	0	0	0	4.	Minimum total length in metres not to be occupied by parking spaces
Ę	•		ÿ	¢	ı	̈́Ω	Special manner of standing

24.	23.	22.	22	20.	19	18.	<u> </u>	No. of parking place
Bassett Gardens, the north-east to south-west arm, the north-west side, from a point 7.00 metres north-east of the north-eastern	Bassett Gardens, the north-east to southwest arm, the north-west side, from a point 2.00 metres north-east of a point opposite the party wall of Nos124 and 126 Bassett Gardens north-eastwards for a distance of 35.00 metres.	Bassett Gardens, the north-west to southeast arm, the north-east side, from a point 2.30 metres south-east of the northwestern flank wall of lvy Cottage, No.2 Bassett Gardens south-eastwards for a distance of 10.00 metres.	Bassett Gardens, the north-west to southeast arm, the north-east side, from a point 6.00 metres north-west of the party wall of Nos.4 and 6 Bassett Gardens southeastwards for a distance of 11.00 metres.	Bassett Gardens, the north-west to southeast arm, the north-east side, from a point 6.00 metres north-west of the party wall of Nos.8 and 10 Bassett Gardens southeastwards for a distance of 12.00 metres.	Bassett Gardens, the north-west to southeast arm, the north-east side, from a point 5.00 metres north-west of the party wall of Nos. 12 and 14 Bassett Gardens southeastwards for a distance of 10.00 metres.	Bassett Gardens, the north-west to southeast arm, the north-east side, from a point 5.00 metres north-west of the party wall of Nos. 16 and 18 Bassett Gardens southeastwards for a distance of 10.00 metres.	2.	Designated parking place
	-		_	_	_	_	ώ	Minimum number of parking spaces
0	0	0	0	0	0	0	.4	Minimum total length in metres not to be occupied by parking spaces
Ĭ	ť	1			tj	1	, O	Special manner of standing

kerb-line of Cranmore Avenue northeastwards for a distance of 35.00 metres.

3 1	30.	29.	28.	27.	26.	25.		No. of parking place
Bassett Gardens, the north-east to southwest arm, the north-west side, from a point 3.00 metres south-west of the party wall of Nos.32 and 34 Bassett Gardens north-eastwards for a distance of 6.00 metres.	Bassett Gardens, the north-east to southwest arm, the north-west side, from a point 2.00 metres north-east of the southwestern flank wall of No.28 Bassett Gardens north-eastwards for a distance of 10.00 metres.	Bassett Gardens, the north-east to southwest arm, the north-west side, from a point opposite the party wall of Nos.80 and 82 Bassett Gardens north-eastwards for a distance of 16.00 metres.	Bassett Gardens, the north-east to southwest arm, the north-west side, from a point opposite the common boundary of Nos.86 and 88 Bassett Gardens north-eastwards for a distance of 24.00 metres.	Bassett Gardens, the north-east to southwest arm, the north-west side, from a point 3.00 metres south-west of the party wall of Nos.21 and 21A Bassett Gardens north-eastwards for a distance of 5.00 metres.	Bassett Gardens, the north-east to southwest arm, the north-west side, from a point 3.20 metres north-east of the party wall of Nos.23 and 25 Bassett Gardens southwestwards for a distance of 6.00 metres.	Bassett Gardens, the north-east to southwest arm, the north-west side, from a point opposite the party wall of Nos.100 and 102 Bassett Gardens north-eastwards for a distance of 16.00 metres.	2.	Designated parking place
_	_	_		_		_	μ	Minimum number of parking spaces
0	0	0	0	0	0	0	.4	Minimum total length in metres not to be occupied by parking spaces
J	<u>i</u>	ı	. ,	υ	1	E	Ωī	Special manner of standing

					9			ñ
38 8	37.	36.	35	34.	33	32.	-	No. of parking place
Bassett Gardens, the north-east to southwest arm, the south-east side, from a point opposite the party wall of Nos.76 and 78 Bassett Gardens south-westwards for a distance of 5.00 metres.	Bassett Gardens, the north-east to southwest arm, the south-east side, from a point opposite the party wall of Nos.72 and 74 Bassett Gardens north-eastwards for a distance of 5.00 metres.	Bassett Gardens, the north-east to southwest arm, the south-east side, from a point 0.5 metres south-west of the party wall of Nos.68 and 70 Bassett Gardens southwestwards for a distance of 5.00 metres.	Bassett Gardens, the north-east to southwest arm, the south-east side, from a point 1.00 metre south-west of the party wall of Nos.64 and 66 Bassett Gardens southwestwards for a distance of 4.80 metres.	Bassett Gardens, the north-east to southwest arm, the south-east side, from a point 5.00 metres north-east of the party wall of Nos.60 and 62 Bassett Gardens southwestwards for a distance of 10.00 metres.	Bassett Gardens, the north-east to southwest arm, the north-west side, from a point opposite the party wall of Nos.42 and 44 Bassett Gardens south-westwards for a distance of 5.00 metres.	Bassett Gardens, the north-east to southwest arm, the north-west side, from a point opposite the party wall of Nos.36 and 38 Bassett Gardens north-eastwards for a distance of 5.00 metres.	2	Designated parking place
_	_	<u> </u>	_	_	٦	_	μ	Minimum number of parking spaces
0	0	0	0	0	0	0	.4	Minimum total length in metres not to be occupied by parking spaces
. I.	» 1 8	ï	•	¥	C	1	5.	Special manner of standing

.44	43.	42.	41.	40.	39.	. `	No. of parking place
Bassett Gardens, the north-east to southwest arm, the south-east side, from a point 6.00 metres north-east of a point opposite the party wall of Nos. 100 and 102 Bassett Gardens south-westwards for a distance of	Bassett Gardens, the north-east to southwest arm, the south-east side, from a point 5.00 metres north-east of the party wall of Nos.96 and 98 Bassett Gardens southwestwards for a distance of 10.00 metres.	Bassett Gardens, the north-east to southwest arm, the south-east side, from a point 6.00 metres north-east of a point opposite the party wall of Nos.92 and 94 Bassett Gardens south-westwards for a distance of 12.00 metres.	Bassett Gardens, the north-east to southwest arm, the south-east side, from a point 1.00 metre south-west of the party wall of Nos.88 and 90 Bassett Gardens southwestwards for a distance of 6.00 metres.	Bassett Gardens, the north-east to southwest arm, the south-east side, from a point 5.00 metres north-east of the party wall of Nos 84 and 86 Bassett Gardens southwestwards for a distance of 10.00 metres.	Bassett Gardens, the north-east to southwest arm, the south-east side, from a point 5.00 metres north-east of the party wall of Nos.80 and 82 Bassett Gardens southwestwards for a distance of 10.00 metres.	2.	Designated parking place
<u> </u>	_		_		_	μ	Minimum number of parking spaces
0	0	0	0	0	0	4.	Minimum total length in metres not to be occupied by parking spaces
9	ī	,	 	1	τε	ည	Special manner of standing

10.00 metres.

50.	49.	4 8.	47.	46.	45.	a c	No. of parking place
Cranmore Avenue, the north-east side, from a point 6.10 metres south-east of a point opposite the north-westernmost boundary wall of No.1 Cranmore Avenue south-eastwards for a distance of 5.00 metres	Bassett Gardens, the north-east to southwest arm, the south-east side, from a point 3.00 metres north-east of a point opposite the party wall of Nos.120 and 122 Bassett Gardens south-westwards for a distance of 6.00 metres.	Bassett Gardens, the north-east to southwest arm, the south-east side, from a point 4.80 metres north-east of a point opposite the party wall of Nos.116 and 118 Bassett Gardens south-westwards for a distance of 9.50 metres.	Bassett Gardens, the north-east to southwest arm, the south-east side, from a point 4.30 metres north-east of a point opposite the party wall of Nos.112 and 114 Bassett Gardens south-westwards for a distance of 6.00 metres.	Bassett Gardens, the north-east to southwest arm, the south-east side, from a point 3.00 metres north-east of a point opposite the party wall of Nos.108 and 110 Bassett Gardens south-westwards for a distance of 6.00 metres.	Bassett Gardens, the north-east to southwest arm, the south-east side, from a point 3.00 metres north-east of a point opposite the party wall of Nos.104 and 106 Bassett Gardens south-westwards for a distance of 6.00 metres.	2	Designated parking place
_			_			ယ	Minimum number of parking spaces
0	0	, 0	0	0	0	,4	Minimum total length in metres not to be occupied by parking spaces
T:	(E)	Ē	ř	· ·	1	, , ,	Special manner of standing

metres.

57.	56.	55.	54 .	5 3	52.	51.	<u>, </u>	No. of parking place
Cranmore Avenue, the north-east side, from a point 5.50 metres north-west of a point opposite the party wall of Nos.27 and 29 Cranmore Avenue south-eastwards for	Cranmore Avenue, the north-east side, from a point 5.00 metres north-west of a point opposite the party wall of Nos.23 and 25 Cranmore Avenue south-eastwards for a distance of 10.00 metres.	Cranmore Avenue, the north-east side, from a point 5.00 metres north-west of a point opposite the party wall of Nos.19 and 21 Cranmore Avenue south-eastwards for a distance of 10.00 metres.	Cranmore Avenue, the north-east side, from a point 2.70 metres porth-west of a point opposite the party wall of Nos.15 and 17 Cranmore Avenue south-eastwards for a distance of 6.00 metres.	Cranmore Avenue, the north-east side, from a point 5.70 metres north-west of a point opposite the party wall of Nos.11 and 13 Cranmore Avenue south-westwards for a distance of 10.00 metres.	Cranmore Avenue, the north-east side, from a point 3.90 metres south-east of a point opposite the common boundary between Nos.5 and 7 Cranmore Avenue south-eastwards for a distance of 10.00 metres.	Cranmore Avenue, the north-east side, from a point 3.00 metres north-west of a point opposite the party wall of Nos.3 and 5 Cranmore Avenue south-eastwards for a distance of 6.00 metres.	2.	Designated parking place
1 Ameade)	_	_	1 Amended	_	_	1 Amerle)	့ယ	Minimum number of parking spaces
0 2014/07	0	0	10h/07	0	0	2014/07	.4	Minimum total length in metres not to be occupied by parking spaces
10		<u></u>	,	vi.		ä	, 5	Special manner of standing

a distance of 10.00 metres.

64	6 3.	62.	- 61	60.	59.	58.	<u>,</u>	No. of parking place
Cranmore Avenue, the south-west side from a point 4.00 metres south-east of a point opposite the party wall of Nos.2 and 4 Cranmore Avenue north-westwards for a distance of 6.00 metres.	Cranmore Avenue, the south-west side, from a point 5.00 metres south-east of a point opposite the party wall of Nos.6 and 8 Cranmore Avenue north-westwards for a distance of 10.00 metres.	Cranmore Avenue, the south-west side, from a point 3.00 metres south-east of a point opposite the party wall of Nos.10 and 12 Cranmore Avenue north-westwards for a distance of 6.00 metres.	Cranmore Avenue, the south-west side, from a point 3.00 metres south-west of a point opposite the party wall of Nos.14 and 16 Cranmore Avenue north-westwards for a distance of 6.00 metres.	Cranmore Avenue, the south-west side, from a point 3.00 metres south-east of a point opposite the party wall of Nos 18 and 20 Cranmore Avenue north-westwards for a distance of 6.00 metres.	Cranmore Avenue, the south-west side, from a point 3.00 metres south-east of a point opposite the party wall of Nos.22 and 24 Cranmore Avenue north-westwards for a distance of 6.00 metres.	Cranmore Avenue, the south-west side, from a point 3.00 metres south-east of a point opposite the party wall of Nos. 26 and 28 Cranmore Avenue north-westwards for a distance of 6.00 metres.	2.	Designated parking place
amores	1 Amin)es	7	1		1 America		ĆΩ	Minimum number of parking spaces
20407	2011/07	0	0	0	0 2014/07	0	4.	Minimum total length in metres not to be occupied by parking spaces
ı	ı		Ü	Ÿ	ı	1	5.	Special manner of standing

71:	70.	69.	68.	67.	6 6	65.	. `	No. of parking place
Jersey Road, the south-west side, from a point 7.50 metres south-east of a point opposite the party wall of Nos. 157 and 159 Jersey Road north-westwards for a distance of 12.00 metres.	Jersey Road, the south-east side, from a point opposite the party wall of Nos. 153 and 155 Jersey Road south-westwards for a distance of 5.00 metres.	Jersey Road, the south-east side, from a point 5.00 metres north-east of a point opposite the party wall of Nos.149 and 151 Jersey Road south-westwards for a distance of 10.00 metres.	Jersey Road, the south-east side, from a point 7.00 metres south-west of a point opposite the south-western kerb-line of Cranmore Avenue south-westwards for a distance of 18.00 metres	Jersey Road, the south-east side, from a point 5.90 metres north-east of a point opposite the common boundary wall between Nos.131 and 131A Jersey Road north-eastwards for a distance of 10.00 metres.	Jersey Road, the south-east side, from a point 4.00metres north-east of a point opposite the party wall of Nos. 125 and 127 Jersey Road south-westwards for a distance of 6.00 metres.	Cranmore Avenue, the south-west side, from a point 2.50 metres north-west of a point opposite the boundary between No.2 Cranmore Avenue and No.135 Jersey Road north-westwards for a distance of 18.00 metres.	2.	Designated parking place
_	_	10	ــ		_		က	Minimum number of parking spaces
0	0	0	0	0	0	0	4,	Minimum total length in metres not to be occupied by parking spaces
E	2.	ī	ĬÚ.		3	1	5	Special manner of standing

77.	76.	75.	74.	73.	72.		No. of parking place
Penwerris Avenue, the north-east side, from a point 3.00 metres north-west of a point opposite the party wall of Nos1 and 3 Penwerris Avenue south-eastwards for a distance of 6.00 metres.	Jersey Road, the north side, at the intersection of the north-eastern and north-western kerb-lines of Jersey Road opposite its junction with Basset Gardens, from the north-western kerb-line of Jersey Road north-eastwards for a distance of 5.00 metres.	Jersey Road, the north side, at the intersection of the north-eastern and north-western kerb-lines of Jersey Road opposite its junction with Basset Gardens, from the north-eastern kerb-line of Jersey Road south-westwards for a distance of 6.00 metres.	Jersey Road, the south-west side, from a point 1.00 metre north-west of a point opposite the party wall of Nos.169 and 171 Jersey Road north-westwards for a distance of 5.00 metres.	Jersey Road, the south-west side, from a point 6.00 metres south-east of a point opposite the party wall of Nos.165 and 167 Jersey Road north-westwards for a distance of 11.00 metres.	Jersey Road, the south-west side, from a point 2.00 metres north-west of a point opposite the party wall of Nos. 161 and 163 Jersey Road north-westwards for a distance of 5.00 metres.	2.	Designated parking place
_		_	_	_	-3	့ယ	Minimum number of parking spaces
0	0	0	0	0	0	.4	Minimum total length in metres not to be occupied by parking spaces
<i>3</i> •	,	•	à	z t	d	'n	Special manner of standing

84.	83.	82.	<u>~</u>	80	79.	78.	<u>-</u>	No. of parking place
Penwerris Avenue, the north-east side, from a point 3.00 metres north-west of a point opposite the party wall of Nos.31 and 33 Penwerris Avenue south-eastwards for a distance of 6.00 metres.	Penwerris Avenue, the north-east side, from a point 3.00 metres north-west of a point opposite the party wall of Nos.25 and 27 Penwerris Avenue south-eastwards for a distance of 6.00 metres.	Penwerris Avenue, the north-east side, from a point 4.00 metres north-west of a point opposite the party wall of Nos.21 and 23 Penwerris Avenue south-eastwards for a distance of 6.00 metres.	Penwerris Avenue, the north-east side, from a point 4.50 metres north-west of a point opposite the party wall of Nos.17 and 19 Penwerris Avenue south-eastwards for a distance of 6.00 metres.	Penwerris Avenue, the north-east side, from a point 3.00 metres north-west of a point opposite the party wall of Nos.13 and 15 Penwerris Avenue south-eastwards for a distance of 6.00 metres.	Penwerris Avenue, the north-east side, from a point 3.00 metres north-west of a point opposite the party wall of Nos.9 and 11 Penwerris Avenue south-eastwards for a distance of 6.00 metres.	Penwerris Avenue, the north-east side, from a point 3.00 metres north-west of a point opposite the party wall of Nos.5 and 7 Penwerris Avenue south-eastwards for a distance of 6.00 metres.	2.	Designated parking place
ے	_	_	7	_	→		ယ	Minimum number of parking spaces
0	0	0	a O	0	0	O	.4	Minimum total length in metres not to be occupied by parking spaces
î	W.	У		Œ.	ų	9	Ċī	Special manner of standing

91	90.	89.	88.	87.	86	85.	, 	No. of parking place
Penwerris Avenue, the south-west side, from a point 3.00 metres south-east of a point opposite the party wall of Nos.10 and 12 Penwerris Avenue north-westwards for a distance of 6.00 metres.	Penwerris Avenue, the south-west side, from a point 4.90 metres south-east of a point opposite the party wall of Nos.14 and 16 Penwerris Avenue north-westwards for a distance of 9.80 metres.	Penwerris Avenue, the south-west side, from a point 3.00 metres south-east of a point opposite the party wall of Nos.18 and 20 Penwerris Avenue north-westwards for a distance of 6.00 metres.	Penwerris Avenue, the south-west side, from a point 3.00 metres south-east of a point opposite the party wall of Nos.22 and 24 Penwerris Avenue north-westwards for a distance of 6.00 metres.	Penwerris Avenue, the south-west side, from a point 5.00 metres south-east of a point opposite the party wall of Nos.26 and 28 Penwerris Avenue north-westwards for a distance of 10.00 metres.	Penwerris Avenue, the south-west side, from a point 1.00 metre north-west of a point opposite the common boundary wall between No.30 Penwerris Avenue and Penwerris Court, Great West Road northwestwards for a distance of 4.80 metres.	Penwerris Avenue, the north-east side, from a point 3.00 metres north-west of a point opposite the party wall of Nos.35 and 37 Penwerris Avenue south-eastwards for a distance of 6.00 metres.	2.	Designated parking place
_	_	_	_	_		_	μ	Minimum number of parking spaces
0	0	0	0	0	0	0	4.	Minimum total length in metres not to be occupied by parking spaces
e	÷:	ů.	1	9	t)	ı	ပ္	Special manner of standing

116	115	114	113	112	94	9 3.	92.	-	No. of parking place	
Jersey Road, the south side, from a point 3.00 metres north-east of the party wall of Nos.109a and 109c Jersey Road westwards for a distance of 6.00 metres.	Jersey Road, the south side, from a point 5.00 metres north-east of the party wall of Nos.109 and 109a Jersey Road westwards for a distance of 9.50 metres.	Jersey Road, the south side, from a point 3.00 metres east of the party wall of Nos.85 and 87 Jersey Road westwards for a distance of 6.00 metres.	Jersey Road, the south side, from a point 2.50 metres east of the party wall of Nos.81 and 83 Jersey Road westwards for a distance of 5.00 metres.	Jersey Road, the south side, from a point 2.30 metres east of the party wall of Nos.65 and 67 Jersey Road westwards for a distance of 5.00 metres.	Penwerris Avenue, the south-west side, from a point 6.00 metres south-east of a point opposite the party wall of Nos.1 /2 and 3/4 Gervais Court, Penwerris Avenue north-westwards for a distance of 12.00 metres.	Penwerris Avenue, the south-west side, from a point 3.00 metres south-east of a point opposite the party wall of Nos.2 and 4 Penwerris Avenue north-westwards for a distance of 6.00 metres.	Penwerris Avenue, the south-west side, from a point 4.90 metres south-east of a point opposite the party wall of Nos.6 and 8 Penwerris Avenue north-westwards for a distance of 6.00 metres.	2.	Designated parking place	
_	_	_	_	_		-	_	ယ	Minimum number of parking spaces	
0	0	0	0	0	0	0	0	4.	Minimum total length in metres not to be occupied by parking spaces	
ì	ī	£	Ĭ		Ĭ,	T	4	Çī	Special manner of standing	

124	123	122	121	120	119	118	117	<u>.</u>	No. of parking place
Jersey Road, the south side, from a point 2.00 metres west of the party wall of Nos.203 and 205 Jersey Road eastwards for a distance 9.50 metres.	Jersey Road, the south side, from a point 2.50 metres east of the party wall of Nos.197 and 199 Jersey Road westwards for a distance of 6.00 metres.	Jersey Road, the south side, from a point opposite the party wall of Nos.193 and 195 Jersey Road westwards for a distance of 5.00 metres.	Jersey Road, the south side, from a point 5.00 metres east of the party wall of Nos.189 and 191 Jersey Road westwards for a distance of 10.00 metres.	Jersey Road, the south side, from a point 5.00 metres east of the party wall of Nos.181 and 183 Jersey Road westwards for a distance of 10.00 metres.	Jersey Road, the south side, from a point 2.00 metres west of the party wall of Nos.177 and 179 Jersey Road westwards for a distance of 6.00 metres.	Jersey Road, the south side, from a point 3.50 metres east of the party wall of Nos. 173 and 175 Jersey Road eastwards for a distance of 6.00 metres.	Jersey Road, the south side, from a point 3.00 metres north-east of the party wall of Nos.115 and 117 Jersey Road westwards for a distance of 6.00 metres.	2.	Designated parking place
<u>_</u>		_	_	_	_		_	င့်ပ	Minimum number of parking spaces
0	0	0	0	0	0	0	0	.4	Minimum total length in metres not to be occupied by parking spaces
.0	1	Î.	i i	Ĭ	,		1	Ç	Special manner of standing

4									
132	131	130	129	128	127	126	125	<u>*</u>	No. of parking place
Lulworth Avenue, the north side, from a point 2.20 metres east of the party wall of Nos.25 and 27 Lulworth Avenue westwards for a distance of 6.00 metres.	Lulworth Avenue, the north side, from a point 2.50 metres west of the party wall of Nos.21 and 23 Lulworth Avenue westwards for a distance of 6.00 metres.	Lulworth Avenue, the north side, from a point 3.00 metres east of the party wall of Nos.17 and 19 Lulworth Avenue westwards for a distance of 6.00 metres.	Lulworth Avenue, the north side, from a point 4.50 metres east of the party wall of Nos13 and 15 Lulworth Avenue westwards for a distance of 9.50 metres.	Lulworth Avenue, the north side, from a point 3.00 metres east of the party wall of Nos.9 and 11 Lulworth Avenue westwards for a distance of 6.00 metres.	Lulworth Avenue, the north side, from a point 3.00 metres east of the party wall of Nos.5 and 7 Lulworth Avenue westwards for a distance of 6.00 metres.	Lulworth Avenue, the north side, from a point 3.00 metres east of the party wall of Nos.1 and 3 Lulworth Avenue westwards for a distance of 6.00 metres.	Jersey Road, the south side, from a point 7.10 metres east of the common boundary of Nos.205 Jersey Road and Nos.5-8 Jersey Court, Jersey Road eastwards for a distance of 10.00 metres.	2,	Designated parking place
_	_	_	_	ے	_	_	**	င့်ပ	Minimum number of parking spaces
0	0	0	0	0	0	0	0	4.	Minimum total length in metres not to be occupied by parking spaces
*		ì	i	1	£	Ţ	1	5	Special manner of standing

140	139	138	137	136	135	134	133	, - `	No. of parking place
Lulworth Avenue, the north side, from a point 1.50 metres south of the party wall of Nos.56 and 58 Lulworth Avenue northwards for a distance of 5.00 metres.	Lulworth Avenue, the north side, from appoint 3.00 metres north of the party wall of Nos.60 and 62 Lulworth Avenue southwards for a distance of 6.00 metres.	Lulworth Avenue, the north side, from a point 3.00 metres north of the party wall of Nos.64 and 66 Lulworth Avenue southwards for a distance of 6.00 metres.	Lulworth Avenue, the north side, from a point 3.00 metres south of the party wall of Nos.37 and 39 Lulworth Avenue northwards for a distance of 6.00 metres.	Lulworth Avenue, the north side, from a point 3.00 metres south of the party wall of Nos.33 and 35 Lulworth Avenue northwards for a distance of 6.00 metres.	Lulworth Avenue, the north side, from a point opposite the southern flank wall of No.31 Lulworth Avenue northwards for a distance of 6.00 metres.	Lulworth Avenue, the north side, from a point 3.00 metres west of the common boundary of Nos.29 and 31 Lulworth Avenue westwards for a distance of 42.00 metres.	Lulworth Avenue, the north side, from a point 2.00 metres west of the common boundary of Nos.27 and 29 Lulworth Avenue westwards for a distance of 5.00 metres.	2.	Designated parking place
_		_	_	٦	-	_	<u>→</u> "	့ယ	Minimum number of parking spaces
0	0	0	0	0	0	0	0	. 4	Minimum total length in metres not to be occupied by parking spaces
÷ V	30	T.	·	1	ŷ	- 1	r	ည်	Special manner of standing

148	147	146	145	144	143	142	141	-	No. of parking place
Lulworth Avenue, the south side, from a point 2.50 metres west of the party wall of Nos.14 and 16 Lulworth Avenue eastwards	Lulworth Avenue, the south side, from a point 3.00 metres east of the party wall of Nos.18 and 20 Lulworth Avenue westwards for a distance of 6.00 metres.	Lulworth Avenue, the south side, from a point 3.00 metres east of the party wall of Nos.22 and 24 Lulworth Avenue westwards for a distance of 6.00 metres.	Lulworth Avenue, the south side, from a point 3.50 metres east of the party wall of Nos.26 and 28 Lulworth Avenue westwards for a distance of 5.00 metres,	Lulworth Avenue, the south side, from a point 3.00 metres east of the party wall of Nos.30 and 32 Lulworth Avenue westwards for a distance of 6.00 metres.	Lulworth Avenue, the south side, from a point 3.00 metres east of the party wall of Nos.34 and 36 Lulworth Avenue westwards for a distance of 6.00 metres.	Lulworth Avenue, the south side, from a point 3.00 metres east of the party wall of Nos.38 and 40 Lulworth Avenue westwards for a distance of 6.00 metres.	Lulworth Avenue, the south side, from a point 2.50 metres west of the party wall of Nos.42 and 44 Lulworth Avenue northwards for a distance of 6.00 metres.	2:	Designated parking place
_	_	_	_		_	<u> </u>	_	ယ္	Minimum number of parking spaces
0	0	0	0	0	0	0	0	,4	Minimum total length in metres not to be occupied by parking spaces
1			Ĺ	ť	Æ	x	3 P °	Ω	Special manner of standing

for a distance of 5.00 metres.

156	155	154	153	152	151	150	149	₅	No. of parking place
Osterley Avenue, the north-west side, from a point 5.00 metres west of the party wall of Nos.31 and 33 Osterley Avenue eastwards for a distance of 9.50 metres.	Osterley Avenue, the north-west side, from a point 7.90 metres east of the party wall of Nos.25 and 27 Osterley Avenue westwards for a distance of 12.00 metres.	Osterley Avenue, the north-west side, from a point 6.00 metres east of the party wall of Nos.17 and 19 Osterley Avenue westwards for a distance of 12.00 metres.	Osterley Avenue, the north-west side, from a point 3.00 metres west of the common boundary of Nos.8 and 10 Osterley Avenue eastwards for a distance of 6.00 metres.	Osterley Avenue, the north-west side, from a point 2.40 metres west of the common boundary of No.1 Osterley Avenue and the rear access way of Nos.154 to 162 Thornbury Road westwards for a distance of 11.00 metres.	Lulworth Avenue, the south side, from a point 4.50 metres west of the party wall of Nos.2 and 4 Lulworth Avenue eastwards for a distance of 6.00 metres.	Lulworth Avenue, the south side, from a point 4.50 metres west of the party wall of Nos.6 and 8 Lulworth Avenue eastwards for a distance of 9.50 metres.	Lulworth Avenue, the south side, from a point 3.00 metres west of the party wall of Nos.10 and 12 Lulworth Avenue eastwards for a distance of 6.00 metres.	2,	Designated parking place
_	_	_	→	_		_	_	ω	Minimum number of parking spaces
0	0	0	0	0	0	0	0	4,	Minimum total length in metres not to be occupied by parking spaces
î	Ü	Ü		9		2) 4	ï	, O	Special manner of standing

164	4-163	162	161	160	159	158	157		No. of parking place
Pevensey Close, the south-east side, from a point 36.00 metres south of the northern building line of No.111 Jersey Road southwards for a distance of 42.00 metres.	Osterley Avenue, the south-east side, from a point opposite the party wall of Nos.6 and 8 Osterley Avenue eastwards for a distance of 23.00 metres.	Osterley Avenue, the south-east side, from a point 5.00 metres west of the party wall of Nos.18 and 20 Osterley Avenue eastwards for a distance of 10.00 metres.	Osterley Avenue, the south-east side, from a point 3.00 metres west of the party wall of Nos.22 and 24 Osterley Avenue eastwards for a distance of 6.00 metres.	Osterley Avenue, the south-east side, from a point 5.00 metres east of the party wall of Nos.26 and 28 Osterley Avenue eastwards for a distance of 10.00 metres.	Osterley Avenue, the south-east side, from a point 5.00 metres east of the party wall of Nos.30 and 30A Osterley Avenue westwards for a distance of 10.00 metres.	Osterley Avenue, the south-east side, from a point 1.50 metres west of the party wall of Nos.32 and 34 Osterley Avenue eastwards for a distance of 6.00 metres.	Osterley Avenue, the north-west side, from a point 1.50 metres west of the common boundary of Nos.33 and 35 Osterley Avenue westwards for a distance of 6.00 metres.	2.	Designated parking place
	1 Amended Date	_	_	_	_	_	→	့ယ	Minimum number of parking spaces
0	18/54/11/20	0	0	0	0	0	0	.4	Minimum total length in metres not to be occupied by parking spaces
a	1	1	ı	ı	1	E	а	, 5	Special manner of standing

172	171	¥ 170	* 169	168	167	166	165	ج	No. of parking place
St Mary's Crescent, the north-west side, from a point 4.50 metres east of the common boundary of Nos.8 and 10 St Mary's Crescent eastwards for a distance of 17.00 metres.	St Mary's Crescent, the north-west side, from a point 1.20 metres west of the common boundary of Nos.4 and 6 St Mary's Crescent westwards for a distance of 5.00 metres.	Pevensey Close, the south side, from a point 1.50 metres west of the party wall of Nos.27 and 28 Pevensey Close westwards for a distance of 11.00 metres.	Pevensey Close, the north side, from a point 1.60 metres east of the party wall of Nos.23 and 24 Pevensey Close westwards for a distance of 11.00 metres	Pevensey Close, the south side, from a point 1.40 metres west of the party wall of Nos. 14 and 15 Pevensey Close westwards for a distance of 11.00 metres.	Pevensey Close, the north side, from a point 2.60 metres west of the party wall of Nos.8 and 9 Pevensey Close westwards for a distance of 11.00 metres.	Pevensey Close, the south-west side, from a point 9.00 metres south of the southern flank wall of No.18 Pevensey Close southwards for a distance of 22.00 metres.	Pevensey Close, the south-east side, from a point 84.00 metres south of the northern building line of No.111 Jersey Road southwards for a distance of 12.00 metres.	2.	Designated parking place
_	_	Ameno	Amended by	_	_	_		ω	Minimum number of parking spaces
0	φ	1 0 Amended by 2010/2	0 2010/128	0	0	0	0	.4.	Minimum total length in metres not to be occupied by parking spaces
ř	ĭ	At 90 degrees to the kerb face	At 90 degrees to the kerb face	At 90 degrees to the kerb face	At 90 degrees to the kerb face	,	ä	Ċī	Special manner of standing

179	178	177	176	175	174	173	-	No. of parking place
St Mary's Crescent, the south-east side, from a point 1.00 metre west of the eastern boundary line of "Whitley", St Mary's Crescent westwards for a distance of 5.00 metres.	St Mary's Crescent, the north-west side, from a point 6.00 metres east of the common boundary of Nos.58 and 60 St Mary's Crescent eastwards for a distance of 5.00 metres.	St Mary's Crescent, the north-west side, from a point 6.60 metres east of the common boundary of Nos.50 and 52 St Mary's Crescent eastwards for a distance of 12.00 metres.	St Mary's Crescent, the north-west side, from a point 7.70 metres east of the common boundary of Nos.44 and 46 St Mary's Crescent eastwards for a distance of 5.00 metres.	St Mary's Crescent, the north-west side, from a point 5.50 metres east of the common boundary of Nos.38 and 40 St Mary's Crescent eastwards for a distance of 6.00 metres.	St Mary's Crescent, the north-west side, from a point 5.50 metres east of the common boundary of Nos.36 and 38 St Mary's Crescent eastwards for a distance of 5.00 metres.	St Mary's Crescent, the north-west side, from a point 6.00 metres west of the party wall of Nos.20 and 22 St Mary's Crescent eastwards for a distance of 12.00 metres.	2.	Designated parking place
٦	ے	<u> </u>	/81 ->	ے	٦	>	္ပ	Minimum number of parking spaces
0	0	0	0	0	0	. 0	.4	Minimum total length in metres not to be occupied by parking spaces
ï	î	ï	30	i	àù	(Ā)	Ω	Special manner of standing

187	186	185	184	183	182	181	180	<u>.</u>	No. of parking place
Stucley Road, the north-east side, from a point 3.00 metres north of the party wall of Nos.22 and 24 Stucley Road northwards for a distance of 6.00 metres.	Stucley Road, the north-east side, from a point 5.00 metres north of the party wall of Nos.16 and 18 Stucley Road southwards for a distance of 9.50 metres.	Stucley Road, the north-east side, from a point 5.00 metres north of the party wall of Nos.14 and 16 Stucley Road southwards for a distance of 10.00 metres.	Stucley Road, the north-east side, from a point 4.50 metres north of the party wall of Nos.10 and 12 Stucley Road southwards for a distance of 9.50 metres.	Stucley Road, the north-east side, from a point 3.00 metres south of the party wall of Nos.6 and 8 Stucley Road northwards for a distance of 6.00 metres.	Stucely Road, the north-east side, from a point 4.50 metres south of the party wall of Nos.2 and 4 Stucley Road northwards for a distance of 9.50 metres.	Stucley Road, the north-east side, from a point opposite the northern building line of No.105 Jersey Road southwards for a distance of 28.00 metres.	St Mary's Crescent, the south-east side, from a point 12.00 metres east of the common boundary of Nos.3 and 5 St Mary's Crescent westwards for a distance of 24.00 metres.	2	Designated parking place
_	_	_		_	_	<u> </u>		င့်ပ	Minimum number of parking spaces
0	0	0	0	0	0	0	0	4.	Minimum total length in metres not to be occupied by parking spaces
r	ř	ě	10	•	1	.1	1	Ċī.	Special manner of standing

						by 2			
195	194	193	192	191	190	* 189 Description annended by 2010/37	188	•	No. of parking place
Thistleworth Close, the north side, from a point 3.00 metres west of the eastern flank wall of Nos.9 and 10 Thistleworth Close westwards for a distance of 20.00 metres.	Stucley Road, the south-west side, from a point 3.00 metres north of the common boundary of No.1 Stucley Road and No.103 Jersey Road northwards for a distance of 24.00 metres.	Stucley Road, the south-west side, from a point 4.00 metres north of the common boundary of Nos.3 and 5 Stucley Road northwards for a distance of 9.50 metres.	Stucley Road, the south-west side, from a point 5.00 metres north of the common boundary of Nos.7 and 9 Stucley Road northwards for a distance of 6.00 metres.	Stucley Road, the south-west side, from a point 5.00 metres north of the party wall of Nos.9 and11 Stucley Road southwards for a distance of 12.00 metres.	Stucley Road, the south-west side, from a point 1.00 metre north of the party wall of Nos.13 and 15 Stucley Road southwards for a distance of 5.00 metres.	Stucley Road, the south-west side, from a point 1.50 metres north of the common boundary of No.19 Stucley Road and No.588 Great West Road northwards for a distance of 12.00 metres.	Stucley Road, the north-east side, from a point 2.50 metres south of the northern flank wall of No.26 Stucley Road southwards for a distance of 10.00 metres.	2.	Designated parking place
-	<u> </u>	<u> </u>	<u> </u>	٦	٦	٦	_	ယ	Minimum number of parking spaces
0	0	0	0	0	0	0	0	.4	Minimum total length in metres not to be occupied by parking spaces
Bays positione d at 90 degrees to kerb	а	a	(I	а	1	1	r	Çī	Special manner of standing

198	197	196	2 -	No. of parking place
198 Pewensey Close, Isleworth - added by 2010/28	Thistleworth Close, the south side, from a point 1.50 metres east of the eastern building line of Nos.1 and 2 Thistleworth Close westwards for a distance of 10.00 metres.	Thistleworth Close, the south side, from a point 1.00 metre west of the eastern building line of Nos.174 and 176 Thornbury Road westwards for a distance of 16.00 metres.	2.	Designated parking place
laded by	_	٦	ω	Minimum number of parking spaces
2010/28	0	0	4.	Minimum total length in metres not to be occupied by parking spaces
	r	ä	Ö	Special manner of standing

SCHEDULE 8

Parking places in respect of which a vehicle may be left during the permitted hours if it displays a valid residents' permit.

<u></u>	No. of parking place
2,	Designated parking place
ώ	Minimum number of parking bays
.4	Minimum total length in metres not to be occupied by parking bays
5	Special manner of standing

No items.

Streets or parts of streets for the purpose of the definition of "business" **SCHEDULE 9**

- Bassett Gardens, Osterley.
- Cranmore Avenue, Osterley.
- <u>+ 9 9 -</u> Jersey Road, Osterley, between No.121 Jersey Road and No.169 Jersey Road.
- Penwerris Avenue, Osterley.
- Great West Road, the north side, between Nos588 and 596 Great West Road
- N .-Jersey Road, Osterley, between Nos.65 to 119 Jersey Road and Nos.171 to 205 Jersey Road, including Flats No.5, 6, 7 and 8 Jersey Court.
- 7 6 5 4 3 Lulworth Avenue, Osterley.
 - Osterely Avenue, Osterley.
 - Pevensey Close, Osterley.
 - St Mary's Crescent, Osterley.
- Stucley Road, Osterley.
- Thistleworth Close, Osterley.
- တ္ထ Thornbury Road, Osterley
- (a) the north-east side - Nos.139 to 151 Thornbury Road
- the south-west side - Nos.138 to 152 Thornbury Road

Streets or parts of streets for the purpose of the definition of "resident" **SCHEDULE 10**

- Bassett Gardens, Osterley.
- 5 -7 Cranmore Avenue, Osterley.
- ω, 4. Jersey Road, Osterley, between No.121 Jersey Road and No.169 Jersey Road
- Penwerris Avenue, Osterley.
- o 5 Great West Road, the north side, between Nos588 and 596 Great West Road
- Road, including Flats No.5, 6, 7 and 8 Jersey Court. Jersey Road, Osterley, between Nos.65 to 119 Jersey Road and Nos.171 to 205 Jersey
- Lulworth Avenue, Osterley.
- ∞ Osterely Avenue, Osterley.
- 9 Pevensey Close, Osterley.
- 10. St Mary's Crescent, Osterley.
- Stucley Road, Osterley.
- 12 Thistleworth Close, Osterley.
- 13. Thornbury Road, Osterley
- <u>O</u> the north-east side - Nos. 139 to 151 Thornbury Road
- <u>a</u> the south-west side - Nos.138 to 152 Thornbury Road

Court west west Nous

SCHEDULE 11
On-Street Pay & Display Parking Charges

ניז	ליו	מיו	נייו	מז	m	m	th	מז	m	מא	מיז	m	m	m	m	מז	th	th	ליו	מיז	מיז	מיז	מיז	ריז	ניז	מז	מז	מא	th	m	ניו	2 26 1	20.50	\$1.50			מז					Charge
4.20	4.10	4.00	3.90	3.80	3.70	3.60	3.50	3.40	3.30	3.20	3.10	3.00	2.90	2.80							2.10	2.00	1.90	1.80	1.70	1.60	1.50	1.40	1.30	1.20	1.10	1.00	0.90	0.80	0.70	0.60	0.50	0.40	0.30	0.20	0.10	ge
180	176	172	168	163	159	155	150	146	142	138	133	129	125	120	116	112	108	103	99	95	90	86	82	78	73	69	65	60	56	52	48	43	39	35	30	26	22	18	13	9	თ	(Minutes)
לי	th	מז	m	th	ניו	m	th	m	מיו	מיז	ריו	מיז	ניו	מיז	ניו	ŀ'n	ب	H	140	th	ניו	ניו	ניז	ניז	ניז	ניז	נייז	77	מז	ניז	ריז	ניז	77)	Ħ	מו	ניו	מז	tt	מיז	th	מא	Charge
8 40	8.30	8.20	8.10	8.00	7.90	7.80	7.70	7.60	7.50	7.40	7.30	7.20	7.10	7.00	6.90	6.80	6.70	6.60	6.50	6.40		6.20	6.10	6.00	5.90	5.80	5.70	5.60	5.50	5.40	5.30	5.20	5.10	5.00	4.90	4.80	4.70	4.60	4.50	4.40	4.30	rge
360	356	352	348	343	339	335	330	326	322	318	313	309	305	300	296	292	288	283	279	275	270	266	262	258	253	249	245	240	236	232	228	223	219	215	210	206	202	198	193	189	185	(Minutes)
														th)	ניז	ליז	th.	ניו	75	נאז	th	ניו	11	ניו	77)	ניו	140	מיז	ניז	מא	177	מז	רט	לין	מיז	מיו	ניו	נאז	ניז	th)	m	
														11.20	٠	11.00	10.90	10.80	10.70	10.60	10.50	10.40	10.30	10.20	10.10	10.00	9.90	9.80	9.70	9.60	9.50	9.40	9.30	9.20	9.10	9.00	8.90	8.80	8.70	8.60	8.50	Charge
														480	476	472	468	463	459	455	450	446	442	438	433	429	425	420	416	412	408	403	399	395	390	386	382	378	373	369	365	(Minutes)

SCHEDULE 12 Business Permit Charges

Passenger vehicle	Goods vehicle	
£635	£400	12-month permit

SCHEDULE 13 Resident Permit Charges

	6-month permit	12-month permit	24-month permit
First vehicle	£35	£60	£115
Second vehicle	£45	£80	£155
Third vehicle	£70	£130	£255

EXPLANATORY NOTE

(This note is not part of the Order, but is intended to indicate its general purport)

Hounslow by: Order 2003 that imposed parking places in the Osterley Station area in London Borough of This Order revokes and re-enacts in a modified form the Hounslow (Parking Places) (No.1)

- (a) updating the Articles of the base order to incorporate all subsequent amendments and take into account any minor drafting amendments and corrections; and
- **b** payment system; and the designated parking places by allowing payment by telephone using a telephone provide additional methods of payment of parking charges payable for leaving vehicles in
- <u>O</u> change all parking meters to ticket machines (Pay & Display).