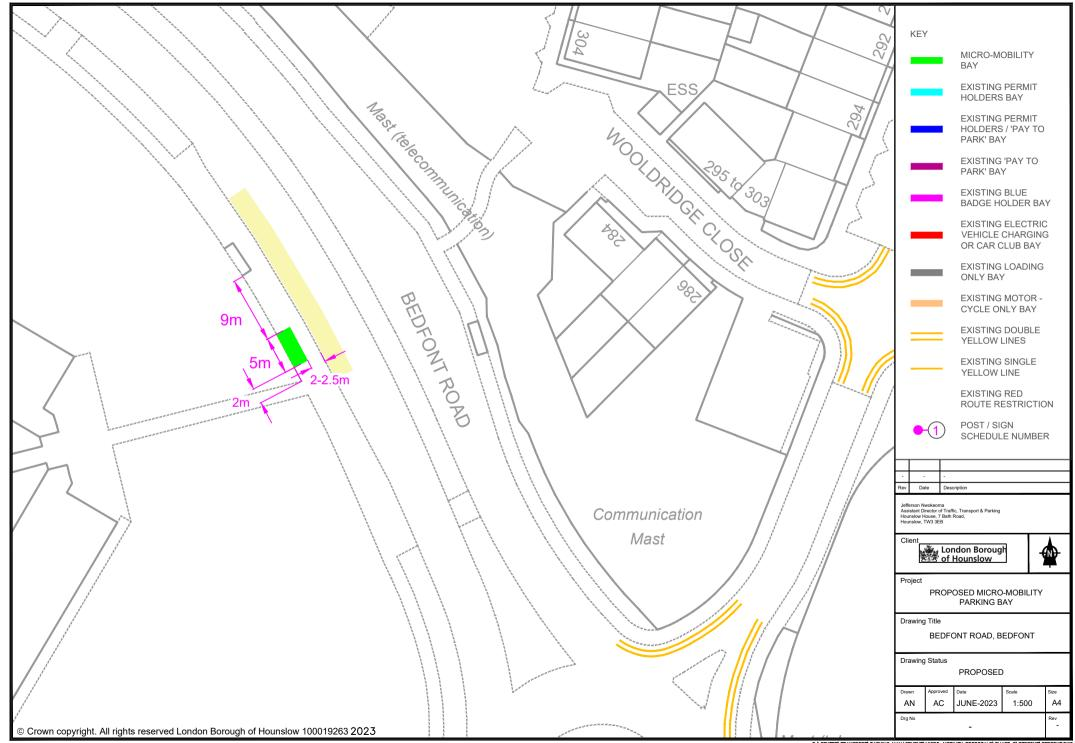
Appendix 1 – Proposed micromobility locations within the Bedfont Ward

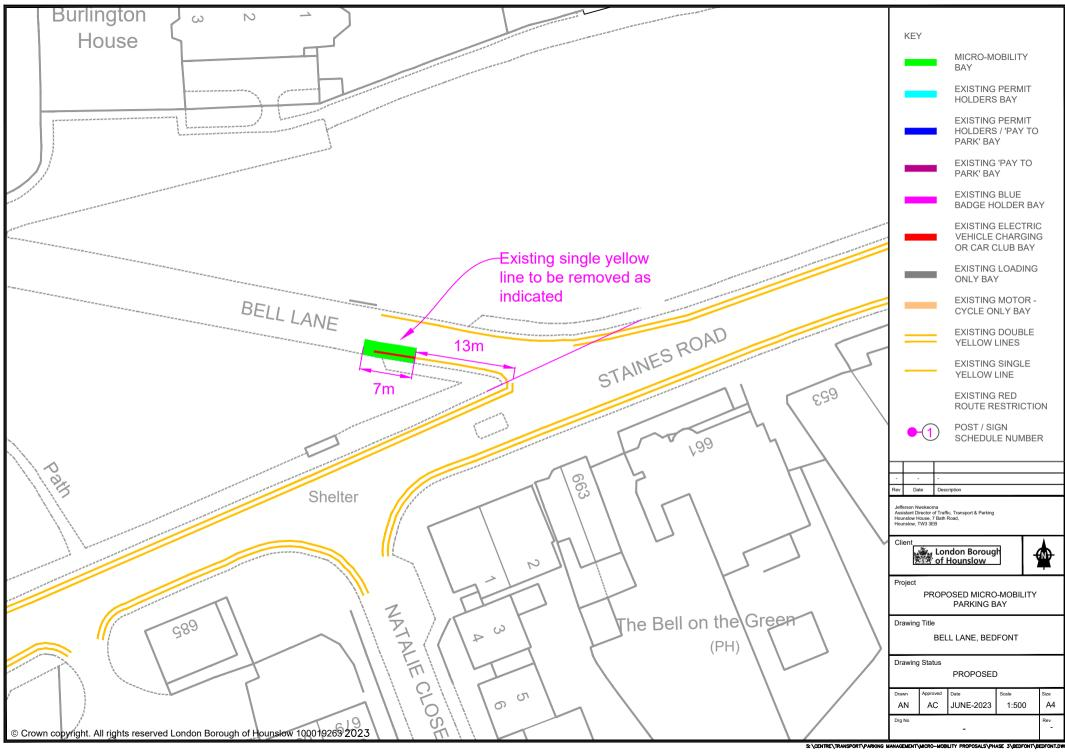
For the Bedfont ward, there are a total of 12 micromobility locations proposed. All bays are proposed on the carriageway unless otherwise identified in the location description.

Street Name	Location Description	Length of Bay
Bedfont Road, adjacent to New Square Business Park	Section of unrestricted footway on south-western side of Bedfont Road, north-west of the junction with Wooldridge Close	5 metres (of footway)
Bell Lane junction with Staines Road	Section of unrestricted carriageway on the south side of Bell Lane, north of the junction with Staines Road	7 metres (of unrestricted carriageway)
Benedict Drive, adjacent to No. 15 Benedict Drive	Section of unrestricted carriageway and double yellow line on the north- eastern side of Benedict Drive, adjacent to No. 15 Benedict Drive	7 metres (6 metres of unrestricted carriageway and 1 metre of double yellow line)
<u>Cains Lane junction with</u> <u>Hatton Road</u>	Section of unrestricted carriageway and double yellow line on the south- western side of Cains Lane, adjacent to No. 245a Hatton Road	7 metres (5.5 metres of unrestricted carriageway and 1.5 metres of double yellow line)
Hatchett Road junction with Bedfont Green Close	Section of unrestricted carriageway on the northern side of Hatchett Road, west of the junction with Bedfont Green Close	7 metres (of unrestricted carriageway)
Hatton Green, adjacent to No. 140 Faggs Road	Section of 'resident permit' bay on the south-eastern side of Hatton Green, adjacent to No. 140 Faggs Road	7 metres (of resident permit bay)
Longleat Way junction with Hatton Road	Section of unrestricted footway at the junction of Longleat Way and Hatton Road, adjacent to No. 1 Longleat Way	7 metres (of footway)
New Road, adjacent to No. 422 Staines Road	Section of unrestricted carriageway on New Road, adjacent to No. 422 Staines Road	7 metres (of unrestricted carriageway)
North Road junction with Hatton Road	Section of unrestricted carriageway on the northern side of North Road, adjacent to No. 130 Hatton Road	7 metres (of unrestricted carriageway)
Oak Way junction with Southville Road	Section of unrestricted carriageway on the southern side of Oak Way, adjacent to No. 73 Southville Road	7 metres (of unrestricted carriageway)
Sherborne Road junction with Grovestile Way	Section of unrestricted carriageway on southern side of Sherborne Road, adjacent to No. 34 Grovestile Way	7 metres (of unrestricted carriageway)

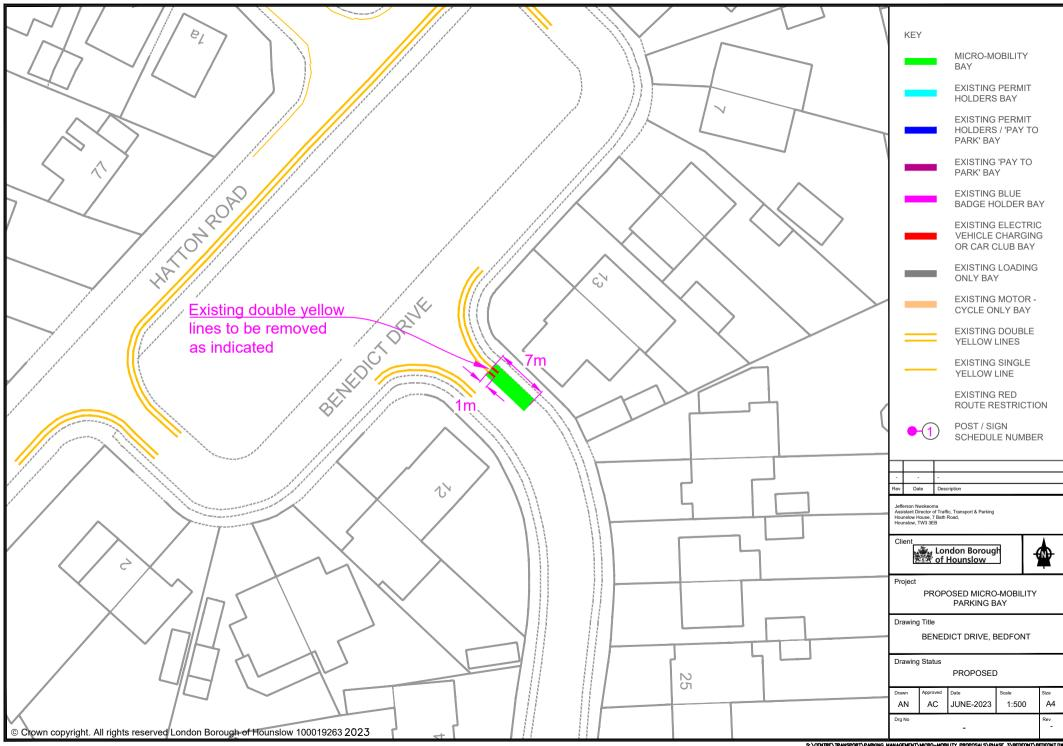
Staines Road, adjacent to junction with Gould Road	Section of unrestricted footway outside No. 481 Staines Road	6 metres (of footway)
Junction with Gould Road		

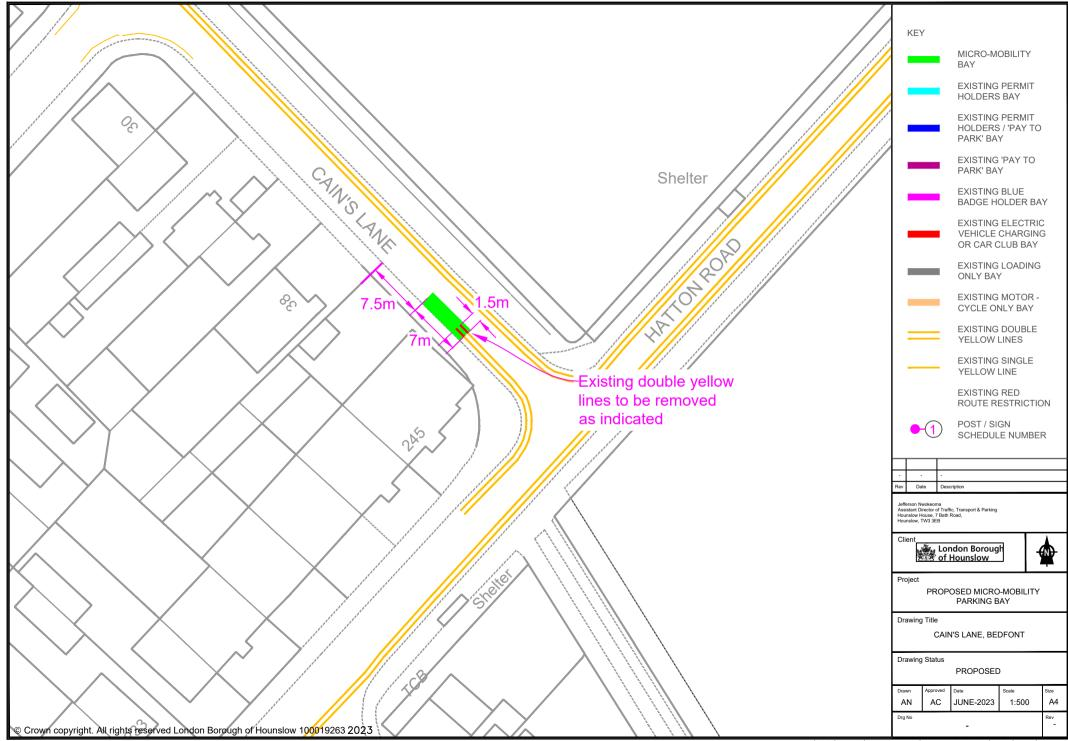


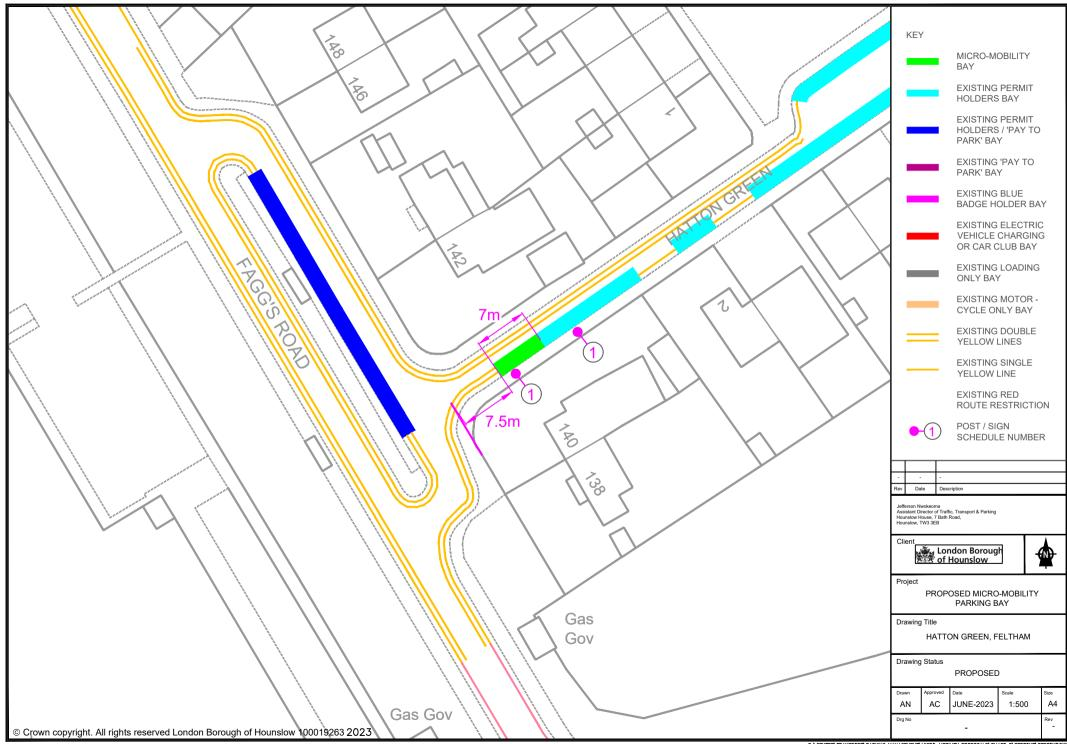
S: \CENTRE\TRANSPORT\PARKING MANAGEMENT\MICRO-MOBILITY PROPOSALS\PHASE 3\BEDFONT\BEDFONT.DWG



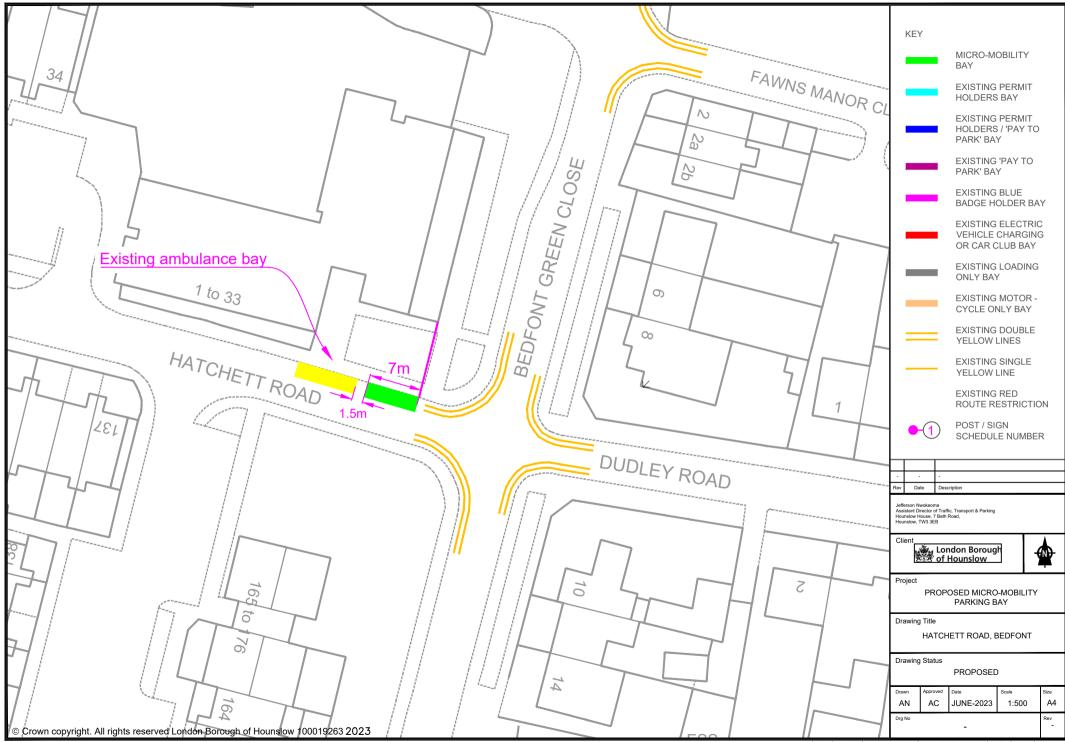
S: \CENTRE\TRANSPORT\PARKING MANAGEMENT\MICRO-MOBILITY PROPOSALS\PHASE 3\BEDFONT\BEDFONT.DWG



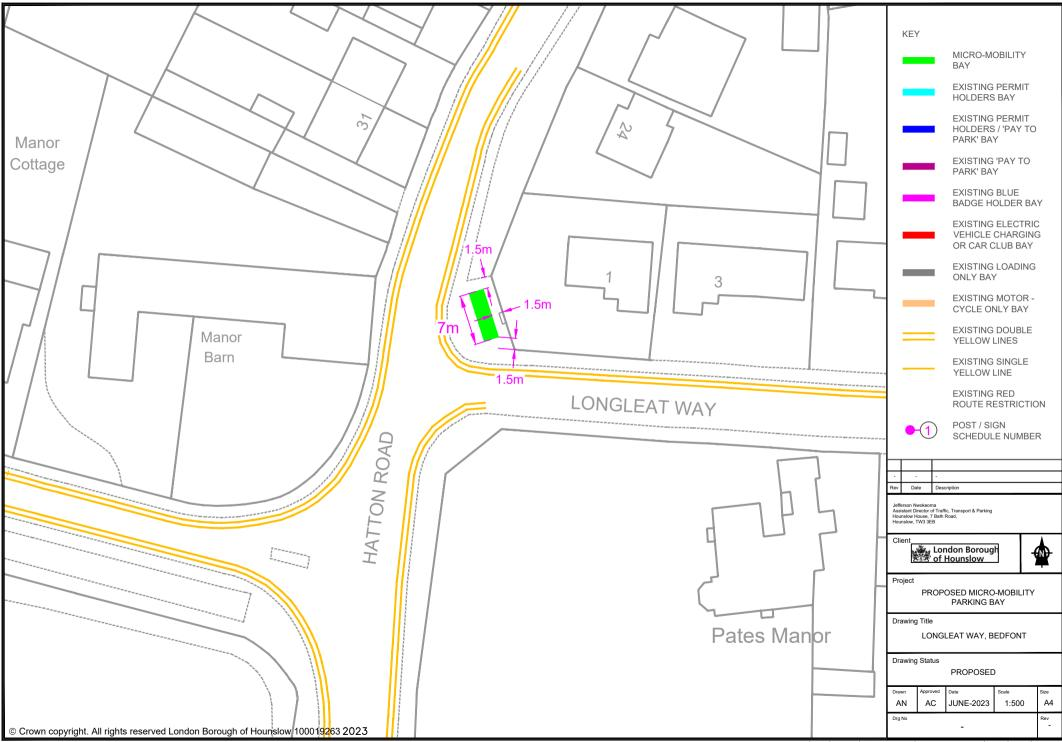




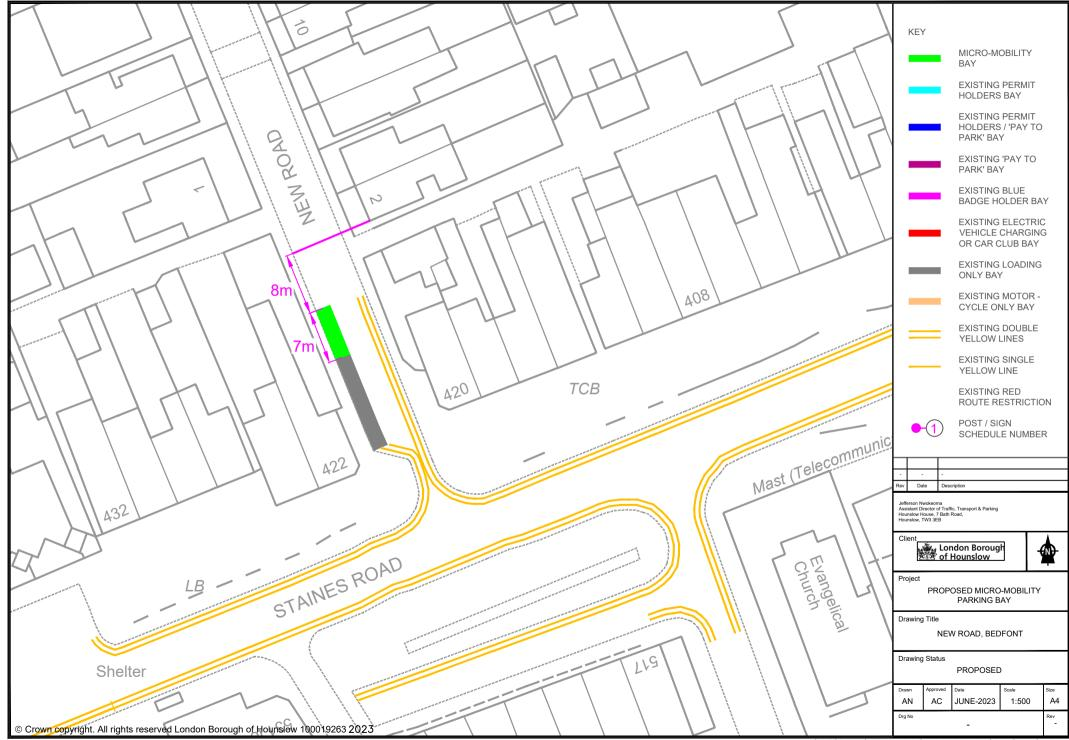
S: \CENTRE\TRANSPORT\PARKING MANAGEMENT\MICRO-MOBILITY PROPOSALS\PHASE 3\BEDFONT\BEDFONT.DWG



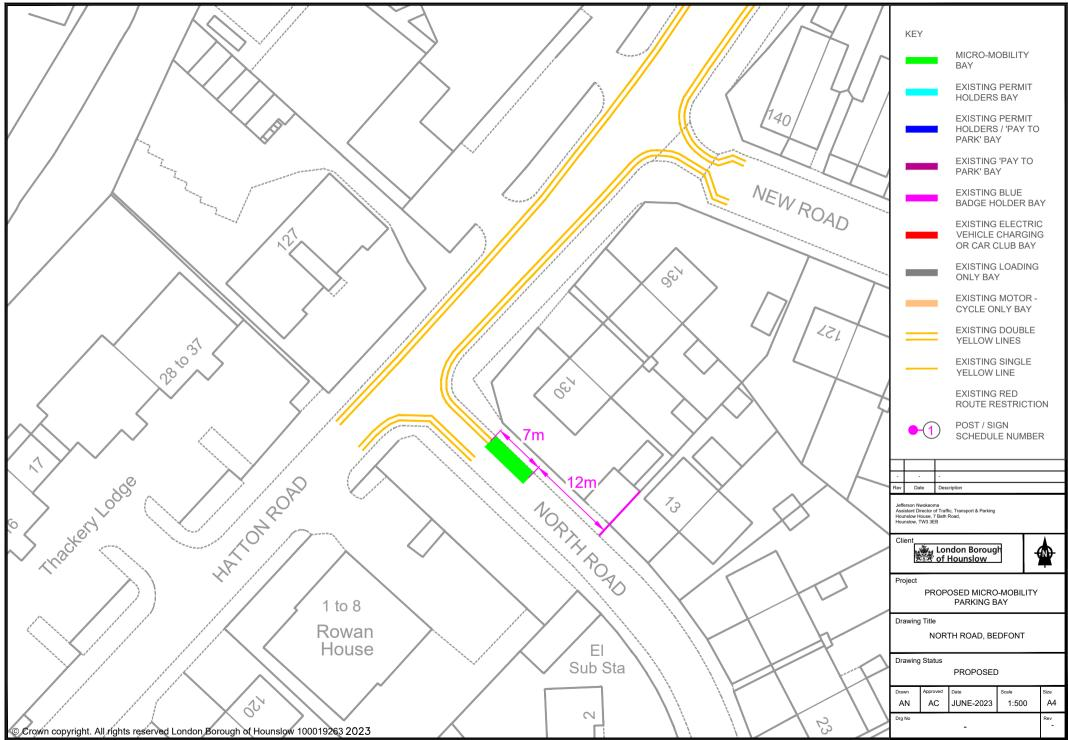
S: \CENTRE\TRANSPORT\PARKING MANAGEMENT\MICRO-MOBILITY PROPOSALS\PHASE 3\BEDFONT\BEDFONT.DWG



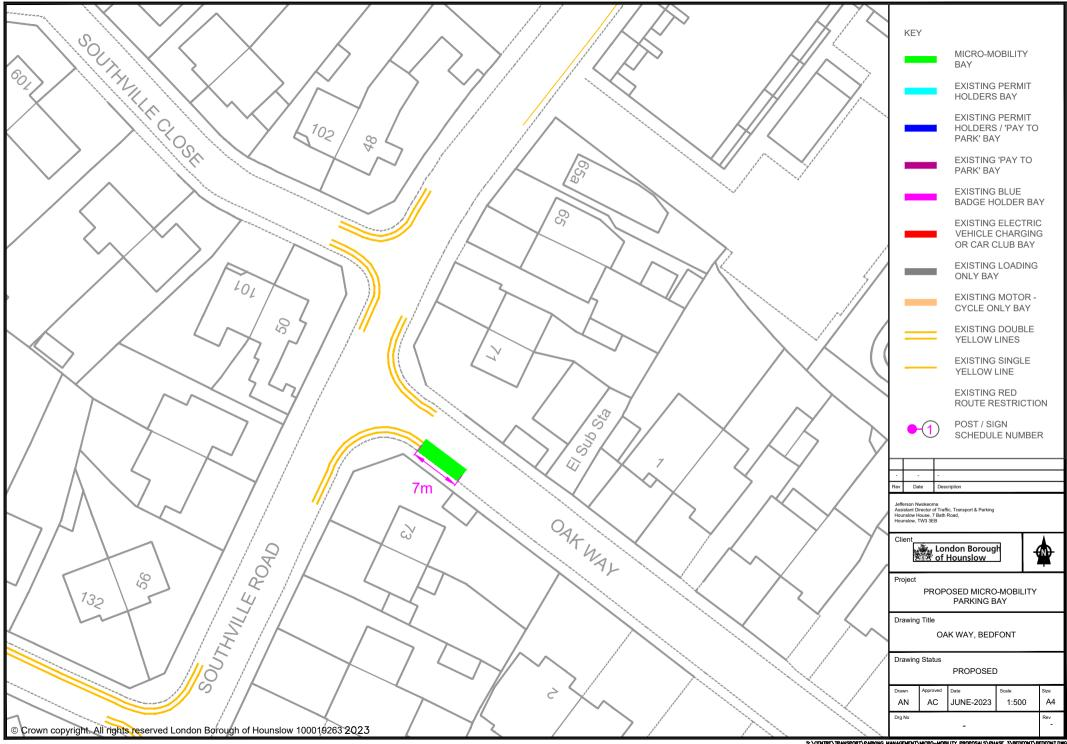
S: \CENTRE\TRANSPORT\PARKING MANAGEMENT\MICRO-MOBILITY PROPOSALS\PHASE 3\BEDFONT\BEDFONT.DWG



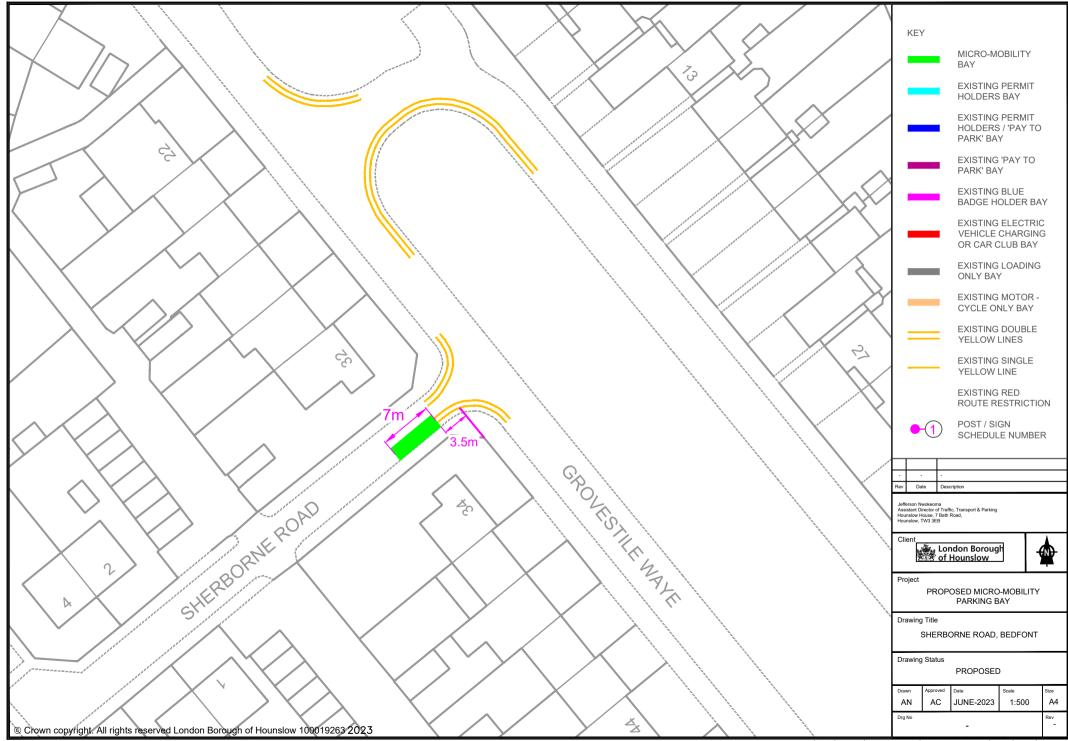
S: \CENTRE\TRANSPORT\PARKING MANAGEMENT\MICRO-MOBILITY PROPOSALS\PHASE 3\BEDFONT\BEDFONT.DWG



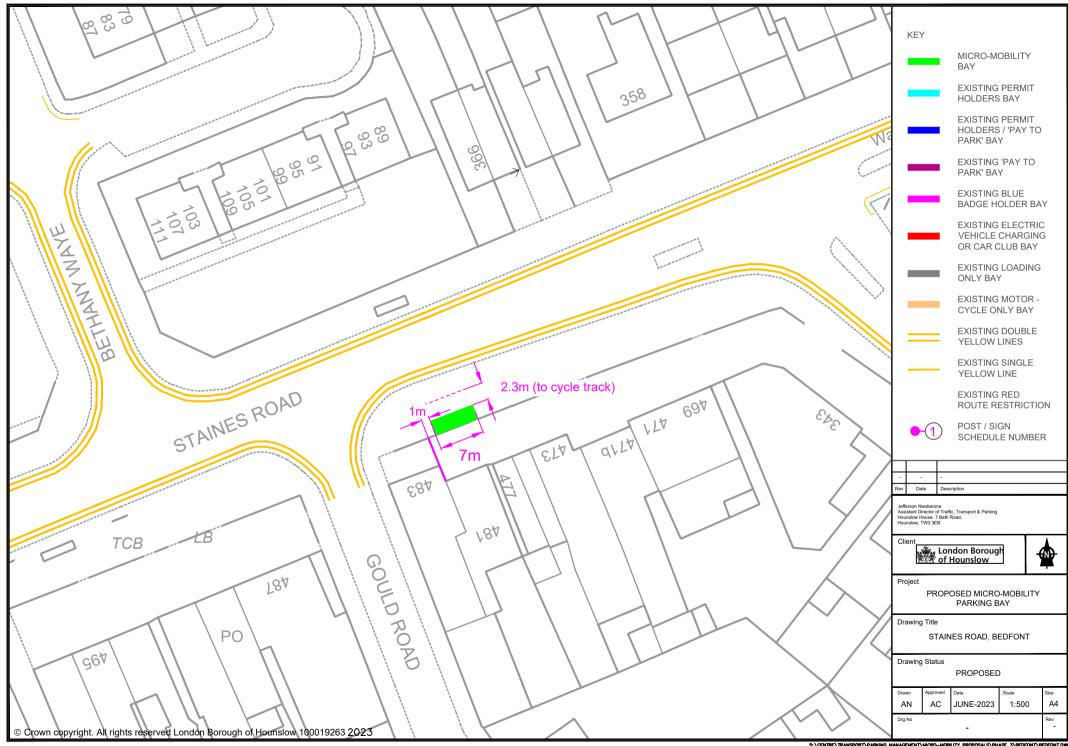
S: \CENTRE\TRANSPORT\PARKING MANAGEMENT\MICRO-MOBILITY PROPOSALS\PHASE 3\BEDFONT\BEDFONT.DWG



S: \CENTRE\TRANSPORT\PARKING MANAGEMENT\MICRO-MOBILITY PROPOSALS\PHASE 3\BEDFONT\BEDFONT.DWG



S: \CENTRE\TRANSPORT\PARKING MANAGEMENT\MICRO-MOBILITY PROPOSALS\PHASE 3\BEDFONT\BEDFONT.DWG



S: \CENTRE\TRANSPORT\PARKING MANAGEMENT\MICRO-MOBILITY PROPOSALS\PHASE 3\BEDFONT\BEDFONT.DWG