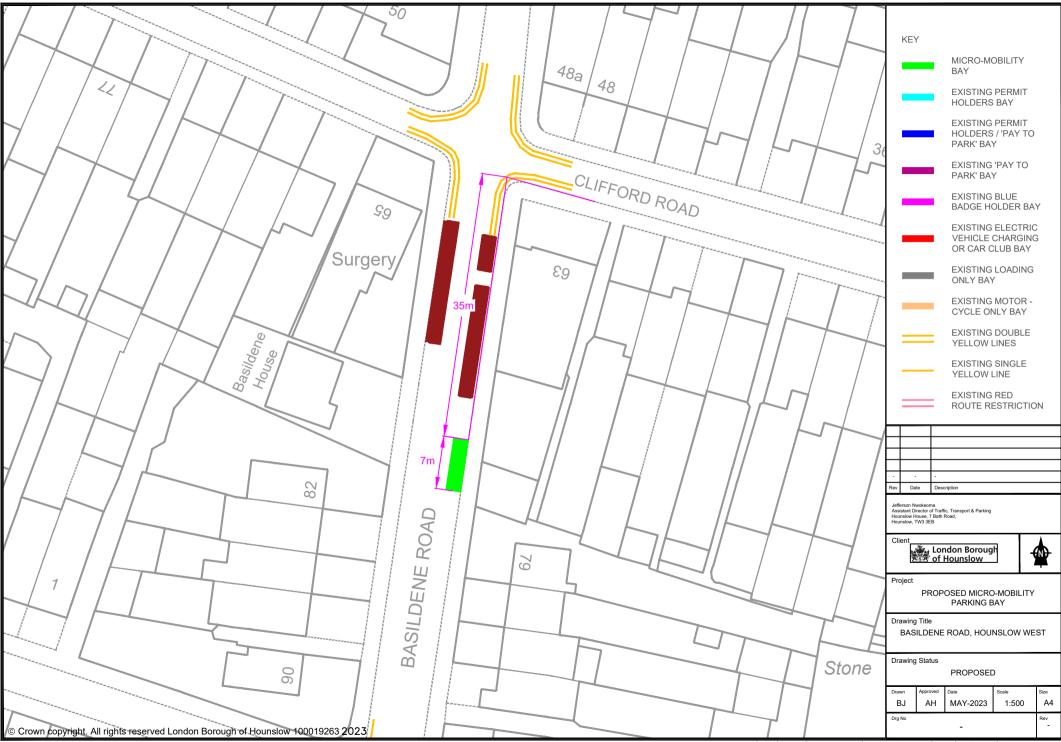
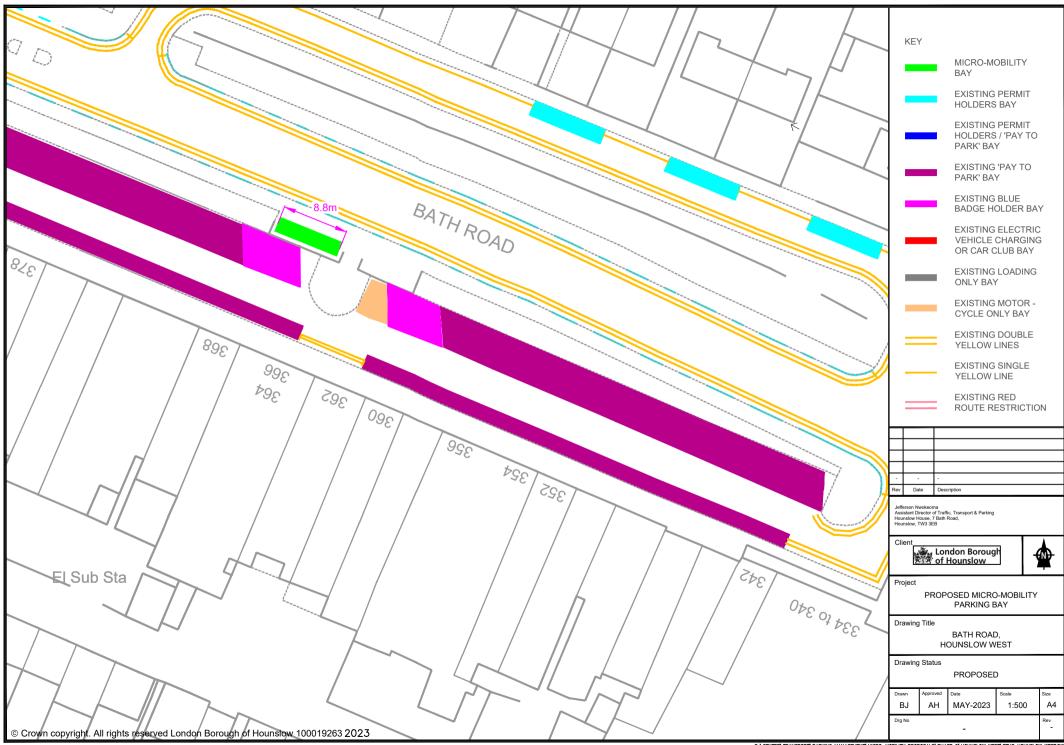
## Appendix 5 – Proposed micromobility locations within the Hounslow West Ward

For the Hounslow West Ward, there are a total of 14 micromobility locations proposed. All bays are proposed on the carriageway unless otherwise identified in the location description.

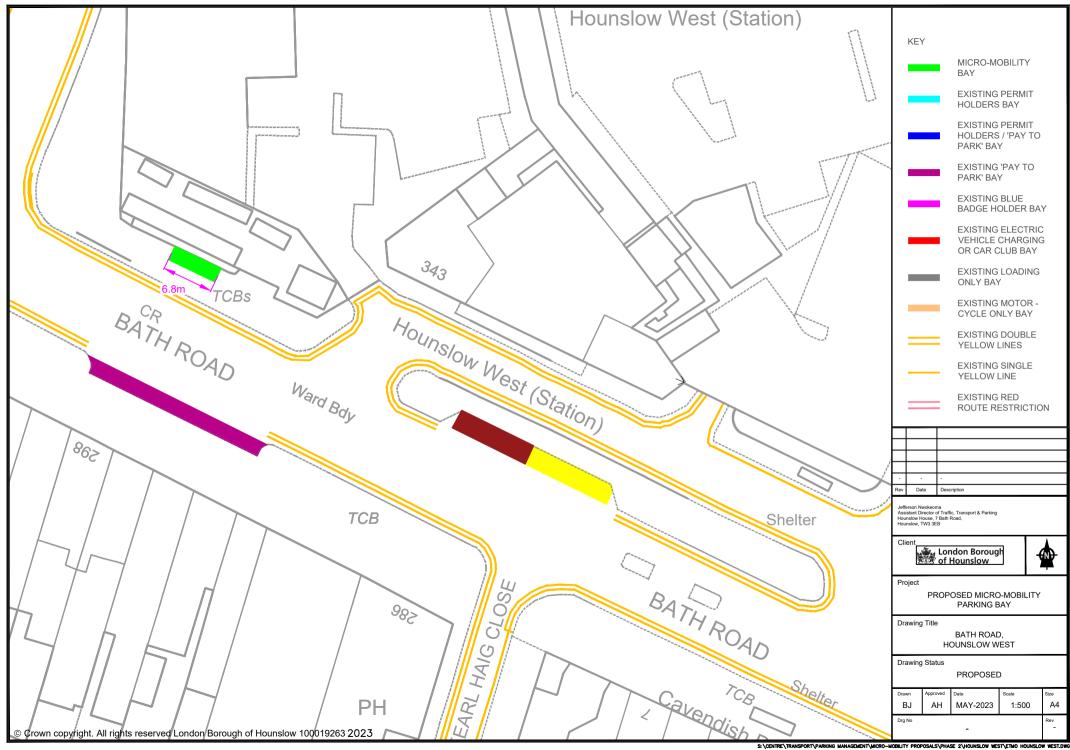
Street Name	Location Description	Length of Bay
Basildene Road	Opposite Basildene House	7 metres (of unrestricted carriageway)
Bath Road	Outside 364 to 366 Bath Road (Best Foods shop) within inset footway	8.8 metres (of footway)
Bath Road	On the footway, west of the entrance of Hounslow West underground station	6.8 metres (of footway)
Cambridge Road	Adjacent to 134 Martindale Road	7 metres (of unrestricted carriageway)
Cranbrook Road	Cranbrook Road adjacent to 335 Staines Road	7 metres (of unrestricted carriageway)
Dene Avenue	Dene Avenue at the junction with Sutton Lane adjacent to Park Lodge House	7.2 metres (of unrestricted carriageway)
Francis Road	Opposite No 61 Francis Road	6 metres (of unrestricted carriageway)
Hussar's Close	Adjacent to No 26 Heathdale Avenue	5.6 metres (of unrestricted carriageway)
Laurel Gardens	Adjacent to No 3 Barrack Road	7 metres (of unrestricted carriageway)
Martindale Road	Outside 85 Martindale Road within Resident parking bay	7 metres (of resident permit bay)
Rosemary Avenue	Adjacent to No 15 Rosemary Avenue within Resident permit parking bay	6 metres (of resident permit bay)
Staines Road	On the footway adjacent to the boundary of 577 to 579 Staines Road extending towards outside Eaton House	9.6 metres (of footway)
Staines Road	Outside 23/59 Trinity Square, Staines Road	9.6 metres (of footway)

Strafford Road Opposite 2 to 2b Strafford Road / metres (of resident permit bay)		Strafford Road	Opposite 2 to 2b Strafford Road	7 metres (of resident permit bay)
--	--	----------------	---------------------------------	-----------------------------------

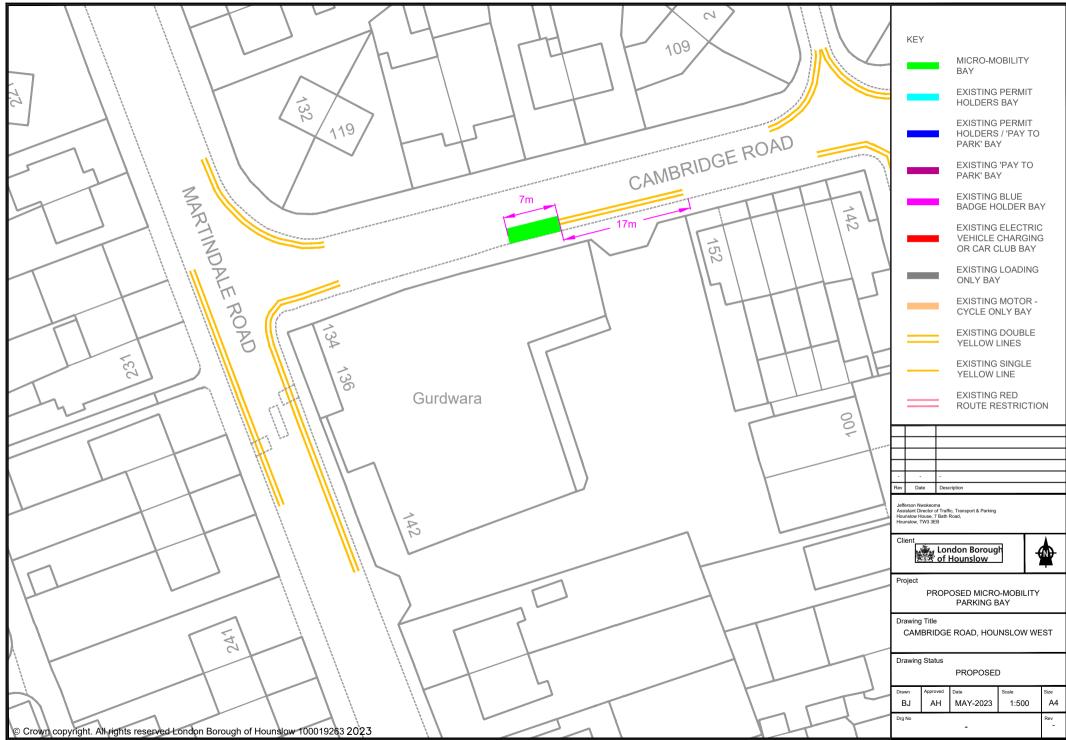


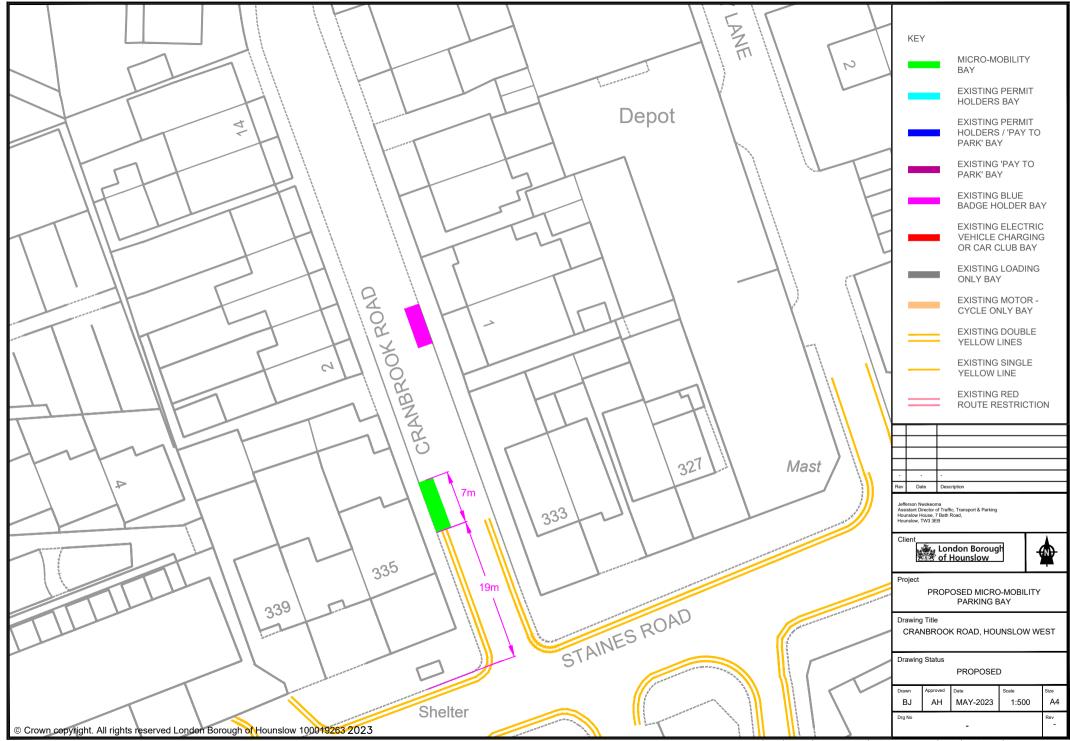


S: \CENTRE\TRANSPORT\PARKING MANAGEMENT\MICRO-MOBILITY PROPOSALS\PHASE 2\HOUNSLOW WEST\ETMO HOUNSLOW WEST.DWG

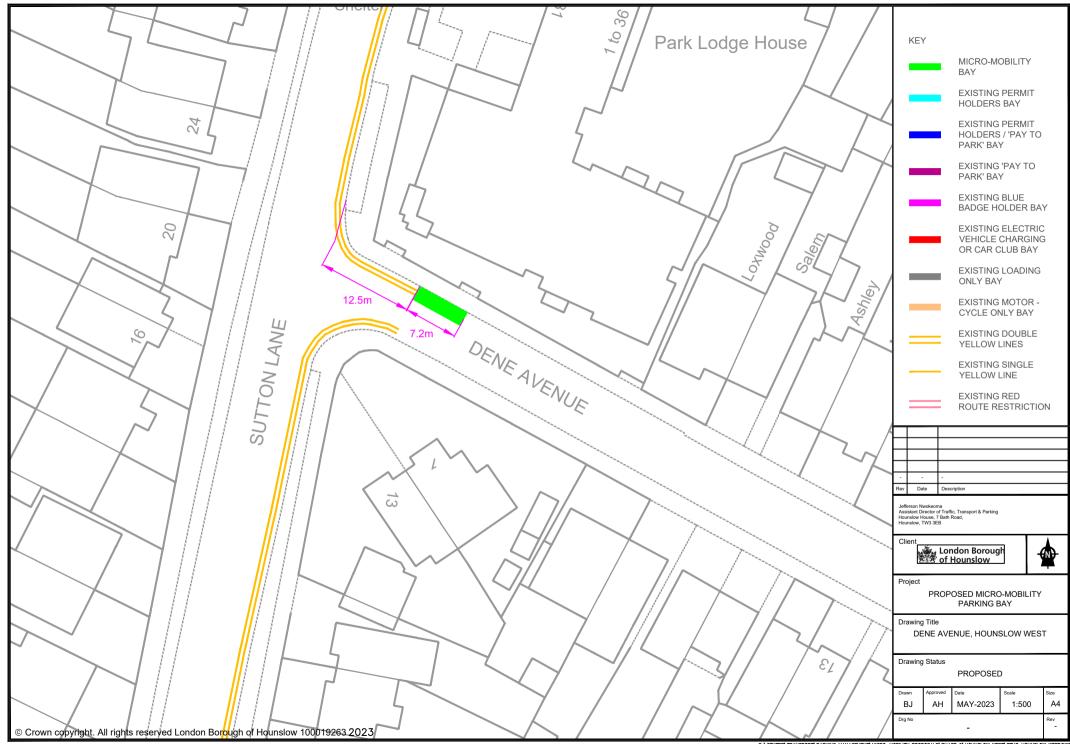


S: \CENTRE\TRANSPORT\PARKING MANAGEMENT\MICRO-MOBILITY PROPOSALS\PHASE 2\HOUNSLOW WEST\ETMO HOUNSLOW WEST.DWG

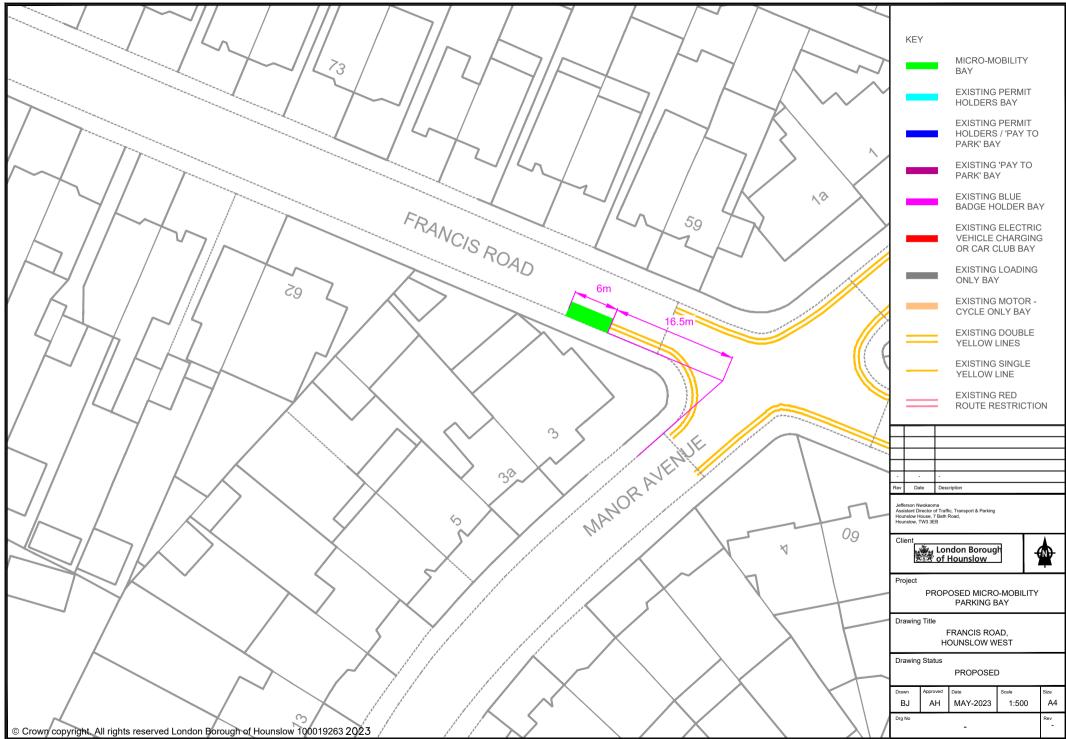




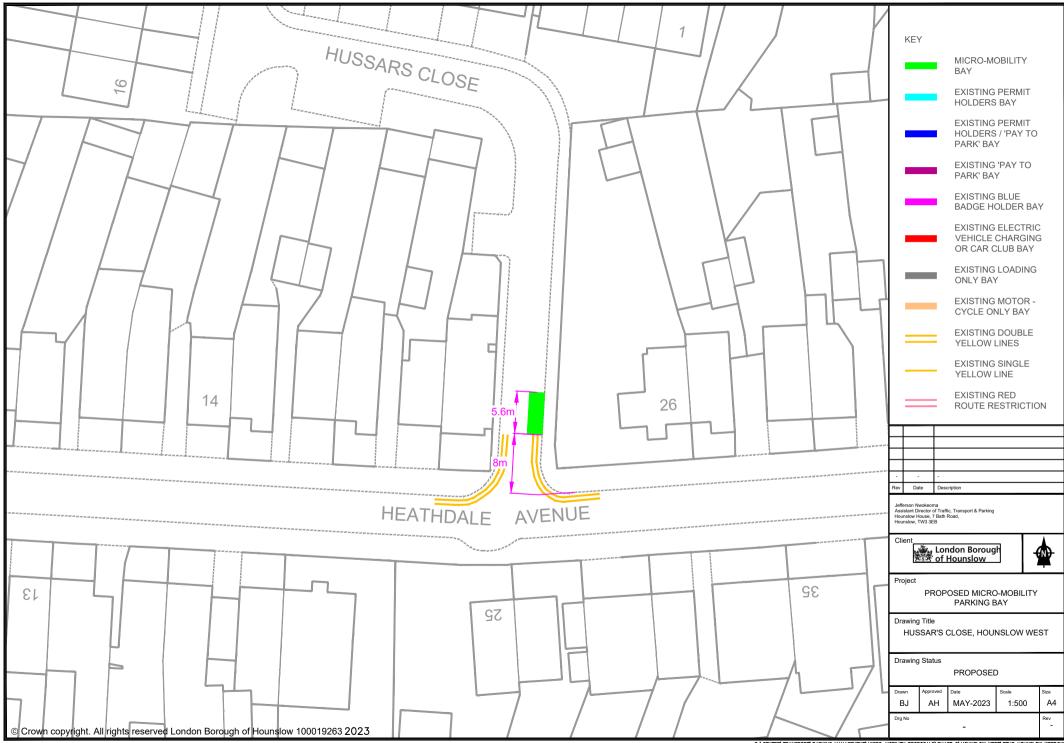
S: \CENTRE\TRANSPORT\PARKING MANAGEMENT\MICRO-MOBILITY PROPOSALS\PHASE 2\HOUNSLOW WEST\ETMO HOUNSLOW WEST.DWG

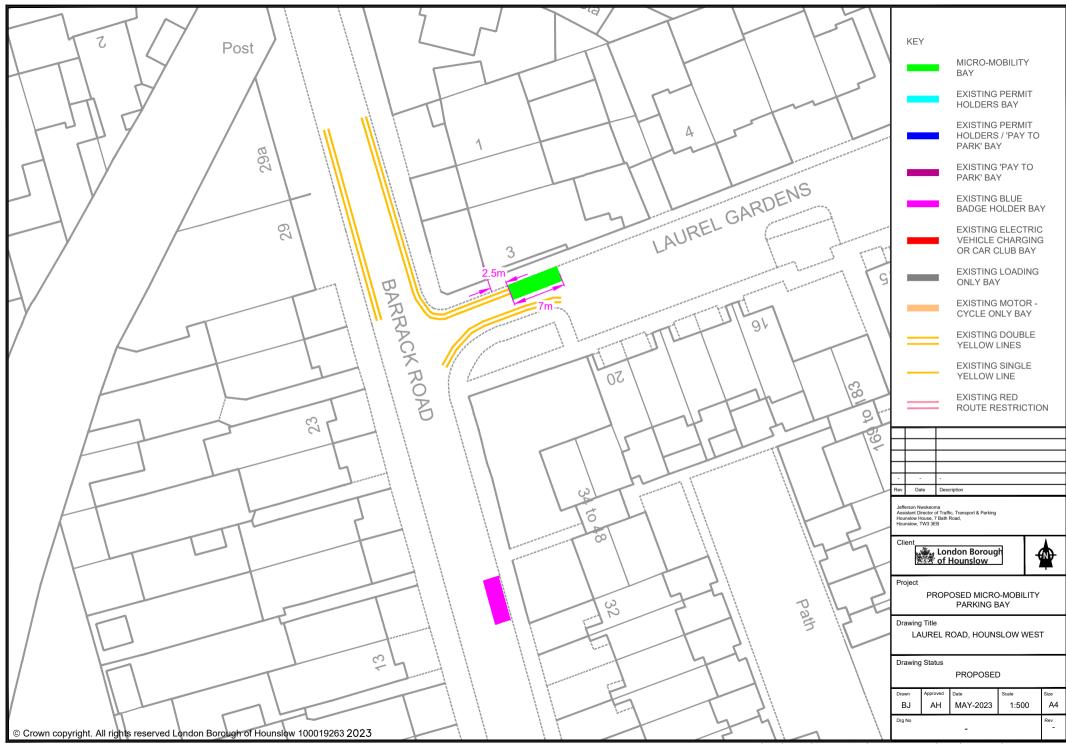


S: \CENTRE\TRANSPORT\PARKING MANAGEMENT\MICRO-MOBILITY PROPOSALS\PHASE 2\HOUNSLOW WEST\ETMO HOUNSLOW WEST.DWG



S: \CENTRE\TRANSPORT\PARKING MANAGEMENT\MICRO-MOBILITY PROPOSALS\PHASE 2\HOUNSLOW WEST\ETMO HOUNSLOW WEST.DWG





S: \CENTRE\TRANSPORT\PARKING MANAGEMENT\MICRO-MOBILITY PROPOSALS\PHASE 2\HOUNSLOW WEST\ETMO HOUNSLOW WEST.DWG

